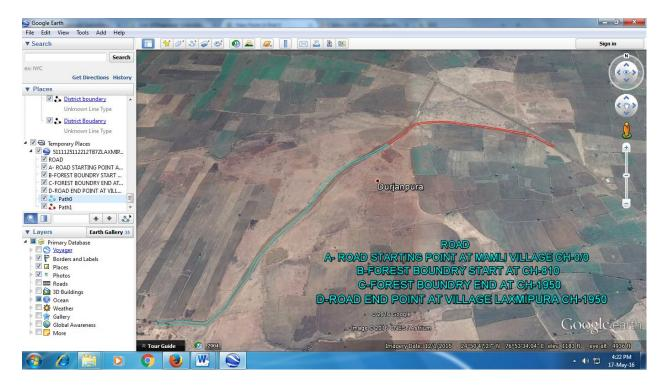
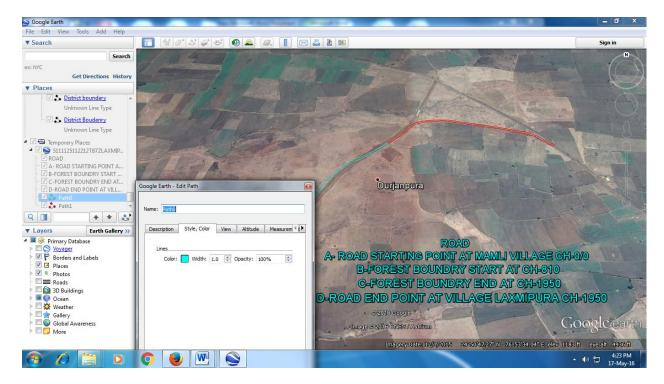
## OFFICE OF THE PRINCIPLE CHIEF CONSERVATOR OF FOREST, HOFF, RAJASTHAN, JAIPUR

CCF resubmitted the proposal after amendment corrections. User Agency submits digital maps of the proposal FP/RJ/Road/7127/2014 as per required by MOEF & CC for their letter no.8B/Raj/06/24/2015/FC/04 dated 1.04.2015. Land suitability certificate, CA scheme, Deatails of NPV, FRA certificate are enclosed and after examination of digital maps some query in the submitted digital maps.

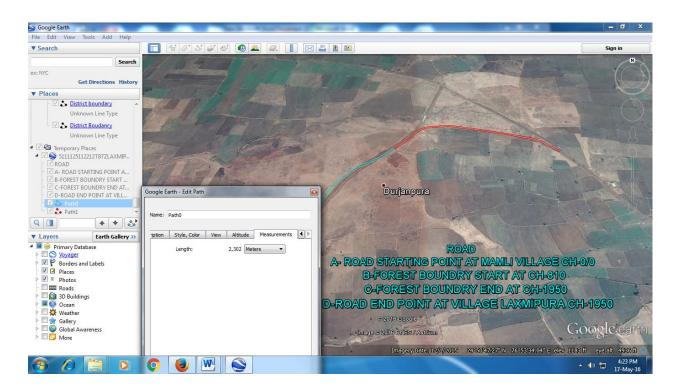
- 1. Digital Maps are in polyline shape while MOEF &CC required digital maps in polygon shape for DSS analysis.
- 2. Sheet No 1 expressed that provided digital maps are prepared in path. Total path are 2.
- 3. Sheet no 2 expressed that provided digital maps are in line shape.
- 4. Sheet No 3 expressed that provided digital maps have a length of 2302 meter in forest while the length of road in forest is only 1140 meter.
  - Hence, Digital maps are not satisfactory, the proposal is to be forwarded to CCF for modify/revised digital maps.



Sheet 1



Sheet 2



Sheet 3