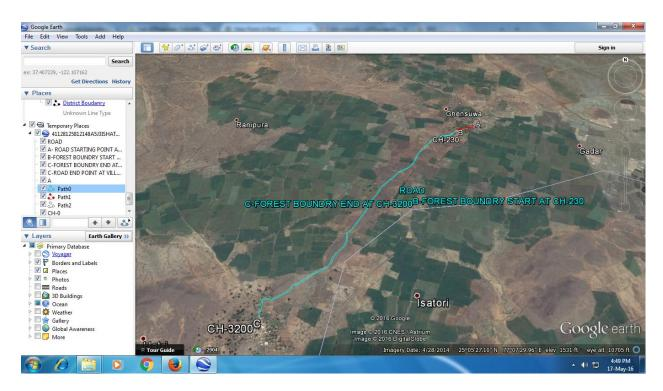
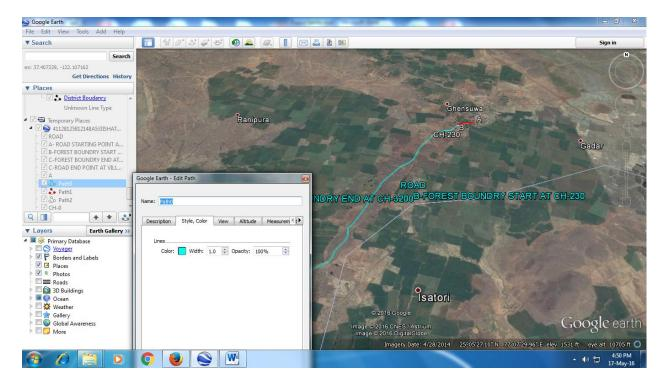
## OFFICE OF THE PRINCIPLE CHIEF CONSERVATOR OF FOREST, HOFF, RAJASTHAN, JAIPUR

CCF resubmitted the proposal after amendment corrections. User Agency submits digital maps of the proposal FP/RJ/Road/8746/2014 as per required by MOEF & CC for their letter no.8B/Raj/06/11/2015/FC/1467 dated 11.03.2016. After examination of digital maps some query in the submitted digital maps.

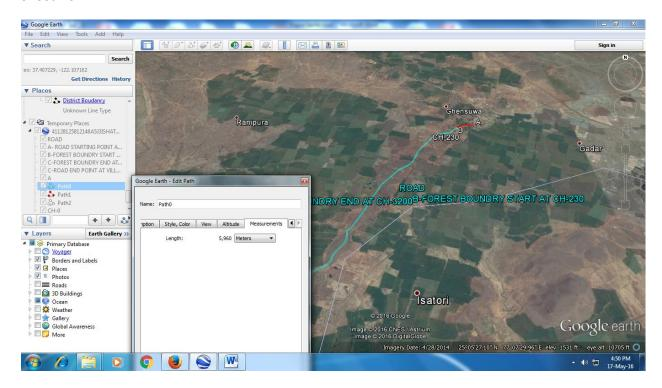
- 1. Digital Maps are in polyline shape while MOEF &CC required digital maps in polygon shape for DSS analysis.
- 2. Sheet No 1 expressed that provided digital maps are prepared in path. Total path are 3. One path are false.
- 3. Sheet no 2 expressed that provided digital maps are in line shape.
- 4. Sheet No 3 expressed that provided digital maps have a length of 5960 meter in forest while the length of road in forest is only 2970 meter.
  - Hence, Digital maps are not satisfactory, the proposal is to be forwarded to CCF for modify/revised digital maps.



Sheet No 1



## Sheet No 2



Sheet no 3