ಕರ್ನಾಟಕ ಸರ್ಕಾರ

GOVERNMENT OF KARNATAKA

ಪ್ರಧಾನ ಮುಖ್ಯ ಅರಣ್ಯ ಸಂರಕ್ಷಣಾಧಿಕಾರಿ (ಅರಣ್ಯ ಪಡೆ ಮುಖ್ಯಸ್ಥರು) ರವರ ಕಚೇರಿ Office of

Principal Chief Conservator of Forests (Head of Forest Force)



ಅರಣ್ಯ ಭವನ, 18 ನೇ ಅಡ್ಡ ರಸ್ತೆ, ಮಲ್ಲೇಶ್ವರಂ, ಬೆಂಗಳೂರು-560003 Aranya Bhavan, 18th Cross, Malleshwaram, Bengaluru- 03 Telephone: 080 2334 6472 Email: apccffc@gmail.com

E-office File No. KFD/HOFF/A5-4(GFL)/16/2018-FC Encl: 25 pages

E-63391 Date -10-2024

To,

The Additional Chief Secretary to Government Forest, Ecology and Environment Department M.S. Building, Bengaluru – 560 001

Sir,

Sub: Diversion of 89.92 hectare of forest land in Tavaraghatta village Sy. No. 16 both in Kasaba Hobli, Bhadravathi Taluk, Shivamogga District and Byrapura Village Sy. No. 37, Kasaba Hobli, Narsimharajapura (NR) Taluk, Chikkamagaluru District for establishment and development of Kuvempu University Campus for academic activities in favour of Registrar, Kuvempu University, Jnana Shyadri, Shankaraghatta, Shivamogga District.

Proposal No. FP/KA/SCH/35132/2018

- **Ref: 1.** This office letter of even number dated 27-07-2021 [proposal for Stage-I] and 31-08-2023 [communication of GOI EDS Query]
 - **2.** Government of Karnataka letter No. FEE 51 FLL 2021 (e) dated 27-10-2021 [proposal for Stage-I] and 17-08-2023 [communication of GOI EDS query]
 - **3.** Government of India, Ministry of Environment, Forests and Climate Change, FC Division, New Delhi letter F.No. 8-27/2021-FC dated 16-08-2023 *[GOI EDS query]*
 - **4.** The Registrar, Kuvempu University, Shimoga letter No. Ku: Reg: Estate:778:2024-25 dated 12-06-2024 [reply to GOI EDS Query]
 - **5.** Deputy Conservator of Forests & Field Director, Bhadra Tiger Reserve letter No. A5/Land/CR-09/2008-09 dated 03-08-2024 [reply to GOI EDS Query]
 - **6.** Chief Conservator of Forests, Chikkamagaluru Circle letter No. 10/LND/KU/CR-02/2014-15 dated 21-08-2024 [reply to GOI EDS Query]

With reference to the above proposal seeking Stage-I approval submitted by this office vide Ref (1) letter dated 27-07-2021 and by the Government of Karnataka vide Ref (2) letter dated 27-10-2021, the Government of India vide Ref (3) has raised an EDS Query seeking certain additional information. The same has been communicated by the Government of Karnataka vide Ref (2) letter dated 17-08-2023 to this office. Accordingly,

1/686459/2024

this office vide Ref (1) letter dated 31-08-2023 has forwarded the same to the User Agency and field officers.

In response, the User Agency vide Ref (4) has submitted the information sought by the Government of India, that has been forwarded to this office through FC web portal by the field officers vide Ref (5) & (6). **The report of User Agency, DCF & CCF are enclosed to this letter.**

It is requested to forward the above information / Documents to the Government of India in response to the EDS query dated 16-08-2023 for further needful.

Yours Faithfully

Signed by Brijesh Kumar Date: 08-10-2024 13:09:12

Reason: Approved

Principal Chief Conservator of Forests (Forest Conservation) & Nodal Officer (FCA)

Copy to the:

- **1.** Chief Conservator of Forests, Chikkamagaluru Circle, Chikkamagaluru for information.
- **2.** Deputy Conservator of Forests & Field Director, Bhadra Tiger Reserve for information.
- **3.** The Registrar, Kuvempu University, Jnana Sahyadri, Shankaraghatta, Shimoga District-577 451 for information.

26592

Office of the Chief Conservator of Forests, Chikkamagaluru Circle, Chikkamagaluru

Tel No: 08262-229161 (O)



Devaraju Arasu Bavana, AIT College Road, Jyothinagara, Chikkamagaluru – 577 102 email: ccfckm@qmail.com

Dated: 21-08-2024

No. 10/LND/KU/CR-02/2014-15

To,

The Principal Chief Conservator of Forests (FC) and Nodal Officer (FCA),
Aranya Bhavan, Malleshwaram,
Bengaluru - 560 003.

Sir,

Sub: Diversion of 89.92 hectare of forest land in Singanamane Minor Forest of Bhadra Tiger Reserve for establishment and development of Kuvempu University Campus for academic activities in favor of Registrar, Kuvempu University, JnanaSahyadri, Shankaraghatta, Shimoga District. Online proposal No. FP/KA/SCH/35132/2018,

Ref: 1. The Registrar, Kuvempu University letter No. 1090/2019-20, dated: 28-05-2019.

2. Letter No.A5/Land/CR-09/2008-09/954, dated:03-08-2024 of the Field Director, Bhadra Tiger Reserve, Chikkamagaluru

With reference to the above subject, the Field Director, Bhadra Tiger Reserve, Chikkamagaluru submitted the justification received by the Registrar, Kuvempu University, Jnana Sahyadri, Shankaraghatta, Shimoga District under Forest (Conservation) Act, 1980 vide online application No.FP/KA/SCH/35132/2018, dt: 19-09-2018 for diversion of forest land to a total extent of 89.92 hectares in Bhadra Tiger Reserve is forward herewith along with the copy of the Field Director, Bhadra Tiger Reserve, Chikkamagaluru for your further needful action. (Copy attached)

SI. No.	Objections	Justification
i.	The State Govt. is requested to submit the compliance report wrt the recommendation of FAC held on 26.04.2018 which was communicated to the State Govt. vide this Ministry's letter dt 20.07.2018.	The Kuvempu University (User Agency) is bound to fulfill the conditions imposed as per FAC recommendation dated: 26-04-2018. 1. The conditions of IBWL meeting dated:12-07-2002 have been fulfilled by the University, information regarding this has already been given on date: 25-05-2019. (Copy attached.)
	Edit and area coat monetons	2. The University is bound to pay the NPV amount at normal rate.
	0 2 SEP 2024	 University is bound to pay CA amount also at prevailing rate. (Demand letter from Forest Department is awaited in this regard)

FC

ii.	The State Govt. is also requested to apprise the compliance of conditions on which IBWL clearance was granted on 12.07.2018.	The Kuvempu University (User Agency) has already fulfilled all the conditions as per the resolution of the IBWL meeting. Hold On Dated:12-07-2002. (copy is attached)
iii.	State Govt. is requested to update the status of the land i.e 383.824 ha (after survey 359.074 ha) which was transferred to the State Forest Dept by Chickamagalur District Collector. The relevant documents wrt the status of the said land shall be forwarded to this Ministry.	On behalf of the State Government, the Collectorate, Chikmagalur District — the land sanctioned by him (about — 384 hectares) has been transferred to the Forest Department. In this regard, the necessary documentation (RTC, Mutation) has been changed to the name of the Forest Department. (Copies attached with proposal.)
iv.	As per the site inspection report the DFL land identified for CA purpose i.e.191 ha is having rocky several small patches of rocky outcrops and the soil layer in this area is having medium to shallow depth wherein the plantation is not possible. In this regard, the State Govt. is requested to add an additional area of 10 to 15 ha to the already identified area in Block-1 (i.e. 126 ha) and an additional area of 5 to 10 ha in Block-II (i.e. 65 ha) as per the recommendation of RO, Bangalore.	Changes suggested by Regional Officer, Bengaluru have been incorporated.
V.	The State Govt. Is requested to revise the CA Scheme submitted as per the recommendation of RO Bangalore giving special consideration for raising tall seedlings in the nursery to the aspects of soil moisture conservation, prevention of forest fire incidence and reducing grazing pressure.	Changes suggested by Regional Officer, Bengaluru have been incorporated.
vi.	State Govt. is requested to forward the KML files of the degraded forest land identified for the purpose of CA land.	KML files has been uploaded in PARIVESH portal.
vii.	The Part-V uploaded in the PARIVESH portal is of some other proposal. In this regard, the State Govt. is requested to upload the correct part-V in the PARIVESH portal.	Correct information (Part-V) uploaded.
viii.	Many documents like lease execution, survey details of alternative lands, MoU/agreement executed between the	Translated documents from Kannada to English uploaded. (Copies enclosed)

	present owner and the User Agency, copy of non encumbrance certificate for the forest land etc. are been uploaded in vernacular language. In the regard the State Govt. is requested to upload the translated copy of the documents for further perusal in the Ministry.	
ix.	The FRA certificate submitted by the State Govt. is not as per prescribed format mentioned comprehensive guideline issued by this Ministry in 2019. In this regard the State Govt. is requested to submit the FRA certificate as per form-II which is for projects other than linear projects and plantation along with the other supporting document like DLC, SDLC and Gram Sabha resolution	The FRA certificate (FORM-II) is submitted as per the prescribed format issued by Ministry.

Yours Faithfully,

Chief Conservator of Forests, Chikkamgaluru Circle, Chikkamagaluru.



Field Director, Bhadra Tiger Reserve. Chikkamagaluru

Ph:0\262-234904/9448276555



Near Canara Bank, K.M. Road, Gavanahalli, Rampura Post - 577133.

E-mail: dcfbhadra@gmail.com dcfbhadra@vahoo.com

03 08 2024

No: A5/Land/CR-09/2008-09

To,

Chief Conservator of Forests, Chikkamagaluru Circle, Chikkamagaluru.

Sir,

9 AUG 200

Sub: Diversion of 89.92 hectare of forest land in Singanamane Minor

way work and forest of Bhadra Tiger Reserve for establishment and development of Kuvempu University Campus for academic activities in favor of Registrar, Kuvempu University, JnanaSahyadri, Shankaraghatta, Shimoga District. Online proposal No. FP/KA/SCH/35132/2018, date:19-09-2018.

Registrar, Kuvempu University, Jnana Sahyadri, Shankaraghatta,

Shivamogga Letter No:Ku:Reg:Estate:778:2024-25, Date:12-06-2024.

With reference to the above mentioned subject, regarding the diversion of 89.92 hectare of forest land to Kuvempu University, A Detailed point wise clarification was submitted by the Registrar, Kuvempu University, Shankarghatta, The Clarifications are as follows.


Objections		Justification
i. The State Govt. is requisible submit the compliance return the recommendation of F. on 26.04.2018 which communicated to the Stavide this Ministry's leading 20.07.2018.	port wrt to AC held re 1. te Govt. etter dt 2.	the Kuvempu University (User Agency) is bound fulfill the conditions imposed as per FAC commendation dated: 26-04-2018. The conditions of IBWL meeting dated: 12-07-2002 have been fulfilled by the University, information regarding this has already been given on date: 25-05-2019. (Copy attached.) The University is bound to pay the NPV amount at normal rate. University is bound to pay CA amount also at prevailing rate. (Demand letter from Forest Department is awaited in this regard)

		Annual Control of the
ii	The State Govt. is also requested to apprise the compliance of conditions on which IBWL clearance was granted on 12.07.2018.	The Kuvempu University (User Agency) has already fulfilled all the conditions as per the resolution of the IBWL meeting. Hold On Dated:12-07-2002. (copy is attached.)
iii	State Govt. is requested to update the status of the land i.e 383.824 ha (after survey 359.074 na) which was transferred to the State Forest Dept by Chickamagalur District Collector. The relevant documents wrt the status of the said land shall be forwarded to this Ministry.	On behalf of the State Government, the Collectorate, Chikmagalur District – the land sanctioned by him (about – 384 hectares) has been transferred to the Forest Department. In this regard, the necessary documentation (RTC, Mutation) has been changed to the name of the Forest Department. (Copies attached with proposal.)
iv	As per the site inspection report the DFL land identified for CA purpose i.e.191 ha is having rocky several small patches of rocky outcrops and the soil layer in this area is having medium to shallow depth wherein the plantation is not possible. In this regard, the State Govt. is requested to add an additional area of 10 to 15 ha to the already identified area in Block-1 (i.e. 126 ha) and an additional area of 5 to 10 ha in Block-II (i.e. 65 ha) as per the recommendation of RO, Bangalore.	Changes suggested by Regional Officer, Bengaluru have been incorporated.
v	The State Govt. Is requested to revise the CA Scheme submitted as per the recommendation of RO Bangalore giving special consideration for raising tall seedlings in the nursery to the aspects of soil moisture conservation, prevention of forest fire incidence and reducing grazing pressure.	Changes suggested by Regional Officer, Bengaluru have been incorporated.

香港		· · · · · · · · · · · · · · · · · · ·	E TO	
	Vi	State Govt. is requested to forward the KML files of the degraded forest land identified for the purpose of CA land.	東京 勝起	KML files has been uploaded in PARIVESH portal.
	vii	The Part-V uploaded in the PARIVESH portal is of some other proposal. In this regard, the State Govt. is requested to upload the correct part-V in the PARIVESH portal.		Correct information (Part-V) uploaded.
	viii	Many documents like lease execution, survey details of alternative lands, MoU/agreement executed between the present owner and the User Agency, copy of non encumbrance certificate for the forest land etc. are been uploaded in vernacular language. In the regard the State Govt. is requested to upload the translated copy of the documents for further perusal in the Ministry.		Franslated documents from Kannada to English uploaded. (Copies enclosed) 1.
	ix	The FRA certificate submitted by the State Govt. is not as per prescribed format mentioned comprehensive guideline issued by this Ministry in 2019. In this regard the State Govt. is requested to submit the FRA certificate as per form-II which is for projects other than linear projects and plantation along with the other supporting document like DLC, SDLC and Gram Sabha resolution	T	he FRA certificate (FORM-II) is submitted as per the prescribed format issued by Ministry.

Hence, the detailed clarification and the Supportive documents has been enclosed with this letter and also the proposal has been submitted via Parivesh portal for your kind perusal & needful action.

Field Director, Bhadra Tiger Reserve, Chikkamagaluru.



Office of the
Deputy Conservator of Forests,
Chikmagalur Division, Chikmagalur.
D Devaraju Arasu Bhavana,
AIT Slage Road, Jyothi Nagara Post,
Chikmagaluru-577102.



Telephone No: 08262238800
e-mail: dcfchikkamagaluru@gmail com
dcf_ckm@yahoo.co.in

CERTIFICATE

No. B5/CR- 18/CP/2021-22

Dated:02.08.2024

To whomsoever it may concern, this is to certify that the following degraded Forest land which was previously identified on the directions of Conservator of Forest, Chikkmagaluru Circle, Chikkmagaluru vide letter No. A10/LND/KUVEMPU/U/CR-02/2014-15 dated: 19.07.2022 for raising the Compensatory Afforestation in lieu of forest land to be leased for the purpose of extablishment of Kuvempu University at Shankaraghatta, Shimogga District.

Further, The Field Director, Bhadra Tiger Reserve, Chikkmagaluru vide letter No.A5/LAND/ CR-09/2008-09 dated: 02.08.2024 directed to propose on the basis of observation and suggestions of the FC Nodal committe site inspection report. The planting Area in degraded forest land is having rocky outcrops on which planting cannot be carried out effectively thus to overcome this they suggest to add an additional area to the previous blocks which is already identified. As per their suggestion the additional area are added to previously given blocks as follows

Taluk	Village	Sy No	Block Nos.	Priviouslay Given Extent (In Ha.)	Additional Area Added to previouslay Given Extent (In Ha.)
or i	Sindigere	35,36	Block -I	126.00	18.00
Chikmagaluru	Bhuchenahalli Kaval	2,3			
	Sirabadigi	42,43	Block -II	65.00	12.00
	Total			191.00	30.00
	Grand Total				.00 Ha

The above said degraded forest area falls in and arround Sindigere Reserve Forest and can be made part of the Sirabadigi Block (Section 4 declared area).

Deputy Conservator of Forests, Chikkamgaluru Division, Chikkamagaluru.


To.

The Field Director, Bhadra Tiger Reserve, Chikkamagalur.

103

Saleinea One Plus

Contrary of the Contrary







Near Canara Bank, K.M. Road, Gavanahalli, Rampura Post - 577133.

E-mail: <u>dcfbhadra@gmail.com</u> dcfbhadra@vahoo.com

No: A5/Land/CR-09/2008-09

Date:

To,

Chief Conservator of Forests, Chikkamagaluru Circle, Chikkamagaluru.

Sir,

Sub: Diversion of 89.92 hectare of forest land in Singanamane Minor Forest of Bhadra Tiger Reserve for establishment and development of Kuvempu University Campus for academic activities in favor of Registrar, Kuvempu University, JnanaSahyadri, Shankaraghatta, Shimoga District. Online proposal No. FP/KA/SCH/35132/2018, date:19-09-2018.

Ref: Registrar, Kuvempu University, Jnana Sahyadri, Shankaraghatta, Shivamogga Letter No:Ku:Reg:Estate:778:2024-25, Date:12-06-2024.

With reference to the above mentioned subject, regarding the diversion of 89.92 hectare of forest land to Kuvempu University, A Detailed point wise clarification was submitted by the Registrar, Kuvempu University, Shankarghatta, The Clarifications are as follows.

Objections	Justification
i. The State Govt. is requested to submit the compliance report wrt the recommendation of FAC held on 26.04.2018 which was communicated to the State Govt. vide this Ministry's letter dt 20.07.2018.	The Kuvempu University (User Agency) is bound to fulfill the conditions imposed as per FAC recommendation dated: 26-04-2018. 1. The conditions of IBWL meeting dated: 12-07-2002 have been fulfilled by the University, information regarding this has already been given on date: 25-05-2019. (Copy attached.) 2. The University is bound to pay the NPV amount at normal rate. 3. University is bound to pay CA amount also at prevailing rate. (Demand letter from Forest Department is awaited in this regard)

ii	The State Govt. is also requested to apprise the compliance of conditions on which IBWL clearance was granted on 12.07.2018.	The Kuvempu University (User Agency) has already fulfilled all the conditions as per the resolution of the IBWL meeting. Hold On Dated:12-07-2002. (copy is attached.)
iii	State Govt. is requested to update the status of the land i.e 383.824 ha (after survey 359.074 na) which was transferred to the State Forest Dept by Chickamagalur District Collector. The relevant documents wrt the status of the said land shall be forwarded to this Ministry.	On behalf of the State Government, the Collectorate, Chikmagalur District – the land sanctioned by him (about – 384 hectares) has been transferred to the Forest Department. In this regard, the necessary documentation (RTC, Mutation) has been changed to the name of the Forest Department. (Copies attached with proposal.)
iv	As per the site inspection report the DFL land identified for CA purpose i.e.191 ha is having rocky several small patches of rocky outcrops and the soil layer in this area is having medium to shallow depth wherein the plantation is not possible. In this regard, the State Govt. is requested to add an additional area of 10 to 15 ha to the already identified area in Block-1 (i.e. 126 ha) and an additional area of 5 to 10 ha in Block-II (i.e. 65 ha) as per the recommendation of RO, Bangalore.	Changes suggested by Regional Officer, Bengaluru have been incorporated.
V	The State Govt. Is requested to revise the CA Scheme submitted as per the recommendation of RO Bangalore giving special consideration for raising tall seedlings in the nursery to the aspects of soil moisture conservation, prevention of forest fire incidence and reducing grazing pressure.	Changes suggested by Regional Officer, Bengaluru have been incorporated.

. 1	Clate Coast is assessed to formered	
vi	State Govt. is requested to forward the KML files of the degraded	vo v ci i i i i i i i ninweni i i
	forest land identified for the	KML files has been uploaded in PARIVESH portal.
	purpose of CA land.	
vii	The Part-V uploaded in the	
	PARIVESH portal is of some other	Correct information (Part-V) uploaded.
= -	proposal. In this regard, the State	Correct mormation (rure 1) apression
	Govt. is requested to upload the	
	correct part-V in the PARIVESH	
viii	portal. Many documents like lease	
VIII	execution, survey details of	
	alternative lands, MoU/agreement	
	executed between the present	
	owner and the User Agency, copy	
	of non encumbrance certificate for	Translated documents from Kannada to English
	the forest land etc. are been	uploaded. (Copies enclosed)
	uploaded in vernacular language.	1.
	In the regard the State Govt. is	
	requested to upload the translated	
	copy of the documents for further	
	perusal in the Ministry.	
ix	The FRA certificate submitted by	
	the State Govt. is not as per	
	prescribed format mentioned	
.3	comprehensive guideline issued	
	by this Ministry in 2019. In this regard the State Govt. is requested	The FRA certificate (FORM-II) is submitted as per the
4	to submit the FRA certificate as per	prescribed format issued by Ministry.
	form-II which is for projects other	
	than linear projects and plantation	
	along with the other supporting	
	document like DLC, SDLC and	
	Gram Sabha resolution	

Hence, the detailed clarification and the Supportive documents has been enclosed with this letter and also the proposal has been submitted via Parivesh portal for your kind perusal & needful action.

Field Director, Bhadra Tiger Reserve, Chikkamagaluru. Office of the
Deputy Conservator of Forests,
Chikmagalur Division, Chikmagalur.
D. Devaraju Arasu Bhavana,
AIT Collage Road, Jyothi Nagara Post,
Chikmagaluru-577102.



Telephone No: 08262238800
e-mail: dcfchikkamagaluru@gmail.com
dcf_ckm@yahoo.co.in

CERTIFICATE

No. B5/CR-18/CP/2021-22

Dated:02.08.2024

To whomsoever it may concern, this is to certify that the following degraded Forest land which was previously identified on the directions of Conservator of Forest, Chikkmagaluru Circle, Chikkmagaluru vide letter No. A10/LND/KUVEMPU/U/CR-02/2014-15 dated: 19.07.2022 for raising the Compensatory Afforestation in lieu of forest land to be leased for the purpose of extablishment of Kuvempu University at Shankaraghatta, Shimogga District.

Further, The Field Director, Bhadra Tiger Reserve, Chikkmagaluru vide letter No.A5/LAND/ CR-09/2008-09 dated: 02.08.2024 directed to propose on the basis of observation and suggestions of the FC Nodal committe site inspection report. The planting Area in degraded forest land is having rocky outcrops on which planting cannot be carried out effectively thus to overcome this they suggest to add an additional area to the previous blocks which is already identified. As per their suggestion the additional area are added to previously given blocks as follows.

Taluk	Village	Sy No	Block Nos.	Priviouslay Given Extent (In Ha.)	Additional Area Added to previouslay Given Extent (In Ha.)
	Sindigere	35,36	Block -I	126.00	18.00
Chikmagaluru	Bhuchenahalli Kaval	2, 3			
	Sirabadigi	42,43	Block -II	65.00	12.00
	Total			191.00	30.00
	Grand Total				.00 Ha

The above said degraded forest area falls in and arround Sindigere Reserve Forest and can be made part of the Sirabadigi Block (Section 4 declared area).

Deputy Conservator of Forests, Chikkamgaluru Division, Chikkamagaluru.

To.

The Field Director, Bhadra Tiger Reserve, Chikkamagalur.

05/08/24

Shot on OnePlus

Powered by Triple Camera

Jnanasahyadri, Shankaraghatta-577451, Shimoga Dist. Karnataka. Website: <u>www.kuvempu.ac.in</u>, E-mail: <u>kureg14@gmail.com</u> Ph.: 08282-256221

Accredited by NAAC with 'A' Grade, Ranked 73rd place in NIRF-2019 and securd 45th place in SCIMAGO Institutional Rankings

No.Ku:Reg:Estate:

778

:2024-25

Date:12-06-2024.

To,
The Conservator of Forests
& Field Director
Bhadra Tiger Project,
Chikkamagaluru Circle
Chikkamagaluru.

Respected Sir,

Sub: Diverting the of 89.92 Hectares of Forest land for Academic activities in favour of Registrar, Kuvempu University, Shankaraghatta, Shivamogga(D) – reg.

Ref: 1) Your letter number: KFD/HOFF/A5-4(GFL)/16/2018-FC Date:02-12-2023

2) The Chief Secretary, Department of Forest Life and Environment, Bangalore – letter no.FLL 51 FLL 2021(E) Date:17-08-2023.

3) MoEF & CC, New Delhi, letter Dated: 16-08-2023.

With reference to the above, the contents in the letter cited above under reference have been examined. A detailed point wise information/clarification/exaplaination with supporting documents has been enclosed to this letter for your kind consideration and further needful at your end.

Thank you,

Your's Faithfuly

KEINEMPL UNIVERSITY.

imana Sanyadri,

Shankaraghatta-577 463

Shivamorga District

Kornotaka States

KUVEMPU UNIVERSITY

	Objections	Justification
î.	The State Govt. is requested to submit the compliance report wrt the recommendation of FAC held on 26.04.2018 which was communicated to the State Govt. vide this Ministry's letter dt 20.07.2018.	fulfill the conditions imposed as per FAC recommendation dated: 26-04-2018.
ii	The State Govt. is also requested to apprise the compliance of conditions on which IBWL clearance was granted on 12.07.2018.	The Kuvempu University (User Agency) has already fulfilled all the conditions as per the resolution of the IBWL meeting. Hold On Dated:12-07-2002. (copy is attached.)
iii	State Govt. is requested to update the status of the land i.e 383.824 ha (after survey 359.074 na) which was transferred to the State Forest Dept by Chickamagalur District Collector. The relevant documents wrt the status of the said land shall be forwarded to this Ministry.	On behalf of the State Government, the Collectorate, Chikmagalur District – the land sanctioned by him (about – 384 hectares) has been transferred to the Forest Department. In this regard, the necessary documentation (RTC, Mutation) has been changed to the name of the Forest Department. (Copies attached with proposal.)
iv	As per the site inspection report the DFL land identified for CA purpose i.e.191 ha is having rocky several small patches of rocky outcrops and the soil layer in this area is having medium to shallow depth wherein the plantation is not possible. In this regard, the State Govt. is requested to add an additional area of 10 to 15 ha to the already identified area in Block-1 (i.e. 126 ha) and an additional area of 5 to 10 ha in Block-II (i.e. 65 ha) as per the recommendation of RO, Bangalore.	This information is related to Forest Department.
	The State Govt. Is requested to revise the CA Scheme submitted as per the recommendation of RO Bangalore giving special consideration for raising tall seedlings in the nursery to the aspects of soil moisture conservation, prevention of forest fire incidence and reducing grazing pressure.	This information is related to Forest Department.

vi	State Govt. is requested to forward the KML files of the degraded forest land identified for the purpose of CA land.	KML files has been uploaded in PARIVESH portal.	
vii		S o	
viii	Many documents like lease execution, survey details of alternative lands, MoU/agreement executed between the present owner and the User Agency, copy of non encumbrance certificate for the forest land etc. are been uploaded in vernacular language. In the regard the State Govt. is requested to upload the translated copy of the documents for further perusal in the Ministry.	Translated documents from Kannada to English uploaded. (Copies enclosed)	
ix	The FRA certificate submitted by the State Govt. is not as per prescribed format mentioned comprehensive guideline issued by this Ministry in 2019. In this regard the State Govt. is requested to submit the FRA certificate as per form-II which is for projects other than linear projects and plantation along with the other supporting document like DLC, SDLC and Gram Sabha resolution	The FRA certificate (FORM-II) is submitted as per the prescribed format issued by Ministry.	

Date:12-06-2024

Place: Shankaraghatta

Registrar,

Registrar,

KUVEMPU UNIVERSITY.

Jana Sahyadri,

Shankaraghatta-577 451.

Shivamogga District

Karnataka State.

Office: 08282-256221 Fax: 08282-256262

Web: www.kuvempu.ac.in E-mail: reg.admn@kuvempu.ac.in kureg14@gmail.com



Jnanasahyadri Campus, Shankaraghatta-577451. Shivamogga Dist. KARNATAKA STATE

Accredited by NAAC with 'A' Grade, Ranked 73rd place in NIRF-2019 and securd 45th place in SCIMAGO Institutional Rankings

No: Ku:Reg:E:1090:2019-20

Date:28-05-2019

To,

The Conservator of the Forest and Field Director, Bhadra Tiger Project, Chickamagalur.

Respected Sir,

Sub: Renewal of lease of 230 acres forest land granted to Kuvempu University.

Ref: 1. This office letter No.KU/Estate 32/212/2112/2004-05, dated 22-07-2005.
 2. Your office letter No. A5/Bhoomi/CR-9/2008-09/242, dated 09-05-2009.

DESTREATED THE

Adverting to the above, your kind attention is drawn to the letter under reference (1).

The University has already submitted the action taken report in compliance of the conditions laid down in the proceedings of IBWL meeting held on 12-07-2002 (Deputy Director General, Wild Life Division, Government of India, New Delhi, Letter dated 06-08-2008) vide this office letter under reference (1). However as sought in the letter under reference (2), the information as below is once again submitted for your kind perusal.

Sl.No.	Standing Committee of the Indian Board of Wild Life (IBWL) conditions	Action taken report	
01	The University should start M.SC Course in Wild Life Science		
02	The University should organize capsule course on the use of information technology for wild life management.	Kuvempu University has commenced Ph.D. Programme in Wild Life Management. Many candidates including officers of Forest and Wild Life Department are pursuing the Ph.D. Programme. So far 10 candidates have been awarded Ph.D. and 1 candidate has been awarded M.Phil. 2 Research Projects sponsored by U.G.C. have been successfully completed by the Department. Over 70 Research Articles have been published in the leading journals. The Department has also been providing consultancy to Government Departments. The Karnataka State Forest Department has also been extending its full co-operation to the Department.	

The University should refrain from 03 The University has taken a unique initiative of preparing organic using chemical fertilizers, pesticides manure using the garbage available in the campus. This organic in its lawns, horticulture gardens manure is used for lawns and gardens in the university campus. and agriculture fields; and Government 04 The State will A total of 950.25 acres of Government land has been identified compensate for reduction of the area respectively in Kesuvinamane Village of Chickamagalur Taluk of the sanctuary by adding 339 with survey no. 38, 39, 40, 45, 46 and 49 and in Thigada village of hectare of contiguous forest land to Tarikere Taluk with survey no. 13. the sanctuary expeditiously in a Out of the above, 80.35 acres of land with survey number 40, period of 90 days. 80.00 acres with survey number 46 and 70 acres with survey no. 49 in Kesuvinamane village and 70.32 acres in Thigada village with survey no. 13 - a total of 301.27 acres have been transferred to Forest Department in accordance with Article 71 of Karnataka Land Reforms Act 1964 by Deputy Commissioner, Chickamagalur District vide his Order No. M4: LND: CR: 195: 2007-08, dated 26-05-2009. Also a total of 648.38 acres with survey no. 38/P, 39, 40/P, 45, 46, and 49 has been transferred to Land Bank vide Government Order No. RD/106/LGC/88 dated 20-07-1994. In pursuance of the proposal by the Deputy Commissioner, Chickamagalur, the Government has ordered on 25-01-2019 to release the said 648.38 acres of land to the Forest Department from Land Bank, following which the Deputy Commissioner, Chickamagalur, in his Order No. M4: LND:CR:195:2007-08, dated 29-03-2019 has transferred 200 acres with survey no. 38, 320.30 acres with survey no. 39, 5 acres with survey no. 40, 57.33 acres with survey no. 45, 43.14 acres with survey no. 46 and 22.01 acres with survey no. 49 in Kesuvinamane village - a total of 648.38 acres to Forest Department. In lieu of 230 acres Reserve Forest granted on lease for the establishment of Kuvempu University, Revenue Department has transferred 384.56 hectares (950.25 acres) of Govt land to Forest Department for afforestation

Thanking You,

Yoursfaithfully Sd/-Registrar

Registrar,
KUVEMPU UNIVERSITY,
Jnana Sahyadri,
Shankaraghatta-577 451,
Shivamogga District
Karnataka State



GOVERNMENT OF KARNATAKA

R.P.A.D

No. FEE 51 FLL 2021 (e)

Karnataka Government Secretariat Multistoried Buildings, Bengaluru, Date: 27-10-2021.

From:

The Additional Chief Secretary to Government, Forest, Ecology and Environment Department, Bengaluru-560001.

T6:

The Secretary to Government of India, Indira Paryavaran Bhawan. Aliganj, Jorbagh Road, New Delhi-110003.

Sir,

Sub: Diversion of 89.92 hectare of forest land in Tavaraghatta Village Sy. No. 14 and Singanamane Village Sy. No. 16 both in Kasaba Hobli, Bhadravathi Taluk, Shivamogga District and Byrapura Village Sy.No.37, Kasaba Hobli, Narsimharajapura (NR) Taluk, Chikkamagaluru District for establishment and development of Kuvempu University Campus for academic activities in favour of Registrar, Kuvempu University, Jnana Sahyadri, Shankaraghatta, Shivamogga District.

Ref: The Principal Chief Conservator of Forest (Head of Forest Force), Bengaluru letter No. KFD/HOFF/A5-4(GFL)/16/2018-FC, Dated:27-07-2021.

With reference to the above subject, the proposal submitted by the Principal Chief Conservator of Forests (HoFF), Bengaluru vide letter referred at above and recommendation of the State Government (Part-V) are herewith enclosed.

I am directed to request you to convey 'in-principle' (Stage-I) approval under Section 2 of the Forest (Conservation) Act, 1980 for Diversion of 89.92 hectare of forest land in Tavaraghatta Village Sy. No. 14 and Singanamane Village Sy. No. 16 both in Kasaba Hobli, Bhadravathi Taluk, Shivamogga District and Byrapura Village Sy. No.37, Kasaba Hobli, Narsimharajapura (NR) Taluk, Chikkamagaluru District for establishment and development of Kuvempu University Campus for academic activities in favour of Registrar, Kuvempu University, Jnana Sahyadri, Shankaraghatta, Shivamogga District.

issue (3) (frame in 1202)

Yours faithfully

(S. SRINIVASA)
Under Secretary to Government

Forest, Ecology and Environment Department (Forest-C)

Copy to:

1. The Principal Chief Conservator of Forests (HoFF), Aranya Bhavan, Malleshwaram, Bengaluru-560003.

2. Spare Copies/SGF.

Part-V

(To be filled in by the Secretary in charge of Forest Department or by any other authorized officer of the State Government not below the rank of an Under Secretary)

Recommendation of the State Government

Recommended for Diversion of 89.92 hectare of forest land in Tavaraghatta Village Sy. No. 14 and Singanamane Village Sy.No. 16 both in Kasaba Hobli, Bhadravathi Taluk, Shivamogga District and Byrapura Village Sy.No.37, Kasaba Hobli. Narsimharajapura (NR) Chikkamagaluru District for establishment and development of Kuvempu University Campus for academic activities in favour of Registrar, University, Jnana Sahyadri, Kuvempu Shankaraghatta, Shivamogga District. for period of Twenty (20), Years.

(Adverse comments made by any officers or authority in part-II or Part-III or Part-IV above should be specifically commented upon)

Signature

Name '

(S. SRINIVASA)

Under Secretary to Government

Forest, Ecology and Environment Department (Forest-C)

Office Seal

Under Secretary to Government Forest. Ecology and Environment Department

(Forest-C & Co-Ordination)

File No: FEE 51 FLL 2021 (e)

Place: Bengaluru

Date: 27-10-2021

Government of Karnataka

Application Number:: ECC-11092023-3385492 Certificate Number: TRK-EC-A-110382-2023-24

> Non Encumbrance Certificate on property Form 16 (Rule 148)

An application has been made to me for an affidavit giving particulars of the registered deeds and debts, if any, in respect of the undermentioned rounds. (As stated in the application, it must be stated and explained)

Property details:

Village: Thigada


Hobli: Lingadahalli Hobli

Boundry Details- North: , East: , West: , South: , North to South: -, East to West: -;

Survey No: 13/*

Area- Hectare: - Acre: 70 Gunta: 32 Cent; -

I hereby confirm that a search has been made regarding the conducts and liabilities in respect of the said property from 2019-04-01 to 2023-09-11 in respect of the above mentioned property details and the search thereof has not revealed any conduct or liabilities in respect of the said property.





Digitally signed by PUSHPALATHA H B Date: 2023.09.14 16:49:16 +05:30 Reason: EC Certificate Location: Chikkamagalur SR	
Deputy Registrar (SRO)	Digitally signed by MANJU B G Date: 2023.09.14 17:39:01 +05:30
Digitally signed by PUSHPALATHA H B Date: 2023.09.13.19:18:51 +05:30 Reason: EC Certificate Location: Chikkamagalur SR	Digitally signed
	ATHA H B Deputy Registrar (SRO)


Reason: EC Certificate Location: Chikkamagalur SR

(1) Actions and liabilities appearing in this affidavit are as given by the applicant on the description of assets, if the description of assets given by the applicant in the registered deeds is different, such description cannot be included in this affidavit.

(2) As per Section 57 of the Registration Act and Rule 138(1) of the Registration Act, if the applicant pays the prescribed fee in the will, he will be given the registration book and the index to prepare the debenture sheet and a copy thereof.

department will not be responsible in any way if any mistakes are found in this matter.
(B) And as per this present application, the applicant himself has done the search for the debt, the department will not be held responsible in any way, even if any formal (A) But as per this present petition the search by the office staff has been done with utmost care as the petitioner is not willing to examine himself. Therefore, the

errors are found in this debt sheet in respect of the said property.





Form 16 (Rule 148)

Non Encumbrance Certificate on property

An application has been made to me for an affidavit giving particulars of the registered deeds and debts, if any, in respect of the undermentioned rounds. (As stated in the application, it must be stated and explained)

Property details:

Village: Kesavinamane(Jagara Hobli)

Hobli: Jagara Hobli

Boundry Details- North: -, East: -, West: -, South: -, North to South: -, East to West: -;

Survey No: 38/*

Area- Hectare: - Acre: 280 Gunta: 39 Cent: -

I hereby confirm that a search has been made regarding the conducts and liabilities in respect of the said property from 2019-04-01 to 2023-09-11 in respect of the above mentioned property details and the search thereof has not revealed any conduct or liabilities in respect of the said property.

frue Copy Attested by

H. B. NAGABHUSHAN, BALLE.





lier	m	
Search and certificate verifier (Verifier)	Digitally signed by PUSHPALATHA H B Date: 2023.09.14 16:49:16 +05:30 Reason: EC Certificate Location: Chikkamagalur SR	
	Deputy Registrar (SRO)	
Search and certificate preparer (Preparer)	Digitally signed by PUSHPALATHA H B Date: 2023.09.13 19:18:51 +05:30 Reason: EC Certificate Location: Chikkamagalur SR	

Digitally signed by MANJU B G Date: 2023.09.14 17:39;01 +05:30 Reason: EC Certificate Location: Chikkamagalur SR

Instructions

(1) Actions and liabilities appearing in this affidavit are as given by the applicant on the description of assets, if the description of assets given by the applicant in the registered deeds is different, such description cannot be included in this affidavit.

(2) As per Section 57 of the Registration Act and Rule 138(1) of the Registration Act, if the applicant pays the prescribed fee in the will, he will be given the registration book

(A) But as per this present petition the search by the office staff has been done with utmost care as the petitioner is not willing to examine himself. Therefore, the and the index to prepare the debenture sheet and a copy thereof.

department will not be responsible in any way if any mistakes are found in this matter.

(B) And as per this present application, the applicant himself has done the search for the debt, the department will not be held responsible in any way, even if any formal errors are found in this debt sheet in respect of the said property. Frue Copy Attested by

B. NAGABHUSHAN, B.A. LL. B.,

EV bcate & Notary Public Tarikere.



Government of Karnataka

Certificate Number: CKM-EC-A-110462-2023-24 Application Number: ECC-11092023-3388232

> Non Encumbrance Certificate on property Form 16 (Rule 148)

An application has been made to me for an affidavit giving particulars of the registered deeds and debts, if any, in respect of the undermentioned rounds. (As stated in the application, it must be stated and explained)

Property details:

Village: Kesavinamane(Jagara Hobli)

Hobli: Jagara Hobli

Boundry Details-North: -, East: -, West: -, South: -, North to South: -, East to West: -;

Survey No: 39/*

Area- Hectare: - Acre: 320 Gunta: 30 Cent: -

I hereby confirm that a search has been made regarding the conducts and liabilities in respect of the said property from 2019-04-01 to 2023-09-11 in respect of the above mentioned property details and the search thereof has not revealed any conduct or liabilities in respect of the said property.



Page 1 Of 2



William Advocate & Notary Public, Tarlina,

A Director of the

KIH. NAGABHUSHAN, BALLIB.

He copy Altested by

Search and certificate verifier (Verifier)	Digitally signed by PUSHPALATHA H B Date: 2023.09.14 16:54:25 +05:30 Reason: EÇ Certificate Location: Chikkamagalur SR	
£	Deputy Registrar (SRO)	Digitally signed by MANJU B G Date: 2023.09.14 17:38:55 +05:30 Reason; EC Certificate Location: Chikkamagalur SR
Search and certificate preparer (Preparer)	Digitally signed by PUSHPALATHA H B Date: 2023.09.13 19:20:02 +05:30 Reason; EC Certificate Location: Chikkamagalur SR	Digitally signed by MANJU B G Date: 2023.09.14 17:38:55 +05: Reason; EC Certificate Location: Chikkamagalur SR

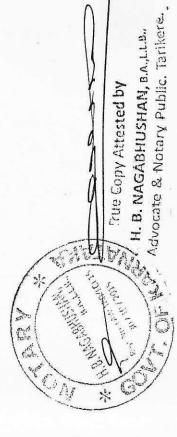
Instructions

(1) Actions and liabilities appearing in this affidavit are as given by the applicant on the description of assets, if the description of assets given by the applicant in the registered deeds is different, such description cannot be included in this affidavit,

(2) As per Section 57 of the Registration Act and Rule 138(1) of the Registration Act, if the applicant pays the prescribed fee in the will, he will be given the registration book and the index to prepare the debenture sheet and a copy thereof.

(A) But as per this present petition the search by the office staff has been done with utmost care as the petitioner is not willing to examine himself. Therefore, the department will not be responsible in any way if any mistakes are found in this matter.

(B) And as per this present application, the applicant himself has done the search for the debt, the department will not be held responsible in any way, even if any formal errors are found in this debt sheet in respect of the said property.





Government of Karnataka

Application Number: ECC-11092023-3388068 Certificate Number: CKM-EC-A-110450-2023-24

Form 16 (Rule 148)

Non Encumbrance Certificate on property

An application has been made to me for an affidavit giving particulars of the registered deeds and debts, if any, in respect of the undermentioned rounds. (As stated in the application, it must be stated and explained)

Property details:

Village: Kesavinamane(Jagara Hobli)

Hobli: Jagara Hobli

Boundry Details- North: -, East: -, West: -, South: -, North to South: -, East to West: -;

Survey No: 40/*

Area-Hectare: - Acre: 194 Gunta; 2 Cent: -

I hereby confirm that a search has been made regarding the conducts and liabilities in respect of the said property from 2019-04-01 to 2023-09-11 in respect of the above mentioned property details and the search thereof has not revealed any conduct or liabilities in respect of the said property. True Copy Attested by
Ackocate & Notary Public. Tarikere.



verifier	THA H B	
Search and certificate verifier (Verifier)	Digitally signed by PUSHPALATHA H B Date: 2023,09.14.16:48:56 +05:30 Reason: EC Certificate Location: Chikkamagalur SR	
	Deputy Registrar (SRO)	Digitally signed by MANJU B G Date: 2023.09.14 17:38:59 +05:30
Search and certificate preparer (Preparer)	Digitally signed by PUSHPALATHA H B Date: 2023.09.13 19:13:57 +05:30 Reason: EC Certificate Location: Chikkamagalur SR	Digitally signed Date: 2023.09.1

Reason; EC Certificate Location: Chikkamagalur SR

Instructions

(1) Actions and liabilities appearing in this affidavit are as given by the applicant on the description of assets, if the description of assets given by the applicant in the registered deeds is different, such description cannot be included in this affidavit,

(2) As per Section 57 of the Registration Act and Rule 138(1) of the Registration Act, if the applicant pays the prescribed fee in the will, he will be given the registration book and the index to prepare the debenture sheet and a copy thereof.

(A) But as per this present petition the search by the office staff has been done with utmost care as the petitioner is not willing to examine himself. Therefore, the department will not be responsible in any way if any mistakes are found in this matter.

(B) And as per this present application, the applicant himself has done the search for the debt, the department will not be held responsible in any way, even if any formal errors are found in this debt sheet in respect of the said property.



Ancate & Notary Public, Tarikers. JE. NAGABHUSHAN, B.A.,L.L.B.

Copy Attested by

Carrie

Government of Karnataka

Application Number: ECC-11092023-3387900 Certificate Number: CKM-EC-A-110451-2023-24

Form 16 (Rule 148)

Non Encumbrance Certificate on property

An application has been made to me for an affidavit giving particulars of the registered deeds and debts, if any, in respect of the undermentioned rounds. (As stated in the application, it must be stated and explained)

Property details:

Village: Kesavinamane(Jagara Hobli)


Hobli: Jagara Hobli

Boundry Details- North: -, East: -, West: -, South: -, North to South: -, East to West: -;

Survey No: 45/*

Area-Hectare: - Acre: 57 Gunta: 33 Cent: -

I hereby confirm that a search has been made regarding the conducts and liabilities in respect of the said property from 2019-04-01 to 2023-09-11 in respect of the above mentioned property details and the search thereof has not revealed any conduct or liabilities in respect of the said property.





Digitally signed by PUSHPALATHA H B Date: 2023.09.14 16:47:24 +05:30 Reason: EC Certificate Location: Chikkamagalur SR	
Deputy Registrar (SRO)	Digitally signed by MANJU B G Date: 2023.09.14 17:39:19 +05:30 Reason; EC Certificate
Digitally signed by PUSHPALATHA H B Date: 2023.09.13 19:14:32 +05:30 Reason; EC Certificate Location: Chikkamagalur SR	Digitally signed by MANJU B Date: 2023.09.14 17:39:19 + Reason: EC:Certificate
	HPALATHA H B Deputy Registrar :32 +05:30 (SRO)

Location: Chikkamagalur SR

Instructions

(1) Actions and liabilities appearing in this affidavit are as given by the applicant on the description of assets, if the description of assets given by the applicant in the registered deeds is different, such description cannot be included in this affidavit,

(2) As per Section 57 of the Registration Act and Rule 138(1) of the Registration Act, if the applicant pays the prescribed fee in the will, he will be given the registration book and the index to prepare the debenture sheet and a copy thereof.

(A) But as per this present petition the search by the office staff has been done with utmost care as the petitioner is not willing to examine himself. Therefore, the department will not be responsible in any way if any mistakes are found in this matter.

(B) And as per this present application, the applicant himself has done the search for the debt, the department will not be held responsible in any way, even if any formal errors are found in this debt sheet in respect of the said property.

gata' & Notary Public, Tarikere. M. B. NAGABHUSHAN, B.A., LL.B. Copy Attested by Carping Market Market



Government of Karnataka

Application Number: ECC-11092023-3387653 Certificate Number: CKM-EC-A-110461-2023-24

> Non Encumbrance Certificate on property Form 16 (Rule 148)

An application has been made to me for an affidavit giving particulars of the registered deeds and debts, if any, in respect of the undermentioned rounds. (As stated in the application, it must be stated and explained)

Property details:

Village: Kesavinamane(Jagara Hobli)

Hobli: Jagara Hobli

Boundry Details- North: , East: , West: , South: , North to South: - , East to West: -; ·;

Survey No: 46/*

Area- Hectare: - Acre: 123 Gunta: 14 Cent: -

I hereby confirm that a search has been made regarding the conducts and liabilities in respect of the said property from 2019-04-01 to 2023-09-11 in respect of the above mentioned property details and the search thereof has not revealed any conduct or liabilities in respect of the said property.



Page 1 Of 2

Cate & Notary Public. Tariffe 4.

A CONTRACTOR

YB. NAGABHUSHAN, B.A.L.L.

Ave-Copy Attested by

Search and certificate verifier (Verifier)	Digitally signed by PUSHPALATHA H B Date: 2023.09.14 16:48:41 +05:30 Reason; EC Ceritificate Location: Chikkamagalur SR
	Deputy Registrar (SRO)
Search and certificate preparer (Preparer)	Digitally signed by PUSHPALATHA H B Date: 2023.09.13 19:19:43 +05:30 Reason: EC Certificate Location: Chikkamagalur SR

Digitally signed by MANJU B G Date: 2023.09.14.17;39:08.+05;30 Reason; EC Certificate Location: Chikkamagalur SR

Instructions

(1) Actions and liabilities appearing in this affidavit are as given by the applicant on the description of assets given by the applicant in the registered deeds is different, such description cannot be included in this affidavit.

(2) As per Section 57 of the Registration Act and Rule 138(1) of the Registration Act, if the applicant pays the prescribed fee in the will be given the registration book and the index to prepare the debenture sheet and a copy thereof.

(A) But as per this present petition the search by the office staff has been done with utmost care as the petitioner is not willing to examine himself. Therefore, the department will not be responsible in any way if any mistakes are found in this matter.

(B) And as per this present application, the applicant himself has done the search for the debt, the department will not be abled responsible in any way, even if any formal errors are found in this debt sheet in respect of the said property.



4 hoate & Notary Public, Tarikere.



Government of Karnataka

Certificate Number: CKM-EC-A-110462-2023-24 Application Number: ECC-11092023-3387516

> Non Encumbrance Certificate on property Form 16 (Rule 148)

An application has been made to me for an affidavit giving particulars of the registered deeds and debts, if any, in respect of the undermentioned rounds. (As stated in the application, it must be stated and explained)

Property details:

Village: Kesavinamane(Jagara Hobli)

Hobli: Jagara Hobli

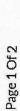
Boundry Details- North: - , East: - , West: - , South: - , North to South: - , East to West: - ;

Survey No: 49/*

Area- Hectare: - Acre: 92 Gunta: 1 Cent: -

I hereby confirm that a search has been made regarding the conducts and liabilities in respect of the said property from 2019-04-01 to 2023-09-11 in respect of the above mentioned property details and the search thereof has not revealed any conduct or liabilities in respect of the said property.





Advocate & Notary Public, Tarillere.

ON & MAGABHUSHAN, BALLLE.

		4
Search and certificate verifier (Verifier)	Digitally signed by PUSHPALATHA H B Date: 2023,09.14 16:48:23 +05:30 Reason: EC Certificate Location: Chikkamagalur SR	
	Deputy Registrar (SRO)	Digitally signed by MANJU B G Date: 2023.09.14.17:39:13 +05:30 Reason: EC Certificate
Search and certificate preparer (Preparer)	Digitally signed by PUSHPALATHA H B Date: 2023.09.13 19:20:18 +05:30 Reason: EC Certificate Location: Chikkamagalur SR	Digitally signed by MANJU B Date: 2023.09.14.17.39:13 + Reason: EC Certificate

Location: Chikkamagalur SR

Instructions


(1) Actions and liabilities appearing in this affidavit are as given by the applicant on the description of assets, if the description of assets given by the applicant in the registered deeds is different, such description cannot be included in this affidavit.

(2) As per Section 57 of the Registration Act and Rule 138(1) of the Registration Act, if the applicant pays the prescribed fee in the will, he will be given the registration book

and the index to prepare the debenture sheet and a copy thereof.

(A) But as per this present petition the search by the office staff has been done with utmost care as the petitioner is not willing to examine himself. Therefore, the department will not be responsible in any way if any mistakes are found in this matter.

(B) And as per this present application, the applicant himself has done the search for the debt, the department will not be held responsible in any way, even if any formal errors are found in this debt sheet in respect of the said property.





Reference Number: IMR12A3887056DDC50



Date of Printing: 25-09-2023

Mutation Register Copy

District	Chikamagalur	Transaction Year	2014-2015	Mode of Change	Court Order
Taluk	Tarikere	Transaction Number		Mode of Possession	
Hobli	Lingadahalli	Source	Sub-Divisional Officer Order		*RRT/CR/217/10-11
Village	Thigada	MR Number	H5 ·	n /	07/08/2014
					(Area in Acres and Gun

Survey no	Sector w	ise area details	Land Reve	nue Deteile	D-44	1	
11/*/*	Total:	58.07.00.00	Revenue	34.07	Patta Govt	Soil pattern	Shar
	Kharab (a):	0.00.00.00	Judy:	0.00	Govi	Red Soil	
	Kharab(b):	0.37.00.00	Session:	0.00			
***************************************			Water Rate:	0.00			
12/*/*	Total:	5.14.00.00	Revenue	5.00		D 16 11	
	Kharab (a):	0.00.00.00	Judy:	0.00	- Govt	-Red Soil	
	Kharab(b):	0.00.00.00	Session:				
		0.00.00.00	Water Rate:	0.00			
3/*/*	Total:	72.02.00.00	······································	0.00			
	Kharab (a):	0.00.00.00	Revenue	420.56	Govt	Red Soil	
	Kharab(b):	1.10.00.00	Judy:	0.00			
	Tenarao(o).	1.10.00.00	Session:	0.00			
4/*/*	Total:	10.20.00.00	Water Rate:	0.00			
-1/ X	Kharab (a):	10.29.00.00	Revenue	62.58	- Govt	Red Soil ·	
	Kharab(b):	0.00.00.00	Judy:	0.00			
	Kliarau(u):	0.24.00.00	Session:	0.00			
5/*/2			Water Rate:	0.00			
3/ /2	Total:	21.00.00.00	Revenue	121.90	Govt	Red Soil	
	Kharab (a):	0.19.00.00	Judy:	0.00			
	Kharab(b):	0.00.00.00	Session:	0.00			
			Water Rate:	0.00			
3/*/*	Total:	3.00.00.00	Revenue	16.23	- Govt	Red Soil	
	Kharab (a):	0.00.00.00	Judy:	0.00			
	Kharab(b):	0.15.00.00	Session:	0.00	Field	DIAN	
			Revenue	0.00	1/1		
)/*/*	Total:	4.23.00.00	Judy:	26.14	Goyt -	Red Soil	
	Kharab (a):	0.00.00.00	Session:	0.00	12/	rece son	
,	Kharab(b):	0.07.00.00	Water Rate:	0.00	1 1 1 m	9	
			Revenue	0.00	(m)		
/*/2	Total:	18.00.00.00	Judy:	105.70	- Govt	Red Soil	
	Kharab (a):	0.00.00.00	Session:	0.00		red 5011	
	Kharab(b):	1.00.00.00	Water Rate:	0.00	200		-
			Tanta Italic.	0.00 frue	Copy At	Ested DY	

	d their area in Survey No	7	7.4	1	1		1
Survey no	Name of Owner	Area	Khata number	Mode of Possession	Rights	Debts	Conditio
11/*/*	Department of Horticulture -	48.05.00.00	88	Subject to condition MR-7/84-85			Original
	Department of Horticulture -	48.05.00.00	88	Subject to condition MR-7/84-85			Change
	Department of Agriculture -	9.05.00.00	9999	SanctionMR-3/50-51 RR-177			Original
	Department of Agriculture -	9.05.00.00	9999	SanctionMR-3/50-51 RR-177			Changed
12/*/*	Department of Horticulture -	5.14.00.00	88	MR-7/84-85			Original
	Department of Horticulture -	5.14.00.00	88	MR-7/84-85			Changed
13/*/* 🖍	Forest Department	70.32.00.00	9999	- 01/07/2009 MR 19/2008- 2009			Original
	Forest Depatment	70.32.00.00	9999	- 01/07/2009 MR 19/2008- 2009			Changed
14/*/*	Rajgiri and Small Khan Estate Private Limited	10.05.00.00	1	Purchase 24/09/2004 MR 3/2004-2005			Original
	Rajgiri and Small Khan Estate Private Limited	10.05.00.00	1	Purchase 24/09/2004 MR 3/2004-2005			Changed
15/*/2	K. Shivakumar Bin Kanakarajan	20.21.00.00	94	Purchase 28/08/2006 MR 4/2006-2007	MR-4/82-83 Mortgage to Canara Bank		Original
	K. Shivakumar Bin Kanakarajan	20.21.00.00	94	Purchase 28/08/2006 MR 4/2006-2007	MR-4/82-83 Mortgage to Canara Bank		Changed
18/*/2	Syed Bashir Begum -	17.00.00.00	5	Together 21/08/2010 MR 4/2010-2011			Original
	Syed Bashir Begum -	17.00.00.00	5	Together 21/08/2010 MR 4/2010-2011			Changed
19/*/*	Rajgiri and Small Khan Estate Private Limited	2.25.00.00	1	Purchase 24/09/2004 MR 3/2004-2005			Original
	Rajgiri and Small Khan Estate Private Limited	2.25.00.00	1	Purchase 24/09/2004 MR 3/2004-2005			Changed
20/*/*	Anees Ul Haq KM, Bin KM Umar- Bhu.P	4.16.00.00		Other 07/07/2012 MR T5/2011-2012			Original
	Anees Ul Haq KM, Bin KM Umar-Bhu.P	4.16.00.00	0	Other 07/07/2012 MR T5/2011-2012			Changed

Mutation Order Details:	Functional mutation	
Moldon (Toul)	Accepted	
Mokkam : Tarikere Mutation Order Date : 11/09/2014		Signature/-
		Revenue Inspector
Amount: Rs 25 (up to 4 pages), Rs 5 for each additional page (from 5th page)		Hobli: Lingadahalli



Signed By: Sarinidhi D T Signed on: 11-09-2014 05:44:42 PM

Reference Number: IMR12A3887056DDC50



Date of Printing: 25-09-2023

Mutation Register Copy


District	Chikamagalur	Transaction Year	2019-2020		
Tabele				Mode of Change	Court Order
Taluk	Chikamagalur	Transaction Number	13	Mode of Possession	
Hobli	Jagara	Source	District Commissions - L	31 .	
Village	Vanada		District Commissoner order	Number	M4LNDCR195/2007/08
vmage	Kesavinamane	MR Number	H1	Date	29/03/2020
					(Area in Acres and Gunta

Survey no	Sector w	rise area details	Land Reve	nne Details	Patta	Tale	
38/*/*	Total:	280.39.00.00	Revenue	0.00	Govt	Soil pattern Red Soil	Shar
	Kharab (a):	0.00.00.00	Judy:	0.00	Gove	Ked Soil	
	Kharab(b):	0.00.00.00	Session:	0.00			
			Water Rate:	0.00			
39/*/*	Total:	320.30.00.00	Revenue	0.00	-		
***************************************	Kharab (a):	0.00.00.00	Judy:	0.00			
***************************************	Kharab(b):	0.00.00.00	Session:	0.00			
			Water Rate:	0.00			
10/*/*	Total:	194.02.00.00	Revenue	508.65	Govt	Red Soil	
	Kharab (a):	44.15.00.00	Judy:	0.00		Iced 50H	
	Kharab(b):	0.00.00.00	Session:	0.00			
			Water Rate:	0.00			-
5/*/*	Total:	58.02.00.00	Revenue	401.85		Red Soil	
	Kharab (a):	0.09.00.00	Judy:	0.00		IXed Soil	
	Kharab(b):	0.00.00.00	Session:	0.00			
			Water Rate:	0.00			
6/*/*	Total:	128.28.00.00	Revenue	869.62	Govt	Red Soil	
	Kharab (a):	5.14.00.00	Judy:	0.00	1	Ccd 5011	
	Kharab(b):	0.00.00.00	Session:	0.00			
			Water Rate:	0.00			
9/*/*	Total:	92.01.00.00	Revenue	0.00	-	Red Soil	
	Kharab (a):	0.00.00.00	Judy:	0.00		2 2 2 2	
	Kharab(b):	0.00.00.00	Session:	0.00		opy Attested by	
****			Water Rate:	0.00		GABHUSHAN, B.A.,L	В.

Owners and the	heir area in Survey No			Advoc	ate & Not	ary Publ	ic. latikus
Survey no	Name of Owner	Area	Khata numbe	r Mode of Possession			
39/*/*	Forest Department	320.30.00.00	9999	Winde of Possession	Rights	Debts	Condition
- Mutano - Maria - Angelonia	Land Bank	320.30.00.00		THE DESCRIPTION OF THE PROPERTY OF THE PROPERT			Added
45/*/*	Forest Department	57.33.00.00	9999	- MR-2/98-99	797		Removed
	Land Bank	57.33.00.00	9999	1. 1. 1. 1. 1. 1. 1. 1. 1. 1. 1. 1. 1. 1			Added
6/*/*	Forest Department	43.14.00.00		- MR NO-2/98-99	67/		Removed
	12 orest Department	J43.14.00.00	9999	- NAKE			Added

	I		7	DIOOMI ONLINE	
~	Land Bank	43.14.00.00	9999	- MR-2/98-99	Removed
49/*/*	Forest Department	22.01,00.00	9999		
	Land Bank	22.01.00.00	9999	LVD 2 ma se	Added
38/*/*				- MR-2/98-99	Removed
301.1.	Forest Department	200.00.00.00	9999		Added
	Land Bank	200.00.00.00	9999	Put Together MR NO-2/98-99	
10/*/*	Forest Department	5.00.00,00	9999	1 to 10gemer 1VIX 140-2/98-99	Removed
)	Land Bank				Added
	Trang pank	5.00.00.00	9999	Put Together MR-2/98-99	Removed

Mutation Order Details:	Functional mutation Accepted
Amount: Rs 25 (up to 4 pages), Rs 5 for each additional page (from 5th page)	



Signed By: Yatishkumar H B Signed on: 08-07-2020 11:10:16 AM

Records Of Rights, Tenancy And Crops (R.T.C) Form No 16

Village form 2 Taluk seal		Taluku : Tarikere	9.1	Hobii	II .	I ingadahalli	шэ, геша	ucy Aud Crops (chancy And Crops (K.1.C.) Form 100 10	orm ive to		ŕ	Valid from	Print Pag 15/09/201	Valid from 15/09/2014 16:36:00 To Till Date	o Till Date	
Survey	3.Extent of	Acre Gunta	ıta	4. Revenue	L	Rs. Paise.	H	9.Owner Name, Father Name	ather Name		Khata	10 A conieit	10 A conjeition Tyme and		11 Other	11 Other rights and linklikes	Non
Number	Total Extent	72.02.00.00		(a)Land Revenue	L	420.56		and address		Ac Gun	110.	Description	ion 13pc and	L	Rights :	I I I I I I I I I I I I I I I I I I I	Liablities:
* 13	Karab(a) Karab(b) Remalning	0.00.00.00 1.10.00.00 70.32.00.00		(b)Jodi (c)Cesses (d)Water Rate	000	0.00	For	Forest Department		70.32.00,00	6666	MR 19/2008-2009 01/07/2009 -	98-2009				
2. Hissa	*			Total		420.56											
5.Soil	7. Tree Details		8.Irrigation	8.Irrigation Details as per Extent													
Type Red Soil	Name Nos	S.No Water	ree Kharif Ac Gum	f Rabi	Garden. Ac Gun	inn Ac Gun	l mi										
6. Patta				4-000-1	·					1000		***************************************					
Government									,								
2. Cultivati	12. Cultivation and Tenancy Details	ıiis		402	7	2 A 1	27	111	0010	000	VCC		7	- C	C		
Year	Cultivator Name and Place of Residence	e and Pince o	of Residence	Sale L	renimoy Dealls	100		ation Div. wet.	Crop Name	5	FC	Crop Extents		Water	7	Mix	Mixed Crop
		٧			Extent Ac Gun 4	Rent 5	Cls Extent 6 Ac Gun 7		6		Single 10	Mixed 11	Total 12	Source 13	reid per Ac	Mixture Name 15	Extent Ac Gun 16
2023-2024 Klarif	Forest Department	-					No. of the second secon		AN INNOVA	V	S. NAGAR	200.00000 0.00.00000 0.00.00 TUE Copy Aftested by S. NAGABHUSHAN, F.	D. B. NAGABHUSHAN, B.A.L.L.B.,		0.00		
								···		Linear	Second at the last		-				

Date:19/09/2023 11:09

RTC DIGITALLY SIGNED BY: PRATHAP KUMAR M K ON 7/6/2020 4 Bhoomi Land ID: 6993-4100-0013 Amount: Rs. 25 RTC UniqueNumber: I12A4A87834ACD49

Rules 40, 42, 58 and 70 of the Kamataka Land Revenue Rules, 1966 *: Since crop survey information is not received, crop infromation has not been entered

Extent in Acres and Guntas





Records Of Rights, Tenancy And Crops (R.T.C) Form No 16

Number 38	3.Extent of Land	110	Acre Gunta	4	4. Revenue R	Rs.	Rs. Paise.		9.Owner Na	9.Owner Name, Father Name	Name	Extent	Khata	10.Acquisition Type and	on 1 ype and		11. Other r	11. Other rights and liablities	SS
æ	Total Extent	280.3	280.39.00.00	(a)Lanc	(a)Land Revenue	000	3		and address	SS		Ac Gun	no.	Description			Rights:	T	Liablifies:
	Karab(a) Karab(b) Remaining	0.00.1	0.00.00.00 0.00.00.00 280.39.00.00	(b)Jodi (c)Cesses (d)Water F	(b)Jodi (c)Cesses (d)Water Rate	0.00	0.00	<u> </u>	Grass Land (Hullu banni) Forest Department	(Hullu ban rtment	(im	80,39,00,00	6666 6666	RR-38 Put together MR H1/2019-2020 08/07/2020 -	together 19-2020				
2. Hissa	*	ļ		1	Total	0000		T											
5.Soil	7. Tree Details		8.1	Irrigation De	8.Irrigation Defails as per Extent	Extent													
ype	Name Nos	S.No	Water	Kharif Ac Gun	Rabi Ac Gun	Garden. Ac Gun	Total Ac Gun	E											
Red Soil																			
6. Patta				San Plantes	A110232.00								KIII. WAL						
Government																			
. Cultiva	12. Cultivation and Tenancy Details	tails		V	0	7	7		000	20	1770	763	70	0.42	623	- Ü	VC		
Year	Cultivator Name and Place of Residence	me and 1	Place of R	esidence	Chilli	D ta	-	DAME:	7	Downson	Crop Name	<u>う</u> つ)	Cross Extents	200	Water	Yield per Ac	Mix	CP
i Sedsoi			7			Extent Ac Gun 4	Rent 5	Cls Ac	Extent 8 Ac Gun 7 8		6	S =	Single 10	Mixed 11	Total 12	Source 13	14	Mixture Name 15	Extent Ac Gun 16
2023-2024 Kharif	Land Bank								1			0.00.00.00		00.00.00.0	00.00.00.0		0.00		
	Grass Land (Hullu banni)	lu bann	(h							/		0.00.00.00		0.00.00.00.0	0.00.00.00		000		
	Forest Department	at			Омп		11.	Second !	2	/*/	, and a second	0.00.00.00		0.00.00.00.0	0.00.00.00		0.00		
	Nicoland Programme							1		19/10				i		1			
					* ***	V	*	- 6	1	943	V	Trile Copy Attested by	DV Att	ested b	>	\			
	-					olombolii - X	- the	AN I SARANA	1 4			H. B. NAGABINUSHAM, BALLE	ABIL	SHAM	B.A.L.L.B.	3			

Extent in Acres and Guntas



Date :19/09/2023 11:08

Rules 40, 42, 58 and, 70 of the Kamanka Land Revense Rules, 1966 *: Since crop survey information is not received, crop infromation has not been entered

Amount: Rs. 25 Bhoomi Land ID :6098-6300-0155 RTC UniqueNumber: 112A3886E6646314

Print Page No: 1/1 Valid from 08/07/2020 To Till Date Page serial No: Records Of Rights, Tenancy And Crops (R.T.C) Form No 16 Village: Kesavinamane Hobli : Jagara Taluku : Chikkamagaluru 12A386E6613149 Village form 2 Taluk seal 33

LAINK SERI	TUIT	nun	Turner		HOUL ORGAN	202		A mage . Axes a transmin	Amunit.		- C	A STATE OF THE PERSON NAMED IN COLUMN STATE OF THE PERSON NAMED IN	THE REAL PROPERTY AND ADDRESS OF THE PERSON NAMED IN COLUMN TWO IS NOT THE PERSON NAMED IN COLUMN TWO IS N
	3.Extent of Land Acre Gunta	A Dr	cre Gunta	4	4. Revenue	Rs. Paise.	ise.	9.Owner Name, Father Name	Extent	Khata	Khata 10.Acquisition Type and	11. Other rights and liablities	and fiablities
1. Survey	Total Extent	32	320.30.00.00	(a)Lan	(a)Land Revenue	00'0		and address	Ac Gun	no.	Description	Rights:	Liablities:
g.	Karab(a) Karab(b) Remaining	32 0 01	0.00.00.00 0.00.00.00 320.30.00.00	(b)Jodi (c)Cesses (d)Water F	(b)Jodi (c)Cesses (d)Water Rate	0.00		Forest Department	320.30.00.00	6666	MR H1/2019-2020 08/07/2020 -		
2. Hissa				1	Total	0.00							
5.Soil	7. Tree Details	22	8	Irrigation D	8.Irrigation Details as per Extent	xtent							
Type	Name Nos		S.No source	Kharif Ac Gun	Rabi Ac Gun	Garden. Ac Gun	Total Ac Gun				400		
Red Soil		ASI II 1 11 11											
6. Patta		***************************************											
Government				nannagan kana yan									
12. Cultiva	12. Cultivation and Tenancy Details	Details		_ C ×			\rac{\pi}{(}	00/01/00/01/00/01/00/00/00/00/00/00/00/0			アコアコココア	Co	

12. Cultiva	12. Cultivation and Tenancy Details	7	10010000001110000000000000000000000000	//////////////////////////////////////	つ つ	0	000		しいと	162621221			O			
Year	Cultivator Name and Place of Residence Culti 1 Le	Calle	Tenanda Details		Land	Litilisation	Distrect	ファロナロ	りつつ	Crop Extents.	<u> </u>	The M		Mixed Crop	Crop	
and Season		type	Extent Rent Ac Gun 4 5	Rent 5	CIs /	Extent Ac Gtm 7	of Garden 8	6	Single 10	Mfxed 11	Total 12	Source 13	1 Kild Jet Ac	Mixture Name 15	Extent Ac Gun 18	
2023-2024 Kharif	2023-2024 Land Bank Kharif								0.00.00.00	00.00.000 0.00.00.00	0.00.00.00		000			
	Forest Department	Омп		Real U.Se.					0,00.00.00	0000000 00000000 00000000	0.00.00.00		0.00			

Bhoomi Land ID:6098-6300-0051 RTC UniqueNumber: 112A3886E6613149 Amount: Rs, 255 Date :19/09/2029 11:04

Rules 40, 42, 58 and, 70 of the Kamanaka Land Reverne Rules, 1966 *: Since crop survey Information is not received, crop infromation has not been entered

H. B. NAGABHUSHAN, B.A., LL. F.

Tous Copy Attested

(43 to 0







Taluku : Chikkamagaluru

Village form 2

Records Of Rights, Tenancy And Crops (R.T.C) Form No 16 Hobli : Jagara

Village: Kesavinamane

11. Other rights and liabilities
Rights: Liab Print Page No: 1/1 Valid from 08/07/2020 To Till Date reserves the right Tree owner 10.Acquisition Type and Description RR-40 Put together MR H1/2019-2020 MR 10/2008-2009 Put together MR-5/92-93 Put together 08/07/2020 03/07/2009 Khata no. 6666 6666 6666 24 80,35,00,00 39.02.00.00 24.30.00.00 5.00.00.00 Extent Ac Gun 9.Owner Name, Father Name and address Doopada Gavi Estate Gomala (Feedlot) Forest Department Bhadra Forest Total Ac Gun Rs. Paise 508.65 508.65 0.00 0.00 Garden, Ac Gim 8.Irrigation Details as per Extent 4. Revenue Rabi Ac Gun (a)Land Revenue Total (d)Water Rate (c)Cesses (b)Jodi Kharif Ac Gun Water 3.Extent of Land Acre Gunta 194.02.00.00 49.27.00.00 44.15.00.00 00'00'00'0 S.No Nos 7. Tree Details Total Extent Karab(b) Remaining Karab(a) Name 1. Survey Number Taluk seal Government 2. Hissa 6. Patta Red Soil 5.Soil Type 40

Extent Mixed Crop Mixture Name 15 Vield per Ac 0.00 0.00 Source 13 0.00.00.0 0.00.00.0 Total 12 0.00.00.00 Mixed 11 0.00.00.00 00'00'00'0 Single 10 000000000 Crop Name of Garden Extent Ac Gun 7 - Cand Otilisation S G Rent 5 Tenancy Details Ac Gun 4 Extent A She Cultivator Name and Place of Residence 12. Cultivation and Tenancy Details Bhadra Forest Land Bank Year and Season 2023-2024 Kharif

RTC UniqueNumber: Amount: Rs. 25 11.03 Date: 19/09/2023

Own

Forest Department

Extent in Acres and Guntas

Doopada Gavi Estate

Gomala (Feedlot)

Bhoomi Land ID :6098-6300-0156

112A3886E6606C53

0.00

0.00.00.0

0.00.00.00

00'00'00'0

0.00

0.00.00.00

0.00.00.00

00'00'00'

0.00

0.00,00.00

0.00.00.00

00'00'00'

Rubes 40:47:38 and 70 of the Kamusikeland Revene Rules, 1966 [TULE COS Sude 6000 Survey Information Is not received, crop infromation has not been entered

Advocate & Notary Public, Tarikere. H. B. NAGABHUSHAN, B.A.LL.B.



Village form 2 Taluk seal	33 2	LANGEGEORGE TAIUKU : Chikkamagaluru	m galuru	Record Hobli: Jagara	Secords C	fRight	ts,Tena	Records Of Rights, Tenancy And Crops (R.T.C) Form No 16 Jagara Village: Kesavinamane	Crops (R.T.C) Form Village : Kesavinamane	rm No 16		.Page	Valid from Page serial No :	Print Pag 08/07/202	Print Page No: 1/1 Valid from 08/07/2020 To Till Date	220	
	3.Extent of Land	Acre Gunta		4. Revenue	RS. F	Rs. Paise.	5	9.Owner Name, Father Name	ner Name	Extent	Khata	10,Acquisit	10.Acquisition Type and		11. Other ri	11. Other rights and liablities	
1. Number	Total Extent	58.02.00.00	(a)Lanc	(a)Land Revenue	401.85	35		and address		Ac Gim	no.	Description			Rights:	Liat	Liablities:
45	Karab(a) Karab(b) Remaining	0.00.00.00	(b)Jodi (c)Cesses (d)Water Rate	ses er Rate	0.00		Fo	Forest Department		57.33.00.00	6666	MR H1/2019-2020 08/07/2020 -	19-2020				
2. Hissa				Total	401.85	15											
5.Soil	7. Tree Details	8.	8.Irrigation Defails as per Extent	fails as per	Extent							11-73				4.000	
Type	Name Nos	S.No Water	Kharif Ac Gun	Rabi Ac Gun	Garden. Ac Gun	Total Ac Gun	s	*	mart Allicas							1 1 1 1 1 1 1 1 1 1 1 1 1 1 1 1 1 1 1	
Red Soil																	
6. Patta																	
Government						No. opinika sa na fada a na ha											
12. Cultiva	12. Cultivation and Tenancy Details	ails	S	, ,	700	70	40	0000	コアンへ	こびつ	S L	ンでツ	000	7	V		
Year	Cultivator Nan	Cultivator Name and Place of Residence	1	Collect ITE	Tench of Details	_	Land Littisalion	7		BB	t	rep Extents	50	Water		Mixed Crop	Crop
and Season		N		type Ac	Extent Ac Gun 4	Rent C	Cls Ex	Extent of Garden Ac Gun 7 8		S	Single 10	Mixed 11	Total 12	Source 13	1 kilu pet Ac	Mixture Name 15	Extent Ac Gun 16
2023-2024 Kharif	Land Bank					*		1	The one of the owner	0.00.0	0.00.00.00	0.00.00.00	0.00.00.00	,	0.00		
	Forest Department	Ħ		Own		Meswell - I		6+4		0.00.0	0.00.00.00.0	0.00.00.00	0.00.00.00		0.00		
					W 100 M												

Date:19/09/2023 11:02 Amount: Rs. 25 Acksonators, Motary Publike Unique Nut

from Copy Altested th

ACKAG GOAFSERA Works Remarks Land Revene Rules, 1966

Bhoomi Land ID :6098-6300-0060

Extent in Acres and Guntas





12A388E65E9437

Village form 2

Records Of Rights, Tenancy And Crops (R.I.C) Form No 16

Village: Kesavinamane

11. Other rights and liabilities
Rights: Liab Print Page No: 1/1 Valid from 08/07/2020 To Till Date 10.Acquisition Type and MR H1/2019-2020 MR 10/2008-2009 03/07/2009 -08/07/2020 Khata no. 6666 6666 80.00.00.00 43.14.00.00 Extent Ac Gun 9.Owner Name, Father Name and address Forest Department Bhadra Forest Total Ac Gun Rs. Paise 869.62 869.62 0.00 0.00 Garden, Ac Gun Hobli : Jagara B.Irrigation Details as per Extent 4. Revenue Rabi Ac Gun (a)Land Revenue (d)Water Rate (c)Cesses (b)Jodi Kharif Ac Gun Taluku : Chikkamagaluru 3.Extent of Land Acre Gunta Water 128.28.00.00 123.14.00.00 5.14,00.00 00'00'00'0 S.No Nos 7. Tree Details Total Extent Karab(b) Remaining Karab(a) Name 1. Survey Number Government Taluk seal 2. Hissa Red Soil 6. Patta 5.Soil Type 46

Ac Gun 16 Extent Mixed Crop Mixture Name 15 Yield per Ac 7 0.00 0.00 0.00 Water Source 13 0.00.00.0 0.00.00.0 0,00,00,00 Total 12 Grop Extens Mixed 11 0.00.00.00 00'00'00'0 0.00.00.00 00.00.00.0 Single 10 0.00.00.00 00.00.00.0 Crop Name Land Chilishton | Dry met of Garden Extent Ac Gtm 7 CIS 0 Rent 5 Tenancy Details Ac Gun 4 Extent Own A ste Cultivator Name and Place of Residence 12. Cultivation and Tenancy Details Forest Department Bhadra Forest Land Bank Year and Season 2023-2024 Kharif

H. B. NAGASHUSHAN, D.A.L. S.,
RTC DigitALLY SIGNED BY Yetishkumer H B ON 7/8/2020 1


Rates 40, 12, S8 and 70 Date :19/09/2023 11:01

Extent in Acres and Guntas

Rules 40, 42, 58 and, 70 of the Kamanka Land Revenne Rules, 1966 * : Since crop survey information is not received, crop infromation has not been entered

Bhoomi Land ID:6098-6300-0061





Village form 2

Records Of Rights, Tenancy And Crops (R.T.C) Form No 16

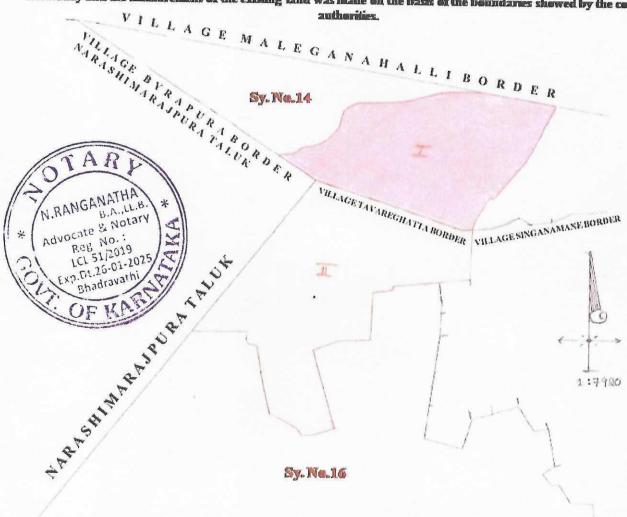
Valid from 08/07/2020 To Tall Dece

Taluk seal	Taluk	= 1	- 1	Hob	Jagar				Villag	Village: Kesavinamane	ляпе		Page	serial No:	000011202	Valid Hoth Co/O//2020 10 111 Date Page serial No :		
1. Survey	3.Extent of Land		1	4. Revenue	4	Rs. Paise		ITMO'S	9.Owner Name, Father Name	ther Name	Extent Ac Gun	Khata	10.Acquisit	10.Acquisition Type and		11. Other	11. Other rights and liablities	
egmac.		92.01.00.00	(a)La	(a)Land Revenue		0.00		alla	augu ess		De Cours	HO.	Description		-	Rights:	Lia	Liablities:
49	Karab(a)	0.00.00.00	ipor(a)	IDC		0.00		Bhadra Forest	Forest		70.00.00.00	6666	MR 10/2008-2009	08-2009				
•	Karab(b) Remaining	92,01,00.00	w(b)	(d)Water Rate		000		Forest L	Forest Department		22.01.00.00	6666	03/07/2009 - MR H1/2019-2020	9 - 6				
2. Hissa	*		I	Total		0.00							08/07/2020)-(stone .			
5.Soil	7. Tree Details	8.	8.1rrigation Details as per Extent	Details as 1	er Extent							111 - 1200						
Type	Name Nos	S.No Water source	Kharif Ac Gun	Rabi Ac Gun	Garden Ac Gum		Total Ac Gun								****			
Red Soil				-				-,										
6. Patta					W. T.						W. 512 - 112 - 112 - 112 - 112 - 112 - 112 - 112 - 112 - 112 - 112 - 112 - 112 - 112 - 112 - 112 - 112 - 112 -		A					
Government				- Harris - H	- Curanitary												•	
12. Cultival	12. Cultivation and Tenancy Details	lails	70			-	C		C	上をりて	7	(200		7		
Year		Cultivator Name and Place of Residence.	Residence	Colf	Tenance Defails		rand	Vand Juliolities		Crop Namie	De la	19	Cop Externs.	以	Waller	2	Mixed Crop	Crop
1		٧			Extent Ac Gun 4	Rent 5	Cls 6	Extent Ac Gun 7	ol Garden 8		Sing 10	ej.	Mixed 11	Total 12	Sоптсе 13	tield per Ac 14	Mixture Name 15	Extent Ac Gun 16
2023-2024 Kharif	Land Bank				10						0.00.00.00		0.00,00.00	00.00.00.0		0.00		
	Bhadra Forest								******		00'00'00'0		0.00.00.00	0.00.00.00		0.00		
	Forest Department	nent		Own							00'00'00'0		0.00.00.00	0.00.00.00.0		0.00		And the second s
							1	100				0						
			**************************************	Waller of the second			W.			4	rue Copy Attested by	tteste	yd by	LLB.	1			
Extent in Acı	Extent in Acres and Guntas			Dat	Date :19/09/2023 10:56	2023 10		Amount	Rs. 25	Amount: Rs. 25 / Act / Ocate & Notable Por Reconstincts.	BY SUS NUC	PENY 9	N. 71817820	Tarikere.	umber:	Bhoomi 112A3886E659	Bhoomi Land ID:6098-6300-0064	-6300-0064
									\ \}	N. C.	ules 40, 42, 58 and	70 of the K	arnataka Land	58 and, 70 of the Karnataka Land Revenue Rules, 19	996	man I among the feet		

Rules 40;-47; 58 End, 70 of the Kamaiaka Land Revenue Rules, 1966 *: Since crop survey-Information is not received, crop infromation has not been entered

VIII.ACE: TAVAREGHATTA, SINGANAMANE HOMLI: KASABA TALUK: BHADRAVATHI DISTRICT: SHIMDGA

A map prepared for the forest area of Tavareghatta and Singanamane villages, which given on lease bases to Knvempn University and the measurement of the existing land was made on the basis of the boundaries showed by the concerned



SL. NO	VILLAGE	SY.NO	BLOCK	EXTENT AC. GUN.	REMARKS
01	Tavareghatta	14	I	65-12	-
02	Singanamane	16	n	87-26	

Remarks:1. The above said measurement was made on the order issued by respected Tahasildar No. L.N.D. C.R.: 02-00-2021, and TQADER other-398/20-21 for survey number 14 of Tavareghatta village and survey number 16 of Singanamene Village, and map prepared as per the existing area boundary showed by the concerned authority of lowernun University.

2. The measurement of the set area was carried out in front of the concerned authority of Kuvempu University and zumal forest officers.

Lovernor University Let often by 147 (1) contents to the pero con Equit evalua


Aldara, Section

ಆಂಗ್ಯ ಸಂಗಕ್ಷಣಾಧಿಕಾರಿ ಮತ್ತು Deputy Range Fo. est Office ನಿರ್ದೇಶಕರು, ಭದ್ರಾ ಮಲ ಸಂರಕ್ಷತ unconvaca

उत्तरकारमध्य Adamsha-110 distinctive to ಥೂ.ಸ.ನಿ ಕಥೇರಿ, ಫದ್ರಾಪತಿ

VILLACE: BYRAPURA BOBLE KASABA TALUK: NARASIMARAJAPURA DESTERCE: CHIKKAMAGALUR

A map prepared for the forest area of Byrapura village, which given on lease bases to Knvempu University and the measurement of the existing land was made on the basis of the boundaries showed by the concerned authorities.



SL.RO	VELAGE	SYLNO	BLOCK	extent ac. gun.
M)	HVEAPUEA.	10	w	69.22

Remarks: 1. The above said measurement was made on the order issued by respected Tahasildar No. L.N.D.C.R: 05-01-2021, 68/2020-21 and TQADER others- 378/20-21 for survey number 37 of village Byrapora and map prepared as per the existing area boundary showed by the concerned authority of knyempu University.

2. The measurement of the set area was carried out in front of the concerned anthority of knyempu University and zonal forest officers.

Eurempa Owversity Smokaroghata 577 454 ಸಹಾಯಕ ಅರಣ್ಯ ಸಂರಕ್ಷಣಾಧಿಕಾರಿ ರಣ್ಯ ವನ್ಯಜೀವಿ ಉಪವಿಧಾಗ

9226

liegistrar ...

eddy kodynadaso com Addresson, way soons to Ferest Officer ulganislada diamignet faring harries

-usore Yeld life Range LAKKAVALLI

ಚಂಡದು ಎ.ಎ. storonere et

After when er , se lo, est Officee Aldara Section

COLUMNIA SANGO Digitaliyasi sisi

TORAI-II

(For Projects other than liner Projects) Government Of Karnataka

Office of The Deputy Commissioner, Shivamogga District

SMGDC-LND(1)/MISC/564/2023(E-230500)

Dated:25-03-2024

TO WHOM SO EVER IT MAY CONCERN

In Compliance Of the Rule 6(3)(c) of the Forest (Conservation) Rules, 2003 (as amended vide the Forest (Conservation) Amendment Rules 2014:Forest (Conservation) second Amendment Rules 2014 and Forest (Conservation) Amendment Rules 2016) it is certified that in Tavaragatta Village S.no 14, 65-12 Acres, (26-42 hectares) and Singanamane Village S.no 16, 87-26 Acres, (35-47 hectare) of forest land proposed to be diverted in favour of Registrar Kuvempu University Shankarghatta, Shimoga District (name of user agency) for Establishment and Development of University (purpose for diversion of forest land) in the Shivamogga district falls within the jurisdiction of Tavaragatta and Singanamane village(s) in Bhadravathi tehsils.

It is further certified that:

- (a) the complete process of identification and settlement of rights under the FRA, has been carried out for the entire Tavaragatta Village S.no 14, 65-12 Acres, (26-42 hectares) and Singanamane Village S.no 16, 87-26 Acres, (35-47 hectare) of forest land proposed for diversion. The certified letter from Assistant Director, District Scheduled Tribes Welfare Officer, Scheduled Tribes Welfare Department, Shivamogga is enclosed. Any how this letter of AD at its last para makes it very clear that there are no applications for claiming the rights, the question of placing before the Sub Division level committee and District level committee does not arise. Hence annexure II and III are not enclosed as they are not applicable.
- (b) The diversion of forest land for facilities managed by the Government as required under Section 3(2) of the FRA have been completed and the Gram Sabhas have given their consent to it:

(c) The proposal does not involve recognized rights of Primitive Tribal Groups and Pre-agricultural communities.

Encl: As above

(Gurudatta Hegade)

DEPUTYCOMMISSIONER, SHIVAMOGGA Dist, KARNATAKA STATE,

(full name and officer seal of the District Collector)

8



ಜಲ್ಲಾಧಿಕಾಲಿ ಹಾಗೂ ಜಲ್ಲಾ ದಂಡಾಧಿಕಾಲಿಗಳ ಕಾರ್ಯಾಲಯ, ಚಿಕ್ಕಮಗಳೂರು – 577101. ಚಿಕ್ಕಮಗಳೂರು ಜಿಲ್ಲೆ. ಕರ್ನಾಟಕ. OFFICE OF THE DEPUTY COMMISSIONER AND DISTRICT MAGISTRATE, Chikkamagaluru – 577101, Chikkamagaluru District, Karnataka.

Tel. 08262-230401(0), 230402(R), 231499(ADC), 235262(Rev-Ser), Email: deo.cmagalur@gmail.com/dcckmlr@gmail.com

Annexure - II FORM - II (for projects other than linear projects)

No. DCCKM-REVOLNRP(FRA)/1/2023

Dated: 28-05-2024

TO WHOMSOEVER IT, MAY CONCERN

In compliance of the Rule 6(3)(e) of the Forest (Conservation) Rules, 2003 [as amended vide the Forest (Conservation) Amendent Rules 2014; Forest (Conservation) second Amendment Rules 2014; and Forest (Conservation) Amendment Rules 2016] it is certified that in Bhairapura village Sy.no.37, 69.22 Acres (28.15 hectares) of forest land proposed to be diverted in favor of Registrar Kuvempu University, Jnana sahyadri Shankaraghatta, Shimoga District (name of user agency) for Development of University Campus for Academic Activities (purpose for diversion of forest land) in the chikkamagaluru district falls within the jurisdiction of Bhairapura Village in Narasimharajapura tehsil. It is further certified that:

- a) The complete process of identification and settlement of rights under the FRA has been carried out for the entire Bhairapura village Sy.no.37, 69.22 Acres (28.15 hectares) of forest area proposed for diversion. The certified letter from Project Coordinator, Integrated Tribal Development Project, chikkamagaluru is enclosed. Any how this letter of Project Coordinator, ITDP Chikkamagaluru at its last para makes it very clear that there are no applications for claiming the rights, the question of placing before the sub division level committee does not arise. Hence annexures are not enclosed as they are not applicable.
- b) The diversion of forest land for facilities managed by the Government as required under section 3(2) of the FRA have been completed and the Gram Sabhas Have given their consent to it:
- c) The proposal does not involve recognized rights of primitive Tribal Groups and Pre-agricultural communities.

Encl: As above.

Signed by
Meena Nagaraj C N

Date: 09-06-2024 14:23:05
(Meena Nagaraj C N, I.A.S.,)

Deputy Commissioner,
Chikkamagaluru District,
Chikkamagaluru.