# EDS REPLY DATED 06.12.2021, NHAI, PIU, HANUMANGARH

### PROPOSAL NUMBER: FP/RJ/ROAD/37034/2018

Construction of 4/6 lane road from Choutala in Sirsa district in the state of Haryana to Rasiser in Bikaner district in the state of Rajasthan from CH(-0.300) km to 252.500 km. This is a part of Amritsar to Kandla Express Way under Bharatmala Pariyojana.

Sir,

Point wise compliance report is uploaded as per requirement and reply to EDS is as given below.

SI.	Comment/EDS	Reply
1	Undertakings for all the conditions should be given separately	Undertakings for each division is given separately as detailed below:
		<b>1.Bikaner division:</b> Starts from pg. no.14, separate point wise undertaking is given from <b>pg. 20 to pg. 47</b> . And also from <b>pg. 53 to pg. 80</b> . Compliance report on Stamp paper is given on page 81-85.
		2.Sri Ganganagar division: Starts from pg. no.86, separate point wise undertaking is given from <b>pg. 98 to pg. 126</b> . Compliance report on Stamp paper is given on page 127-131.
		<b>3.Hanumangarh division:</b> Starts from pg. no.132, separate point wise undertaking is given from <b>pg. 144 to pg. 172</b> . Compliance report on Stamp paper is given on page 173-176.
2	FRA is not uploaded.	<ol> <li>FRA for Bikaner Division is given on page 217.</li> <li>FRA for Sri Ganganagar Division is given on page 219.</li> <li>FRA for Hanumangarh Division is given on page 218.</li> </ol>



भारतीय राष्ट्रीय राजमार्ग प्राधिकरण (सड़क परिवहन और राजमार्ग मंत्रालय, भारत सरकार) परियोजना कार्यान्वयन इकाई, हनुमानगढ 191, कोर्ट रोड, नजदीक सिटी पुलिस स्टेशन, हनुमानगढ जंक्शन- 335512 National Highways Authority of India

(Ministry of Road Transport & Highways, Govt. Of India) Project Implementation Unit, Hanumangarh 191, Court Road, Near City Police Station, Hanumangarh Junction,- 335512

에代RIUI/15021/1/2018/Forest(A|/SR)/2585





दिनांकः 10.11.2021

उप वन संरक्षक,	उप वन संरक्षक	उप वन संरक्षक
बीकानेर	हनुमानगढ	श्रीगंगानगर

विश्वयः भारतमाला परियोजना (लौट--4/पैकेज--5) के अन्तर्गत इकॉनोमिक कॉरिडोर अमृतसर–कांडला परियोजना के राष्ट्रीय राजमार्ग संख्या 754K के संगरिया (जिला हनुमानगढ़) से रासिसर (जिला बीकानेर) खण्ड तक छः लेन का बनाने आदि कार्य के अन्तर्गतः कैमपा राशि (Ad-HOC-CAMPA) जगा करवाने के संबंध में।

संदर्भः [1] Forest Diversion Proposal No. FP/RJ/ROAD/37034/2019

- [2] पर्यावरण, वन एवं जलवायु परिवर्तन मंत्रालय, क्षेत्रीय कार्यालय (मध्य) लखनज का पत्र क्रमांक 854 दिनांक 02.09.2020
- [3] कार्यालय उप वन संरक्षक, श्रीगंगानगर का पत्र क्रमांक 4939 दिनांक 12:10.2021 |
- [4] कार्यालय उप वन संरक्षक,बीकानेर का पत्र क्रमांक 8379 दिनांक 05.10.2021।
- [5] कार्यालय उप वन संरक्षक,हनुमानगढ का पत्र क्रमांक 6813 दिनांक 04.10.2021।
- [6] कार्यालय उप वन संरक्षक,हनुमानगढ का पत्र क्रमांक 6868 दिनांक 05.10.2021 |
- [7] NEFT/RTGS Challan for Ad-HOC-CAMPA dated 18-10-2021 amounting to Rs. 22,04,936/-

महोदय,

उपरोक्त विषयान्तर्गत न्यूनतम श्रमिक दर 225रु से बढाकर 252रु होने के कारण कार्यालय उप वन संरक्षक, श्रीगंगानगर का पत्र क्रमांक 4939 दिनांक 12.10.2021, कार्यालय उप वन संरक्षक, बीकानेर का पत्र क्रमांक 8379 दिनांक 05.10.2021 तथा कार्यालय उप वन संरक्षक,हनुमानगढ का पत्र क्रमांक 6813 दिनांक 04.10. 2021 व 6868 दिनांक 05.10.2021 द्वारा कुल राशि 22,04,936 / – ऑनलाइन चालान के माध्यम से कैम्पा फण्ड में जमा करवाने बाबत् निवेदन किया गया था। निग्न विवरण अनुसार आप द्वारा चाही गई धनराशि कैमपा (Ad-HCC:-CAMPA) फंड के सुसंगत खाते में जमा करवा दी गई है :=

क्र.स.	विवरण	कैमपा राशि	भाराराप्रा द्वारा जग	ना करवाई राशि का विवरण
1	उप वन संरक्षक, बीकानेर	13,82,759 /	Beneficiary Name	Rajasthan CAMPA
•	उप वन संरक्षक, श्रीगंगानगर	7.05.747 /	IFSC Code	UBIN0903710
2	उप वन सरक्षक, आगगानगर	7,35,717 / -	Pay to Account No	150856137034930
3	उप वन संरक्षक,हनुमानगढ	86,460 /	Challan Amount	22,04,936/-
	¥	00.04.000	UTR No.	P300210134617418 dated 27.10.2021
	कुल राशि	22,04,936	BANK	CANARA Bank

उपरोक्त सूचनार्थ व आगामी आवश्यक कार्यवाही हेतु प्रेषित है।

संलग्नः उपरोक्तानुसार।

भवदीय Director देशक PIU-Hanumangarh

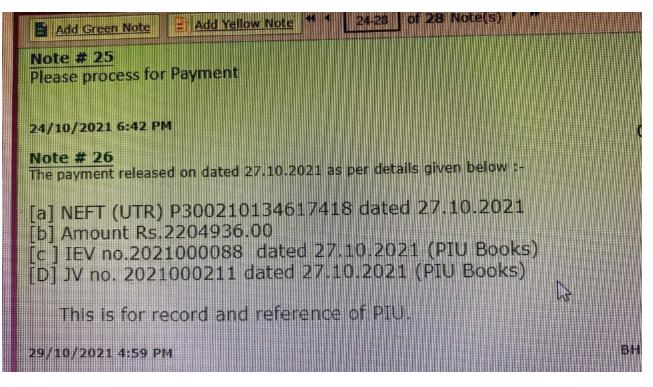
### प्रतिलिपि निम्न को सूचनार्थ प्रेषितः—

- मुख्य महाप्रबन्धक (तक) एवं क्षेत्रीय अधिकारी, भाराराप्रा क्षेत्रीय कार्यालय जयपुर।
- [2] 🐘 अति. प्रधान मुख्य वन संरक्षक, वन सुरक्षा एवं नोडल अधिकारी, एफ.सी.ए. राजस्थान जयपुर।
- [3] संभागीय मुख्य वन संरक्षक, बीकानेर।
- [4] M/s. Chaitanya Projects Consultancy Pvt. Ltd. : For necessary co-ordination.

My Account - My Pr	oposais Environmen	🐐 My Account 🔸 My Proposals Environment Clearance 🔸 Only CRZ Clearance		oposals Forest Cle	Ardnce + My I	<ul> <li>My Proposals Forest Clearance          <ul> <li>My Proposals Forest Clearance              <li>Help •</li> </li></ul> </li> </ul>	clearance +	+eip •			8:39:09 AM
											10
ino. Proposal Detail	Application_No	Application No (New)	Date of IN-PRINCIPLE	Amount to be Paid/Amount Paid (in Rs.)	1/Amount Paid (i	n Rs.)		Payment Status	Payment Detail		Demand Letter
PP/RJ/ROAD/37034/2015 Construction of 4/6 lane road from Choudala in Sirea district in the state of Maryana to Raseer in Bilaner district in the state of Rajasthan from CH:0.300 lum to 252.500 km This is a part of Amritsar to Kandla Express Way under Biarafmala Parivoiana.	R0AP370342018930	0667607613	02 Sep 2020	CA: PCA: Safety Zane: IRPN: Other Charges2 : Other Charges2 : Total :	2204936/-; 01; 01; 01- 01- 2204936/-	Addl CA : CAT : Addl PA : Other Charges :	0'. 0'. 0'.	Paid	Fund Demand Verified by Nodal Officer On Bank Name Node of Payment Challan Generated On Transaction Date	118 Oct 2021 Union Bank Of India INEFT/RTGS (Challan) 118 Oct 2021 127 Oct 2021	Demand Letter Generated Challan
PP/RU/ROAD/37034/2016 Construction of 4/6 lane road from Choutals in Sires district in the state of Hanyana to Bisarer In Bilaner district in the state of Rajasttan from CH(-0.300) km to 252,500 km This is a periodian to Kandla Express Viay under Bharatmala Parivoina.	RDAD3703420184444	6137034444	02 5ep 2020	CA: PCA: Safety Zone: I(PV: Charges1 : Other Charges2 : Other Charges2 : Total :	-1601728 -10 -10 -10 -10 -10 -10 -10 -10 -10 -10	Addl CA : CAT : Addl PA : Other Charges :	0,- 0,- 0,-	ped 🔊	Fund Demand Verified by Nodal Officer On Bank Name Node of Payment Challan Generated On Transaction Date	(23 Jan 2021 Corporation Bank (NEFT/RTGS (Chailian) (23 Jan 2021 (25 Jan 2021	Demand Latter Generated Challan
Fp/RJ/R.O.4D/37034/2018 Fp/RJ/R.O.4D/37034/2018 Construction of 4/6 lane road from Choutala in Sires district in the state of Hayana to Resear in Bikaret district in the state of fagasthan from CH(-0.300) km to 252.500 km This is a part of Amritaar to Kandla Express Way under Bharatmala Paryojana.	K0AD370342018433	£E##E0/EE9	02 Sep 2020	CA: PCA: Safety Zone: INPV: Other Charges1 : Other Charges2 : Total : Total :	17447895/- , 0/- , 2.7892148/ , 0/- 0/- 45340043/ ,	Addl CA : CAT : Addl PA : Other Charges :	8 8 8	Paid	Fund Demand Verified by Nodal Officer On Bank Name Hode of Payment Challan Generated On Transaction Date	x05 Oct 2020 Corporation Bank MEFT/RTGS (Challan) x05 Oct 2020 x08 Oct 2020	Demand Letter Generated Challen

#### CAMPA AND NPV PAYMENT CONFIRMATION ON PARIVESH

#### NEFT PAYMENT CONFIRMATION BANK



AGE	NCY COPY			
NEFT / RTGS CHAL	LAN for Ad-HOC CAMPA			
Date : 18-10-2021				
Agency Name.	NATIONAL HIGHWAYS AUTHORITY OF INDIA PIU HANUMANGARH			
Application No.	6137034930			
State Code.	RJ			
Address.	191, Court Road Near City Police Station, Hanumanagrh JunctionHanumangarh			
Amount(in Rs)	2204936/-			
NEFT/RTGS to be made as per following details;				
Beneficiary Name:	RAJASTHAN CAMPA			
Pay to Account No.	CAMPARJ6137034930			
Bank Name & Union Bank of India Branch Address: Address : 52, Sunder Nagar New Delhi, Pin 110003				
IFSC Code:	UBIN0534498			
This Challan is strictl     payment to CAMPA b	y to be used for making y NEFT/RTGS only			

	BANK COPY					
NEFT / RTGS CHA	ALLAN for Ad-HOC CAMPA					
Date : 18-10-2021						
Agency Name.	NATIONAL HIGHWAYS AUTHORITY OF INDIA PIU HANUMANGARH					
Application No.	6137034930					
State Code.	RJ					
Address:	191, Court Road Near City Police Station, Hanumanagrh Junction Hanumangarh					
	-					
Amount(in Rs)	2204936/-					
Amount in Words :Twent Hundred and Thirty-Six Ru	y-Two Lakh Four Thousand Nine					
Amount in Words :Twent Hundred and Thirty-Six Ru NEFT/RTGS to be	y-Two Lakh Four Thousand Nine press Only					
Amount in Words :Twent Hundred and Thirty-Six Ru NEFT/RTGS to be details;	y-Two Lakh Four Thousand Nine ipees Only made as per following					
Amount in Words :Twent Hundred and Thirty-Six Ru NEFT/RTGS to be details; Beneficiary Name:	P-Two Lakh Four Thousand Nine upees Only made as per following RAJASTHAN CAMPA					

 This Challan is strictly to be used for making payment to CAMPA by NEFT/RTGS only

After making successful payment, User Agencies may send a line of confirmation through Email: ubicampa@unionbankofindia.com



भारतीय राष्ट्रीय राजमार्ग प्राधिकरण (सड्क परिवहन और राजमार्ग मंत्रालय, भारत सरकार) परियोजना कार्यान्वयन इकाई, हनुमानगढ 191, कोर्ट रोड, नजदीक सिटी पुलिस स्टेशन, हनुमानगढ जंक्शन- 335512 National Highways Authority of India

(Ministry of Road Transport & Highways, Govt. Of India) Project Implementation Unit, Hanumangarh 191, Court Road, Near City Police Station, Hanumangarh Junction,- 335512 दूरभाष / Phone : 01552-260069 ई-मेल/ E-mail : piuhanumangarh@nhai.org piuhanuman@gmail.com



दिनांक: 10.11.2021

भवदीय

भामपरियोजनां सिदेशक NHAI, PUU-Hanumangarh

नेदेशक∕Project Director

भाराप्रा/15021/1/2018/Forest(AJ/SR)/2582

### उप वन संरक्षक, श्रीगंगानगर।

विषयः भारतमाला परियोजना (लौट-4/पैकेज-5) के अन्तर्गत इकॉनोमिक कॉरिडोर अमृतसर-कांडला परियोजना के राष्ट्रीय राजमार्ग संख्या 754K के संगरिया (जिला इनुमानगढ़) से रासिसर (जिला बीकानेर) खण्ड तक छः लेन का बनाने आदि कार्य के अन्तर्गतः डिमाण्ड राशि जमा करवाने के संबंध में (Forest Proposal No. FP/RJ/ROAD/37034/2019)।

संदर्भः आपका पत्र क्रमांक 4939 दिनांक 12.10.2021 |

महोदय,


उपरोक्त विषयान्तर्गत संदर्भित पत्र के क्रम में पिल्लर निर्माण अन्तर राशि रुपये 34,133 / – जरिये CANARA Bank, Demand Draft No 022708 दिनोंक 26.10.2021 (Deputy conservator of forest, Sriganganagar), इस पत्र के साथ संलग्न है।

सूचनार्थ व आवश्यक कार्यवाही हेतु प्रेषित है।

संलग्नः Original DD.

प्रतिलिपि निम्न को सूचनार्थ प्रेषित है:--

- [1] अति. प्रधान मुख्य वन संरक्षक, वन सुरक्षा एवं नोडल अधिकारी, एफ.सी.ए. राजस्थान जयपुर।
- [2] संभागीय गुख्य वन संरक्षक, बीकानेर।



### कार्यालय उप वन रारक्षक, श्रीगंगानगर

(Email ID def gan forest@rajasthan gov in & def raj sgnr@gmail.com क्रमॉक — एफ()खनस / सर्वे / 2021–22 / (, १,९) Phone & Fax No. 0154-2472336) 14-110 - 19 - 10 - 10 -

निमित्त.

पोजेक्ट डायरेक्टर कम जीएम(टी) नेशनल हाईवे ऑक्टेरिटी ऑफ इण्डिया 191, कोर्ट रोड नजदीक पुलिस स्टेशन हनुमानगढ़।

filter — Diversion of 63.6807 ha Of forest land in favour of National Highways Authority of India, Piti Hammangarh for construction of approach road for construction of 4/6 lane road from Choutala in Sicce District in the the state of Harvana to Rasisterin Bikaner District in the state of Rajasthan from CH(-0.300) km to 252.500 km this is a part of Amritsar to Kandia Express way under Bharatmala Pariyojana Proposal No. (FP/RJ/ROAD/37034/2018)

महोदय.

िपसीको विभयानगर्य लेख है कि भारत सरकार पर्यायरण यस एव उटलवर्थ्य अधिवसीन मनानय सेनीय जारोलय लखनक के प्रताक हथी (पाल) (06 / 25 / 2020 / एफ सी / 354 दिनड़ प्रदेश) 2020 द्वारा बन भूमि के प्रत्यावनन सेतृ संशों सेद्वानितक स्वीकृति प्रयान की है। प्रकारण में श्वतिपूर्ति दुसरोपण ही सीर्थ प्रसोगी वी.एस भार यह 225 / रू वे अनुसार जमा करवायी गयी है। सम्प्रतिय मुख्या वन संशोध दीमानर यो पंजार 7496-7525 दिसाक 10.9.2021 दास वर्तमान में नयी दी एस आप दल 252 - रू दोने के बतरण निम्नानसार प्रत्यर पश्चि जमा करवायी जानी प्रसायित है –

श्रीदानितक स्वीकृति के बिन्दू संठ 3 में प्रयोकता अभिकरण द्वारा वन विमान के पक्ष में सांतपूर्व उतालेपान पर्य तह यहां पर्य प्रदालपान तनु आवस्याक धनसायि 6131513/- जेम्पा नई दिल्ली में पुतनी वीएम आप दर 225/- रू के बाबुदान जमा करवायी गयी है। वर्तमान में नादी बीएम आप दर 282/- रू आन् होने के कारण होतिहि प्रधायण एवं 16 वर्षा तक रखरखाय हेनु आवस्यक चनमामि साह 7250/- बनदी है। आत आपन होति 6667250 - 6131513 = 735717/- तल्काल ई-बालाम द्राप्य देम्पा मद नई दिल्ली में जीन ठाईन जमा वर्थवान मूल स्वीद सहित पालना रिपोर्ट तत्काल भिजयाये जांत द्वारण में जाननी सार्यकार की जा संव 1

विहलर विभाग की राशि 202007 /- क पुरानी वी एस आर 22 25 - के के अनुसार जमा करवादी भंडी हैं। वांभान में नदी दीएक आर पर 252 /- के लागू होने के करण विल्ला विभाग की राशि 252720 / - क बनते हैं। आत अन्तर शोग उत्तर20 - 282587 - 24555 के जो कार्यालय अब क संरक्षक औरांगांगार के नाम से जमा कराते साथि प्रकरण में आगाल के किंदनी की जी स्वांग

Long of Colored

क्रमांक - सम्/

प्रतितिहोच निर्मानिस्ति की सुकानाचे एवं आवृष्टांक कार्यतांनी हेए फेल्स है 1. श्रीमान् अति प्रधान मुख्य पन ताउला, का सुकान एवं ना दन प्रतिकती पर तो है स्वरण्डल स्वरू 2. श्रीमान् समामीय मुख्य पन संव्याल श्रीकानेता



भारतीय राष्ट्रीय राजमार्ग प्राधिकरण (सडक परिवहन और राजमार्ग मंत्रालय, भारत सरकार) परियोजना कार्यान्वयन इकाई, हनुमानगढ़ 191, कोर्ट रोड, नजदीक सिटी पुलिस स्टेशन, हनुमानगढ़ जंक्शन- 335512 National Highways Authority of India (Ministry of Road Transport & Highways, Govt. Of India)

60

Project Implementation Unit, Hanumangarh 191, Court Road, Near City Police Station, Hanumangarh Junction,- 335512

भाराराप्रा/15021/1/2018/Forest(AJ/SR)/2583

### दूरभाष / Phone : 01552-260069 ई-मेल/ E-mail : piuhanumangarh@nhai.org piuhanuman@gmail.com



भारतमाला प्रगति के पथ पर अग्रसर

दिनांकः 10.11.2021

### उप वन संरक्षक, हनुमानगढ।

विषयः भारतमाला परियोजना (लौट–4/पैकेज–5) के अन्तर्गत इकॉनोमिक कॉरिडोर अमृतसर–कांडला परियोजना के राष्ट्रीय राजमार्ग संख्या 754K के संगरिया (जिला हनुमानगढ़) से रासिसर (जिला बीकानेर) खण्ड तक छः लेन का बनाने आदि कार्य के अन्तर्गतः डिमाण्ड राशि जमा करवाने के संबंध में (Forest Proposal No. FP/RJ/ROAD/37034/2019)।

संदर्भः आपका पत्र क्रमांक 6868 दिनांक 05.10.2021।

महोदय,

उपरोक्त विषयान्तर्गत संदर्भित पत्र के क्रम में राशि रुपये 1,12,571 / – जरिये CANARA Bank, Demand Draft No 022709 दिनॉक 26.10.2021 (Deputy conservator of forest, Hanumangarh), इस पत्र के साथ संलग्न है।


सूचनार्थ व आवश्यक कार्यवाही हेतु प्रेषित है।

संलग्नः Original DD.

nd शास / Project Director भारपरियोजना निर्देशक NHAL PIU Hanumangarh

# प्रतिलिपि निम्न को सूचनार्थ प्रेषित है:---

- [1] अति. प्रधान मुख्य वन संरक्षक, वन सुरक्षा एवं नोडल अधिकारी, एफ.सी.ए. राजस्थान जयपुर।
- [2] संभागीय मुख्य वन संरक्षक, बीकानेर।



### Pg009

कार्यालय उप वन संरक्षक, हनुमानगढ़ क्रमांक : एफ( ) उवस / सर्वे / 2021-22 / 6868

विनाक : ७/१०

परियोजना निदेशक भारतीय राष्ट्रीय राजमार्ग प्राधिकरण 191, कोर्ट रोड, नियर सिटी पोलिस स्टेशन हन्मनगढ

विषय :-- Diversion of 63.6807 Ha. of forest land in favour of National Highways Authority of India PIU Hanumangarh for construction of approach road for construction of 4/6 lane road from Choutala in Sirsa district in state of Haryana to Rasisar in Bikaner district in the state of Rajasthan from CH(0.300) km to 252.500 km, this a part of Amritsar to Kandla express way under Bharatmala Pariyojna Proposal No. FP/RJ/ROAD/37034/2019

महोदय,

उपरोक्त विषयान्तर्गत लेख है कि राज्य सरकार के परिपन्न क्रमांक प.1(4)दन/96/ पार्ट दिनांक 02.09.2006 के निर्देशों के अनुसार भारतमाला परियोजना में उपयोग में ली गई गैर वन भूमि की दुगनी गैर वन भूमि पर क्षतिपूर्ति वृक्षारोपण की राशि 938094 रू (नौ लाख अडतीस हजार सात चौरानवे रूपये मात्र) 0406-01-0101-800-(06) मद में जमा करवाई गई है। वर्तमान में राज्य रारकार द्वारा न्यूनतम श्रमिक दर 225 से बढाकर 252 रू की जा चुकी है। अतः अमिक दर बढने के कारण आप द्वारा जमा करवाई गई राशि 938094 रू की 12 प्रतिशत की दर से 112571 रू खक्त भद में जमा करवाकर प्राप्ति रसीद इस कार्यालय में प्रस्तुत करे ताकि आगमी कार्यवाही की जा सके।

> 20 (करण सिंह) उप वन संरक्षक हनुमानगढ



E.\Forest 2021-22\Serve (Amin) Sec\General Letter.coc "एक ही माँ की है संतान, बेटा-बेटी एक समान"



एवच्छ भारत एस कहर स्वक्रा की ओ भारतीय राष्ट्रीय राजमार्ग प्राधिकरण (सड्क परिवहन और राजमार्ग मंत्रालय, भारत सरकार) परियोजना कार्यान्ययन इकाई, हनुमानगढ़ 191, कोर्ट रोड, नजदीक सिटी पुलिस स्टेशन, हनुमानगढ़ जंक्शन- 335512 National Highways Authority of India (Ministry of Road Transport & Highways, Govt. Of India) Project Implementation Unit, Hanumangarh 191, Court Road, Near City Police Station, Hanumangarh Junction,- 335512 दूरभाष / Phone : 01552-260069 ई-मेल/ E-mail : piuhanumangarh@nhai.org piuhanuman@gmail.com



Date: 19.08.2021

NHAI/15021/1/2018/Forest/AJ-SR/2331

The Additional Principal Chief Conservator of Forest APCCF, Nodal Officer FCA, Rajasthan Forest Department, Aranya Bhawan, Mahatma Gandhi Road, Jhalana Institutional Area, Jawahar Nagar, Jaipur, Rajasthan 302004

- Sub: Construction of 4/6 lane road from Choutala in Sirsa district in the state of Haryana to Rasiser in Bikaner district in the state of Rajasthan from CH-0.000 km to 250.583 km. This is a part of Amritsar to Kandla Express Way under Bharatmala Pariyojana.
- **Reg**: Forest proposal number: FP/RJ/ROAD/37034/2019: Diversion of 63.6807 ha RF/PF area in Rajasthan state. **Stage-I Compliance report - resubmission**
- **Ref:** 1. Stage -I clearance letter by REC MoEFCC-Lucknow, received vide letter no. 8B/Raj/06/25/2020/FC/854 dated 02.09.2020.
  - 2. Online uploading of the compliance report by NHAI on 21.12.2020. vide letter no.NHAI/15021/1/2018/FOREST/AJ-SR/1398 dated 03.11.2020.
  - 3. CCF forwarding the complete compliance report of all the 3 DCF's vide letter no.F12(273)Survey/Samuvas-Bika/2020-21/1288 dated 12.02.2021
  - . 4. APCCF Nodal Officer Jaipur vide their letter no 933-36 dated 15.03.2021 regarding submission of No Violation Certificate and compliance report.
    - 5. On line compliance report reverted back by Nodal Officer Jaipur to User Agency, NHAI on 17.06.2021.
    - 6. Meeting at NHAI R.O. Jaipur on 12.08.2021 with Joint Advisor Plantation NHAI and telephonic discussion on the said subject with ACF, FCA, Jaipur Forest Head Office regarding uploading of the complete compliance report.

Sir,

With reference to the above subject and referred letters. This is to submit that the compliance report for the Stage-I forest clearance obtained for the said project was received vide MoEFCC, Regional Office Lucknow, document file number 8B/RAJ/06/25/2020/FC/854 dated 02.09.2020 and was uploaded by NHAI on 21.12.2020 on PARIVESH portal.

CCF Bikaner had forwarded the complete compliance report of all the 3 DCF's (Bikaner, Sriganganagar and Hanumangarh) vide their office letter no.F12(273)Survey/Samuvas-Bika/2020-21/1288 dated 12.02.2021.

Your office vide letter no 933-36 dated 15.03.2021 had asked CCF Bikaner regarding submission of No Violation Certificate and complete compliance report.

Jv

Cont.Page-2

#### NHAI/15021/1/2018/Forest/AJ-SR/2331

In this regard, it is to bring to your kind notice that DCF Sriganganagr, Hanumangrh and Bikaner have all submitted their compliance reports. No Violation Certificates by DCF Sriganganagr, Hanumangrh are submitted herewith. DCF Bikaner has mentioned in Pt.22 of Stage-I compliance report that no work has been executed in violation of Forest Conservation Act, 1980.

Further the revised online submission of the compliance report is being done on the PARIVESH portal.

You are therefore requested to kindly accept our revised compliance report and process for granting us the Stage-II permissions at the earliest, as this project is of National importance.

Thanking You,

Yours Faithfully, Project Director

Copy to: for information please:

1. Chief Conservator of Forests, Bikaner

2. DCF Bikaner, Sriganganagar and Hanumangarh

Copy also to: The CGM(T)/RO, NHAI RO Jaipur.

-2-

Date: 19.08.2021

# CONTENTS

- 1. DCF BIKANER, SRIGANGANAGAR AND HANUMANGARH COMPLIANCE REPORTS.
- 2. NHAI COMPLIANCE REPORT AND UNDERTAKINGS ON LETTER HEAD DULY SIGNED BY ALL THE DCF'S
- 3. NHAI COMPLIANCE REPORT ON STAMP PAPER
- 4. COMMON ANNEXURES FOR STAGE-I COMPLIANCE AT THE END OF THE COMBINED REPORT OF ALL DCF'S

BIKANER DCF COMPLIANCE REPORT

# कार्यालय उप वन संरक्षक, बीकानेर

बिङनोई धर्मशाला के सामने पब्लिक पार्क, बीकानेर Email-def.bknr.forest@rajasthan.gov.in टेलि. नं-01512544951 निमित्त,

संभागीय मुख्य वन संरक्षक,

- विषय :- Diversion of 63.6807 Ha. of forest land in favour of National Highway Authority of India PIU Hanumangarh for Construction of Aapproach road for Construction of 4/6 Lane road from Choutala in Sirsa District in the State of Haryana to Rasisar in Bikaner in the state of Rajasthan from CH (0.300) km to 252.500 km this is part of Amritsar to Kandla express way under Bhartmala priyojana [Proposol No. FP/RJ/ROAD/37034/2019].
- संदर्भ :-भारत सरकार, पर्यावरण, वन एवं जलवायु परिवर्तन मंत्रालय क्षेत्रीय कार्यालय (मध्य) लखनऊ के पत्र श 8वी/राज/06/25/2020/एफ.सी./859 दिनांक 02.09.2020 एंव प्रधान मुख्य वन संरक्षक (HoFF) राजरथान. जयपुर के पत्र सं0 एफ 14 ()2019/संयुक्त रोड़/ एफसीए/प्रमुवसं/2775-78 दिनांक 29.09.20

महोदय.

उपरोक्त विषयान्तर्गत निवेदन है कि भारत सरकार, पर्यावरण, वन एवं जलवायु परिवर्तन मंत्रालय क्षेत्रीय कार्यालय (मध्य) लखनऊ के पत्र सं. 8बी/राज/06/25/2020/एफ.सी./859 दिनांक 02.09.2020 एंव प्रधान मुख्य वन संरक्षक (HoFF) राजरथान, जयपुर के पत्र सं० एफ 14 ( )2019/संयुक्त रोड़/ एफसीए/प्रमुक्सं/2775-78 दिनांक 29.09.20 की पालना में Diversion of 63.6807 Ha. of forest land in favour of National Highway Authority of India PIU Hanumangarh for Construction of Aapproach road for Construction of 4/6 Lane road from Choutala in Sirsa District in the State of Haryana to Rasisar in Bikaner in the state of Rajasthan from CH (0.300) km to 252.500 km this is part of Amritsar to Kandla express way under Bhartmala priyojana [Proposol No. FP/RJ/ROAD/37034/2019] में 4/6 लेन रोड चौटाला से रासीसर ग्रीन फिल्ड हाईवे के निमाणे में वन मण्डल की वन भूमि 39.9826 हैक्टर हेतु वन भूमि प्रत्यावर्तन प्रकरण में यूजर ऐजेंसी द्वारा सैद्धांतिक स्वीकृति की बिन्दूवार पालना निम्नानुसार कर दी है जिसकी प्रति आवश्यक कार्यवाही हेत् संलग्न प्रेषित है:-

शर्त	पालना रिपोर्ट
Legal status of the forest land shall remain unchanged.	Legal status of the forest land shall remain unchanged. Th User agency is agreed upon. The Certificate of undertaking is enclosed here with.
Compensatory afforestation shall be taken up by the Forest Department over 127.5152 ha degraded forest land (Compartment/Khasra No. 1 Village Chak 329.700 RD & 244 RD. Tehsil Lunkaransar, District-Bikaner). (Compartment/Khasra No. 1. Village SonariMeghsinghpura. Tehsil Nohar, District Hanumangarh). (Compartment/Khasra No. 3PPN, Village 3PPN, Tehsil Suratgarh, District- Sriganganagar) at the cost of the user agency. As far as possible, a mixture of local indigenous species shall be planted and monoculture of any species may be avoided.	Compensatory afforestation shall be taken up by the Fores Department over 79.9652 ha degraded forest hand (Compartment/Khasra No. 1 Village Chak 329,700 400 & 244 RD, Tchsil Lunkaransar, District-Bikaner) at the cost of user agency. As far as possible, a mixture of loca indigenous species shall be planted and monoculture of any species may be avoided. The User agency agreed upon. The Certificate of undertaking is enclosed here with.
The cost of compensatory afforestation at the prevailing wage rate as per compensatory afforestation scheme and the cost of survey, demarcation and erection of permanent pillars if required on the CA land shall be deposited in advance with the Forest Department by the project authority. The CA will be maintained for 10 years. The scheme may include appropriate provision for anticipated cost increase for works scheduled for subsequent years.	The cost of CA amounting to Rs. 1.09.41.638/- has beer deposited to CAMPA fund vide UTR No P28220000878430 dated 08-10-2020 E-CHALLAN 6137034433 dated 05-10-2020 (Receipt enclosed), and difference amount of Rs. 5.81.347/- has been deposited vide UTR No. P02510084350531 dated 25-01-2021. The cost of permanent pillers amount deposited 75.000/- in 121 No. 327965 Dated 06.10.2020 in this office. The Certificate of undertaking is enclosed here with.
The State Government shall charge the Net Present Value (NPV) for the 63.6807 ha. forest area to be diverted under this proposal from the user agency as per the orders of the Hon'ble Supreme Court of India dated: 30/10/2002, 01/08/2003, 28/03/2008, 24/04/2008 and 09/05/2008 in IA No. 566 in WP (C) No. 202/1995 and as per the guidelines issued by the Ministry vide letters No. 5-1/1998-FC (Pt.II) dated: 18.09.2003, as well as letter No. 5-2/2006-FC dated: 03/10/2006 and 5- 3/2007-FC dated: 05/02/2009 in this regard.	The cost of NPV amounting to Rs.1.75.12.379/- has been deposited to CAMPA fund vide UFR No. P282200000878430 dated 08-10-2020 F-CHALLAN 6137034433 dated 05-10-2020 (Receipt enclosed).
	Legal status of the forest land shall remain unchanged. Compensatory afforestation shall be taken up by the Forest Department over 127.5152 ha degraded forest land (Compartment/Khasra No. 1 Village Chak 325.700 RD & 244 RD. Tehsil Lunkaransar, District-Bikaner). (Compartment/Khasra No. 1. Village SonariMeghsinghpura. Tehsil Nohar, District- Hanumangarh). (Compartment/Khasra No. 3PPN. Village 3PPN. Tehsil Suratgarh. District- Sriganganagar) at the cost of the user agency. As far as possible, a mixture of local indigenous species shall be planted and monoculture of any species may be avoided. The cost of compensatory afforestation at the prevailing wage rate as per compensatory afforestation scheme and the cost of survey, demarcation and erection of permanent pillars if required on the CA land shall be deposited in advance with the Forest Department by the project authority. The CA will be maintained for 10 years. The scheme may include appropriate provision for anticipated cost increase for works scheduled for subsequent years. The State Government shall charge the Net Present Value (NPV) for the 63.6807 ha. forest area to be diverted under this proposal from the user agency as per the orders of the Hon'ble Supreme Court of India dated: 30/10/2002, 01/08/2003, 28/03/2008, 24/04/2908 and 09/05/2008 in IA No. 566 in WP (C) No. 202/1995 and as per the guidelines issued by the Ministry vide letters No. 5-1/1998-FC (Pt.II) dated: 18.09.2003, as well as letter No. 5-2/2006-FC dated: 03/10/2006, and 5-

On Line Proposal No. - Proposal No. FP/RI/ROAD/37034/2019.

Scanned with CamScanner

11       Speed regulating signage will be erected along the road at regular intervals in the Protected Areas/Forest Areas.       The User agency agreed up undertaking is enclosed here with undertaking is enclosed here with the user agency shall provide suitable under/over pass of CWLW/NBWL/FAC/REC.         13       User Agency shall obtain Environmental Clearance as per the provisions of the Environmental Clearance as In Compliance, EC received and	ict collector. (Copy enclosed)
12       The user agency shall provide suitable under/over pass in Protected Area/Forest Area as per recommendations       The User In Compliance as per n of CWLW/NBWL/FAC/REC.         13       User Agency shall obtain Environmental Clearance as per the provisions of the Environmental Clearance as       In Compliance, EC received and	ency agreed upon The Costiliants of
13 User Agency shall obtain Environmental Clearance as In Compliance, EC received and per the provisions of the Environmental (Protection)	npliance as per norms if required.
14         The layout plan of the proposal shall not be changed         The User agency agreed up	lev agreed upon The Court
15 No labour camps shall be established on the forest land. No labour camps shall be established.	crosed here with.
16 Sufficient firewood, preferably the alternate fuel, shall be provided by the user agency to the labourer after purchasing the same from the state forest department or the forest development corporation or any other labol.	shall be established on the forest land
source of alternate fuel.	closed here with.
<ul> <li>Sufficient firewood, preferably the alternate fuel, shall be provided by the user agency to the labourer after purchasing the same from the state forest department or the forest development corporation or any other labout.</li> </ul>	

\\K\My Doc\Survey\Survey 20121 part ii1.docx

1

20	The forest land shall not be used for any purpose other than that specified in the project proposal.	undertaking is onalogal been til
21	The forest land proposed to be diverted shall under no circumstances be transferred to any other agencies, department or person without prior approval of Govt. of India.	The User agency agreed upon. The Certificate of undertaking is enclosed here with.
22	DFO should submit a certificate, certifying that no work has been executed in violation of Forest (Conservation) Act. 1980 in the said proposal.	(Conservation) Act, 1980. An F.I.R. No. 49/43 dated 02.12.2020 under Rajasthan Fore:( Act. 1953 under section 32, 33 and 52 against Daleep S/o. Amar Singh has been lodged for illegal mining under forest area. Offence has been compounded
23	Violation of any of these conditions will amount to violation of Forest (Conservation) Act. 1980 and action would be taken as per the MoEF&CC Guideline F.No. 11-42/2017-FC dated: 29.01.2018.	amounting to Rs. 1.51.000/- and case has been closed. The User agency agreed upon. The Certificate of undertaking is enclosed here with.
24	Before the sanction of this project, user agency must take approval from State Government as per Aravali Notification dated: 07.05.1992	Not Applicable as the project does not pass through any mountainous tracts of the Aravalli hills.
25	The Project Proponent (NHA) must allow free movement of vehicles of the Forest Department on official duty.	In Compliance as per NIIAI/MoRTH guidelines
26	Any other condition that the Ministry of Environment, Forests & Climate Change may stipulate from time to time in the interest of conservation, protection and development of forests & wildlife.	The User agency agreed upon. The Certificate of undertaking is enclosed here with.
27	All the funds received from the user agency under the project shall be transferred/deposited to CAMPA fund only through e-portal (https://parivesh.nic.in).	Funds deposited in CAMPA account as per details Annexure-4
28	The compliance report shall be uploaded on e-portal (https://parivesh.nic.in).	The User agency agreed upon. The Certificate of undertaking is enclosed here with.
	AILER THEFT IN A MARKET AND A MARKET	

भारत सरकार के पत्रांक 7–23/2012/एफसी दि. 24.07.13 से माननीय ग्रीन ट्रिव्यूनल द्वारा दिनांक 07.11.12 को पारित निर्णय की पालना में प्रयोक्ता अभिकरण द्वारा प्रकरण में जारी स्वीकृति को हिन्दी एवं अंग्रेजी में प्रकाशित होने वाले एक–एक समाचार पत्र में अक्षरशः प्रकाशित करवाकर पालना कर दी है। हिन्दी व अंग्रेजी समाचार पत्र की फोटोप्रति संलग्न है। संलग्न:– उपरोक्तानुसार।

उप वन संरक्षक क्रमांक- समसंख्यक (, 1347-प्रतिलिपि प्रिधान मुख्य वन संरक्षक, वन सुरक्षा एवं नोडल अधिकारी, एफसीए राजस्थान जयपुर को सूचनार्थ एवं आवश्यक

(अनीता)

भवदीय द्रि (अनीता)

(अनाता) उप वन संरक्षक वीकानेर

\\K\My Doc\Survey\Survey 20121 part ii1.docx

Scanned with CamScanner

# **PROFORMA**

Project Name : Proposol No. FP/RJ/ROAD/37034/2019

1	Name of Regional Office	1:	पर्यावरण वन एवं जलवायु परिवर्तन मंत्रालय क्षेत्रीय कार्यालय
			(मध्य) लखनऊ, 226024
2	State/Distt/Forest Division to which the		राजस्थान, जिला– वीकानेर
	proposal related		कार्यालय उप वन संरक्षक, बीकानेर
3	Name of User Agency, nature of proposal	:	परियोजना निदेशक राष्ट्रीय राजमार्ग प्राधिकरण कार्यान्वयन, इकाई हनुमानगढ़।
4	Extend of forest areal involved	:	39.9826 हैक्टर
5	Whether original, or extension	:	Original
6	If extension fo lease, please clarify if proposal involves additional forest area, and if so, specify		
7	Date of 1st stage clearance	1:	859/02-09-2020
8	Extent of CAMPA charges, head wise viz		
	(a) Compensatory afforestation	:	1,09,41,638 + 5,81,347 = 1,15,22,985/- (अखरे रूपये एक करोड़ पन्द्रह लाख वाईस हजार नो सौ पिचासी मात्र)
	(b) Additional CA	:	-
	(c) Penal CA	:	
	(d) Catchment Area Treatment		
	(e) Wildlife Management Plan	÷	- 24
	(f) Additional charges of diversion of area falling under notified protected areas	:	_
8	(g) Net Present Value	:	1,75,12,379/- (अखरे रूपये एक करोड़ पिचेतर लाख बारह हजार तीन सौ उनासी मात्र)
	(h) Any other charges/Levies (PI specify)	:	
9	Details Of Bank Draft (Bank, Draft No.	-	DTCC
	Date & Amount), head wise against		RTGS
10	items indicated in paragraph 9 above		
10	Whether deposited by RTGS, if so, the particulars & date of remittance	:	RTGS CHALLAN NO. 6137034433/05-10-2020
	particulars & date of remittance	3	UTR NO P282200000878430/08-10-2020
		*	UTR NO P025210084350531/25-01-2021
1	Bank (Corporation Bank Lodhi	<u>a</u> 1	RTGS CHALLAN NO. 6137034444/23-01-2021
1	Bank (Corporation Bank, Lodhi Complex/ Union Bank of India, Sundar Nagar) in which deposited, with date of deposition	:	कॉर्पोरेशन बैंक लोदी कॉम्पलेक्स ब्रांच ब्लॉक–ा सी.जी.ओ. कॉम्पलेक्स फेज–ा, लोदी रोड, नई दिल्ली। 110003
2	Any other remarks	:	
		20	

Signature of PCF/DFO उप वन संरक्षक

হালিলানাহ

\\K\My Doc\Survey\Survey 20121 part ii1.docx

2

Scanned with CamScanner

Annexure-I

#### FORM-I

#### (for linear projects)

#### Government of Rajasthan

#### Office of the District Collector, Bikaner

No. F.8-1() Revenue/Forest/Diversion/14/5937

Dated- 21-12-20

#### TO WHOWSOEVER IT MAY CONCERN

In compliance of the Ministry of Environment and Forests (MoEF), Government of India's letter No. 11-9/98-FC (pt) dated 3<sup>rd</sup> August 2009 wherein the MoEF issued guidelincs on submission of evidences for having initiated and completed the process of settlement of rights under the Scheduled Tribes and Other Traditional Forest Dwellers (Recognition of Forest Rights) Act, 2006 ('FRA' for short ) on the forest land proposed to be diverted for non-forest purposes read with MoEF's letter dated 5<sup>th</sup> February 2013 wherein MoEF issued certain relaxation in respect of linear projects, it is certified that 39.9826 hectares of forest land proposed to be diverted in favour of PD-PIU Hanumangarh, National Higways Authority of India for (Construction of 6/4-lane access controlled Greenfied highway from km (-) 00.300 to km. 252.500 (Total Length 252.800 Km) of Sangariya (near Chautala)-Rasisar (near Bikaner) section of NH-754K as a part of Amritsar-Jamnagar Economic Corridor in the State of Rajasthan on EPC mode under Bharatmala Pariyojana-Phase-I(Lot-4/Pkg-5). falls within jurisdiction of Lunkaransar and Bikaner tehsils District Bikaner.

It is further certified that:

- (a) The complete process for identification and settlement of rights under the FRA has been carried out for the entire 39.9826 hectares of forest area proposed for diversion. A copy of records of all consultations and meetings of the Forest Rights Committee(s), Sub-Division Level Committee(s) and the District Level Committee are enclosed as annexure A to annexure B
- (b) The diversion of forest land for facilities managed by the Government as required under section 3(2) of the FRA have been completed.
- (c) The proposal does not involve recognized rights of Primitive Tribal Groups and Preagricultural communities.

Encl; AS above

No. F.8-1() Revenue/Forest/Diversion/14/ Copy forwarded to :

- 1. DFO (Territorial), Chhattargarh
- 2. DFO (Territorial), Bikaner
- 3. DFO (Stage-II), Bikaner

Add. District Collector (Adm.), Bikaner

Scanned with CamScanner

(Namit Menta) { ) District Collector, Bikaner

Dated-

Scanned by CamScanner

# ANNEXURE - 6

Sub: Construction of 4/6 lane road from Choutala in Sirsa district in the state of Haryana to Rasiser in Bikaner district in the state of Rajasthan from CH(-0.300) km to 252.500 km. This is a part of Amritsar to Kandla Express Way under Bharatmala Pariyojana. Diversion of 63.6807 ha forest land in favour of National Highways Authority of India PIU Hanumangarh

Ref: Stage-I Compliance Report – Rajasthan project (FP/RJ/ROAD/37034/2019), RO Ministry file No. 8B/Raj/06/25/2020/FC/854 dated 02.09.2020.

# UNDERTAKING

SI.	Stage-I points	NHAI Compliance
1	Legal Status of the forest land shall remain unchanged.	In Compliance, Legal status will remain unchanged

Place-Hanumangarh

Date-21.12.2020

प्रवन्धक (तक.)/Manager (Tech.)

भाराराष्ट्रा. प.का.ई. हेनुमानगढ़/ NHAI, PIU. Hanumangarh



General Manager (Tech) & Project Director

National Highway Authority of India

परियोगना Ar injeut Director

Pg020

भाषात्र द्वार्थ होन्द्र भाषात्र द्वार्थ होन्द्र NHAL PUL Hanumangarh

(GIT) उप वन संरक्षक वीवननेर

Ref: Stage-I Compliance Report Rajasthan project (FP/RJ/ROAD/37034/2019), RO Ministry file No. 8B/Raj/06/25/2020/FC/854 dated 02.09.2020.

### UNDERTAKING

2

2	Compensatory afforestation shall be taken In Compliance as pe	r the
	up by the Forest Department over 127.5152 approved CA schem	ne of
	ha degraded forest land GoR.	
	(Compartment/Khasra No. 1 Village Chak	
	329.700 RD & 244 RD, Tehsil Lunkaransar,	
	District-Bikaner), (Compartment/Khasra	
	No. 1, Village Sonari Meghsinghpura, Tehsil	
Y -	Nohar, District Hanumangarh),	
	(Compartment/Khasra No. 3PPN, Village	
	3PPN, Tehsil Suratgarh, District-	
	Sriganganagar) at the cost of the user	
	agency. As far as possible, a mixture of local	
	indigenous species shall be planted and	
	monoculture of any species may be	
	avoided.	

Place-Hanumangarh

Date-21.12.2020

anager Constant of प्रबन्धक (तक.)/Manager (Tech) भाराराप्रा. प.का.ई. 7'नुमानगृढ/ NHAI, PIU, Hanumangath परियोजना हिट्राक /Project Director भारणगण पत्रा हे भगा 🖓

NH2 PH - - Jach

ufratan faring Project WITT: 27 NHA EN

General Manager (Tech) & Project Director

(2,110,02) चम यन रारेक्षक यो का नाय

Ref: Stage-I Compliance Report – Rajasthan project (FP/RJ/ROAD/37034/2019), RO Ministry file No. 8B/Raj/06/25/2020/FC/854 dated 02.09.2020.

# UNDERTAKING

3	The cost of compensatory afforestation at the prevailing wage rate as per compensatory afforestation scheme and the cost of survey, demarcation and erection of permanent pillars if required on the CA land shall be deposited in advance with the Forest Department by the project authority. The CA will be maintained for 10 years. The scheme may include appropriate provision for anticipated cost increase for works scheduled for subsequent years.	In Compliance as per the approved CA scheme and demand notes raised by concerned DCF's.
		CA, NPV, Pillar fixing cost, etc already deposited by NEFT/DD as per Annex-1 in CAMPA account and respective DCF offices

Place-Hanumangarh

Date-21.12.2020

ufrat an farme Project MITTE A. NHA F

प्रयन्धक (तक.)/Manager (Tech.)

भाराराष्ट्रा. प.का.ई. हेनुमानगढ़/ NHAI, PIU. Hanumangarh

HATLE

परियोजना हि

NHAL PHON

भारामधा य.तन्ते हे स्टल्ल

C. Constant

लेजक (Project Director

Pg022

1.17%

General Manager (Tech) & Project Director

(अल्पाला) তদ দল মাথঞ্জক द्वीतराजीख

Rajasthan Ref: Stage-I Compliance Report project (FP/RJ/ROAD/37034/2019), RO Ministry file No. 8B/Raj/06/25/2020/FC/854 dated 02.09.2020.

### UNDERTAKING

4	The State Government shall charge the Net Present	In Compliance
	Value (NPV) for the 63.6807 ha. forest area to be	as per the
	diverted under this proposal from the user agency as	approved CA
	per the orders of the Hon'ble Supreme Court of India	scheme and
	dated: 30/10/2002, 01/08/2003, 28/03/2008,	demand notes
	24/04/2008 and 09/05/2008 in IA No. 566 in WP (C)	raised by
	No. 202/1995 and as per the guidelines issued by the	concerned
	Ministry vide letters No. 5-1/1998-FC (Pt.II) dated:	DCF's.
	18.09.2003, as well as letter No. 5-2/2006-FC dated:	
	03/10/2006 and 5-3/2007-FC dated: 05/02/2009 in this	CA, NPV, Pillar
	regard.	fixing cost, etc
		already
	,	deposited by
3		NEFT/DD as per
		Annex-1 in
		CAMPA account
		and respective
		DCF offices

e-Hanumangarh

Date-21.12.2020

age 1.....

भाराराणा प का डो हन्मानगढ /

परिवाजन निल्लाक Project MITTE: 17 NHAL PUL Hans 1817

प्रबन्धक (तक.)/Manager (Tech.)

भाराराप्रा. प.का.ई. हनुमानगढ़/ NHAI, PIU, Hanumangarh

General Manager (Tech) & Project Director परियोजन निरेशक/Project Director National Highway Authority of India

NHAI, PIL' Hanumangarb

STALICIT) खम बन संरक्षक यावगलेख

Ref: Stage-I Compliance Report – Rajasthan project (FP/RJ/ROAD/37034/2019), RO Ministry file No. 8B/Raj/06/25/2020/FC/854 dated 02.09.2020.

# UNDERTAKING

5	Additional amount of the NPV of the diverted forest	Undertaking
	land, if any, becoming due after finalization of the same by the Hon'ble Supreme Court of India on receipt	
	of the report from the Expert Committee, shall be charged by the State Government from the User Agency. The User Agency shall furnish an undertaking to this effect.	

Place-Hanumangarh

Date-21.12.2020

ufranan fa Project MITT 7 7 5 NHA DI

General Manager (Tech) & Project Director

National Highway Authority of India

प्रबन्धक (तक.)/Manager (Tech.)

)

भाराराप्रा. प.का.ई. हनुमानगढ़/ NHAI, PIU. Hanumangarh

परियोजन Project Director भागगण पंकाई तायापतन NHAL PIUHanumangarb

ভাষ মাল ভারিয়াব্য Garac

Ref: Stage-I Compliance Report – Rajasthan project (FP/RJ/ROAD/37034/2019), RO Ministry file No. 8B/Raj/06/25/2020/FC/854 dated 02.09.2020.

# UNDERTAKING

6 User agency shall restrict the felling of trees minimum number in the diverted forest land and t trees shall be felled under the strict supervision of t State Forest Department and the cost of felling of tre shall be deposited by the User Agency with the St Forest Department.	e e
---	--------

Place-Hanumangarh

Date-21.12.2020

utrainer Territe Project MITTON 7 7 7 NHA CH

General Manager (Tech) & Project Director

National Highway Authority of India

प्रबन्धक (तक.)/Manager (Tech.) परियां

भाराराज्ञा. प.का.ई. ह'नुमानगढ़/ NHAI, PIU. Hanumangarh

)

परिवर्तन- र सिः कार्या Director भाषान्त्र

তৃদ হল VICE ST चीरिस्टाले.ए

Ref: Stage-I Compliance Report – Rajasthan project (FP/RJ/ROAD/37034/2019), RO Ministry file No. 8B/Raj/06/25/2020/FC/854 dated 02.09.2020.

# UNDERTAKING

	As far as possible maximum number of trees shall be translocated according to detailed scheme for translocation of suitable plants prepared in	
	consultation with the State Forest Department and the cost for the same shall be borne by the User Agency.	

Place-Hanumangarh

Date-21.12.2020



General Manager (Tech) & Project Director

National Highway Authority of India

प्रयन्थक (तक.)/Manager (Tech.) भाराराप्रा. प.का.ई. "नुमानगढ़/ NHAI, PIU, Hanumangarh

)

परियोजना जितेन्त्र Sin t Director भागमाया जन्म NHAL PL

(Statten) खप दल संरक्षक C. Contraction

Scanned with CamScanner

Ref: Stage-I Compliance Report – Rajasthan project (FP/RJ/ROAD/37034/2019), RO Ministry file No. 8B/Raj/06/25/2020/FC/854 dated 02.09.2020.

# UNDERTAKING

8	Road side plantation shall be done according to a scheme for Road side plantation as per IRC norms prepared in consultation with the State Forest Department and the cost for the same shall be borne	24 194
	by the user Agency.	

Place-Hanumangarh

Date-21.12.2020

Hauts ( TE ) Manager

uligran far Project NHA D

General Manager (Tech) & Project Director

National Highway Authority of India

प्रबन्धक (तक.)/Manager (Tech.) भाराप्रा. प.का.ई. तनुमानगढ़/ NHAI, PIU, Hanumangarh

)

ufruiter Conference + Director

(Billion) उन दन सरिक्षक योगमनेर

Ref: Stage-I Compliance Report – Rajasthan project (FP/RJ/ROAD/37034/2019), RO Ministry file No. 8B/Raj/06/25/2020/FC/854 dated 02.09.2020.

# UNDERTAKING

9	The complete compliance of the FRA, 2006 shall be	
	ensured by way of prescribed certificate from the concerned District Collector.	FRA is in process and would be submitted.
	FRA certificate for Bikaner District is herewith submitted and Hanumangarh and Sriganganagar will be submitted at the earliest when received from respective DC/DM offices.	

Place-Hanumangarh

Date-21.12.2020

प्रयन्धन ( तन

प्रबन्धक (तक.) Manager (Tech.)

3

अवन्यक (तक.)Manager (Tech भारराप्रा. प.का.ई. हॅनुमानगढ़/ NHAI, PIU, Hanumangarh

Project NHA

General Manager (Tech) & Project Director

परियोजना नि Project Director אוזודותו ע.ז 1 5 10 11 11 12 NHAL PIU-Handmondarh

VI VERTER 2. 1. 2. 1. 2

Ref: Stage-I Compliance Report – Rajasthan project (FP/RJ/ROAD/37034/2019), RO Ministry file No. 8B/Raj/06/25/2020/FC/854 dated 02.09.2020.

# UNDERTAKING

10User agency shall raise strip plantation on both sides<br/>and central verge of the road as per the IRC norms.In Compliance

Place-Hanumangarh

Date-21.12.2020

Pg029

परियोजन निनुज्ञत NHAL PH

General Manager (Tech) & Project Director

National Highway Authority of India

प्रबन्धक (तक.)/Manager (Tech.) भाराराप्रा. प.का.ई. हरनमानगढ़/

NHAI, PIU, Hanumangarh

)

पगितांत त्र Project Director भारागदा त्राहा प्रमुमानगढ़ NHAL PIU Hanumangarh

उप 11415

Ref: Stage-I Compliance Report – Rajasthan project (FP/RJ/ROAD/37034/2019), RO Ministry file No. 8B/Raj/06/25/2020/FC/854 dated 02.09.2020.

# UNDERTAKING

0)

1)

11

Speed regulating signage will be erected along the road In Compliance at regular intervals in the Protected Areas/Forest Areas.

Place-Hanumangarh

Date-21.12.2020

ufraran fagat Project WITT T NHAL DO

General Manager (Tech) & Project Director

National Highway Authority of India

प्रबन्धक (तक.)/Manager (Tech.) भाराराप्रा. प.का.ई. हनुमानगढ़/ NHAI, PIU, Hanumangarh

भारतमात्र प्रसाद AProject Director भारतमाप्र, यक्ता हे दुर्ज्ञमनगढ़ / NHAL PIU Hunumangarh

(अलाता) उप चन संरक्षक

Ref: Stage-I Compliance Report – Rajasthan project (FP/RJ/ROAD/37034/2019), RO Ministry file No. 8B/Raj/06/25/2020/FC/854 dated 02.09.2020.

# UNDERTAKING

12	The user agency shall provide suitable under/over pass				In	Compliance		
	in	Protected	Area/Forest	Area	as	3		per norms if
	recommendations of CWLW/NBWL/FAC/REC.					quired		

#### Place-Hanumangarh

Date-21.12.2020

WANTE ( TE ) Junagor



General Manager (Tech) & Project Director

**Project Director** 

. 56.74

1.7

National Highway Authority of India

3

प्रवन्धक (तक.)/Manager (Tech.) भाराराप्रा. प.का.ई. हेनुमानगढ़/ NHAI, PIU, Hanumangerh

(अल्ताला) खप वन संरक्षक নাল্যান্যব

पग्चित्रेजन निल्ल

MILLING :

NH21 .....

Ref: Stage-I Compliance Report – Rajasthan project (FP/RJ/ROAD/37034/2019), RO Ministry file No. 8B/Raj/06/25/2020/FC/854 dated 02.09.2020.

## UNDERTAKING

13	User Agency shall obtain Environmental Clearance as per the provisions of the Environmental (Protection)	In Compliance, EC for the
	Act, 1986, if applicable.	project is received and is attached as Annexure-3

Place-Hanumangarh

Date-21.12.2020

man

परियोजना निन्द NHA DI

प्रबन्धक (तक.)/Manager (Tech.)

भाराराजा. प.का.ई. र'नुमानगढ़/ NHAI, PIU, Hanumangarh General Manager (Tech) & Project Director

UFT----Project Director 27-NHAI DI LIND DO TO

CII) संरक्षक 155

Ref: Stage-I Compliance Report Rajasthan project (FP/RJ/ROAD/37034/2019), RO Ministry file No. 8B/Raj/06/25/2020/FC/854 dated 02.09.2020.

# UNDERTAKING

The layout plan of the proposal shall not be changed In Compliance 14 without prior approval of Central Government.

Place-Hanumangarh

Date-21.12.2020

ufrainer fagut Project NHA D

General Manager (Tech) & Project Director

प्रबन्धक (तक.)/ lanagar (Tech.) भाराराप्रा. प.का.ई. हनुमानगढ़/

NHAI, PIU. Hanumangarh

परियोजना निदंशक/Project Director भाराराप्रा. प.का.ई. हनुमानगढ् / NHAI, PIU-Hanumangarh

**TT**) उप वन संरक्षक वीकानेर

Ref: Stage-I Compliance Report – Rajasthan project (FP/RJ/ROAD/37034/2019), RO Ministry file No. 8B/Raj/06/25/2020/FC/854 dated 02.09.2020.

# UNDERTAKING

3

15

No labour camp shall be established on the forest land. In Compliance

Place Hanumangarh

Date-21.12.2020

THATE (TE) Manager

General Manager (Tech) & Project Director

dr ufigher Cct Cirector 01. L. . NHAI, PIU-Hanumangarh

(Sisily उप वन संरक्षद चीकानेर

प्रबन्धक (तक.)/Manager (Tech.) भाराराप्रा. प.का.ई. लनुमानगढ़/ NHAI, PIU. Hanumangarh

Ref: Stage-I Compliance Report – Rajasthan project (FP/RJ/ROAD/37034/2019), RO Ministry file No. 8B/Raj/06/25/2020/FC/854 dated 02.09.2020.

# UNDERTAKING

16	Sufficient firewood, preferably the alternate fuel, shall be provided by the User Agency to the labourer after purchasing the same from the State Forest Department or the Forest Development Corporation or any other	721
	legal source or alternate fuel.	

### Place-Hanumangarh

Date-21.12.2020

utraian factor Project

प्रबन्धक (तक.)/Manager (Tech.) भाराराप्रा. प.का.ई. हनुमानगढ़/ NHAI, PIU. Hanumangarh

General Manager (Tech) & Project Director

National Highway Authority of India

XV

परियोजना निर्देशक/Project Director भारागप्रा, प.का ई. हनुपानगुरु NHAI, PIU-Hanismangara

and() उप यन संरक्षक বাঁল্যান্টাৰ

Ref: Stage-I Compliance Report – Rajasthan project (FP/RJ/ROAD/37034/2019), RO Ministry file No. 8B/Raj/06/25/2020/FC/854 dated 02.09.2020.

#### UNDERTAKING

The boundary of the diverted forest land shall be suitably demarcated on ground at the project cost, as per the directions of the concerned Divisional Forest Officer.	

Place-Hanumangarh

Date-21.12.2020

ufrai an fainte Project MITT: 14 NHA DU HA

General Manager (Tech) & Project Director National Highway Authority of India

परियोजना निर्देशकः Project Director भारतरण्या जन्हाई, हनुसारतार NHAL निर्धाः Hanuma (gar)

(अग्रीता) उप चन संरक्षक संरक्षत

प्रवन्धक (तक.)/Manager (Tech.)

-

भाराराप्रा. प.का.ई. ह'नुमानगढ़/ NHAI, PIU, Hanumangarh

Pg036

Ref: Stage-I Compliance Report Rajasthan project (FP/RJ/ROAD/37034/2019), RO Ministry file No. 8B/Raj/06/25/2020/FC/854 dated 02.09.2020.

# UNDERTAKING

No additional or new path will be constructed inside the forest area for transportation of construction materials for execution of the project work.	In Compliance
bio checked on of the project work.	

Place-Hanumangarh

Date-21.12.2020

(anager

प्रबन्धक (तक.)/Manager (Tech.)

भाराराप्रा. प.का.इं. -ु.वनगढ़/ NHAI, PIU, Hanumangarh

9

3



General Manager (Tech) & Project Director

National Highway Authority of India

परियोजना निदेशक/Broject Director भाराराप्रा. प.का.ई. हर्नुमानगढ/ NHA! PILI Harrismandarh

(डानोता) उप चन संरक्षक S. Tritiz

1

Scanned with CamScanner

Ref: Stage-I Compliance Report – Rajasthan project (FP/RJ/ROAD/37034/2019), RO Ministry file No. 8B/Raj/06/25/2020/FC/854 dated 02.09.2020.

## UNDERTAKING

terminus	of diversion under this approval shall be co- with the period of lease to be granted in he user agency or the project life, whichever
----------	---

Place-Hanumangarh

Date-21.12.2020

ufratan fagna Project WITTER TH NHA DI

General Manager (Tech) & Project Director

National Highway Authority of India

परियोजना निर्देशीक /P siect Director भागाराण्या. प.का हे हन्दरिवात् NHAL PIU-Hanumangarh

( = छप यल संरक्षक स्वित्रज्ञान्

प्रवन्धक (तक.)/Manager (Tech.) भाराराप्रा. प.का.ई. हनुमानगढ़/ NHAI, PIU, Hanumangarh

3

)

Pg038

Ref: Stage-I Compliance Report Rajasthan project (FP/RJ/ROAD/37034/2019), RO Ministry file No. 8B/Raj/06/25/2020/FC/854 dated 02.09.2020.

#### UNDERTAKING

The forest land shall not be used for any purpose other | In Compliance 20 than that specified in the project proposal.

Place-Hanumangarh

Date-21.12.2020

भाराराप्रा. प.का.ई. इनुमानगढ़/ NHAI, PIU. Hanumangarh

परिवालन जि Project

General Manager (Tech) & Project Director

National Highway Authority of India

प्रवन्धक (तक.)/Manager (Tech.)

परियोजना निदेशक/Project Director भाराराप्रा. प.का.ई. हनुमानगढ⁄ NHAI. PIU-Hanumangarh

Scanned with CamScanner

Ref: Stage-I Compliance Report – Rajasthan project (FP/RJ/ROAD/37034/2019), RO Ministry file No. 8B/Raj/06/25/2020/FC/854 dated 02.09.2020.

#### UNDERTAKING

21 The forest land proposed to be diverted shall under no circumstances be transferred to any other agencies, department or person without prior approval of Govt. of India.		circumstances be transferred to any other agencies, department or person without prior approval of Govt.	
--	--	--	--

Place-Hanumangarh

Date-21.12.2020

प्रबन्धक (तक.)/Manager (Tech.) भाराराप्रा. प.का.ई. न्नुमानगढ़/ NHAI, PIU Hanumangarh

3

परिवांत से जिल्लाक roje uarn

General Manager (Tech) & Project Director

National Highway Authority of India

परियोजना निदेशक/Project Director भारागधा, य.का.ई. हनुपानगढ् / NHAT PIU-Hanumangarh

(BISHER) टम जन संरक्षक धीववालेख

Ref: Stage-I Compliance Report – Rajasthan project (FP/RJ/ROAD/37034/2019), RO Ministry file No. 8B/Raj/06/25/2020/FC/854 dated 02.09.2020.

#### UNDERTAKING

0	DFO should submit a certificate, certifying that no work has been executed in violation of Forest (Conservation)	In Compliance
	Act, 1980 in the said proposal.	

Place-Hanumangarh

Date-21.12.2020

प्रबन्धक (तक.)/Manager (Tech.) भाराराप्रा. प.का.ई. हनुमानगढ़/ NHAI, PIU. Hanumangarh

)

uligian Frint Project

General Manager (Tech) & Project Director

National Highway Authority of India

परियोजना निर्हेणक/Project Director

भागरापा. प.को.ई. हनुमानगढ/ NHAI. PIU-Hanumangarh

(3:51 उप चन संरक्षक बीधनलेख

Ref: Stage-I Compliance Report – Rajasthan project (FP/RJ/ROAD/37034/2019), RO Ministry file No. 8B/Raj/06/25/2020/FC/854 dated 02.09.2020.

### UNDERTAKING

Violation of any of these conditions will amount to violation of Forest (Conservation) Act, 1980 and action would be taken as per the MoEF&CC Guideline F.No. 11-42/2017-FC dated: 29.01.2018.	

Place-Hanumangarh

Date-21.12.2020

ufraian faint Project MILTER 1 ----NHAL DR

प्रबन्धक (तक.)/Manager (Tech.) भाराराप्रा. प.का.इं. न्तुमानगढ़/ NHAI, PIU, Hanumangarh

)

General Manager (Tech) & Project Director

National Highway Authority of India

परियोजना निदे**प्रवर्त-Project Director** भाराराजा, प.का.ई. हनुमानगढ्/ NHAI, PIU-Hanumangarh

(Same) चप चन संरक्षक चीकानेर

Ref: Stage-I Compliance Report – Rajasthan project (FP/RJ/ROAD/37034/2019), RO Ministry file No. 8B/Raj/06/25/2020/FC/854 dated 02.09.2020.

# UNDERTAKING

0

24 Before the sanction of this project, user agency must take approval from State Government as per Aravali Notification dated: 07.05.1992.	In Compliance, the said project road does not pass through any mountainous tracts of the Aravalli hills.
---	---

Place-Hanumangarh

Date-21.12.2020

ulagran fam

General Manager (Tech) & Project Director National Highway Authority of India

Scanned with CamScanner

परियोजना निरंशक/Project Director

भारामग्रह व हा ई. हनुमानगढ् NHAI, PIU-Hanumangarh

অন্য আলা ভাষ্যপ্ৰথ্য 21 19.3

प्रवन्धक (तक.)/Manager (Tech.)

भारारात्रा. प.का.ई. ह'नुमानगढ़/ NHAI, PIU. Hanumangarh

Ref: Stage-I Compliance Report – Rajasthan project (FP/RJ/ROAD/37034/2019), RO Ministry file No. 8B/Raj/06/25/2020/FC/854 dated 02.09.2020.

## UNDERTAKING

25	The Project Proponent (NHAI) must allow free	In Comp	liance
	movement of vehicles of the Forest Department on	as per	NHAI
	official duty.	rules	and
		guidelines	for
		Toll collect	ion.

Place-Hanumangarh

Date-21.12.2020

ufrairan farme Project NHAL DI

General Manager (Tech) & Project Director

National Highway Authority of India

प्रबन्धक (तक.)/Manager (Tech.). भाराराप्रा. प.का.ई. तनुमानगढ़/ NHAI, PIU. Hanumangarh

परियोजना निदेशक/Project Director भाराराणा. प.का.ई. हनुगानगढ्/ NHAI, PIU-Hanumangarh

J.

(अनीता) उप वन संरक्षक बीकानेर

Ref: Stage-I Compliance Report – Rajasthan project (FP/RJ/ROAD/37034/2019), RO Ministry file No. 8B/Raj/06/25/2020/FC/854 dated 02.09.2020.

# UNDERTAKING

	Any other condition that the Ministry of Environment, Forests & Climate Change may stipulate from time to time in the interest of conservation, protection and development of forests & wildlife.	
--	--	--

Place-Hanumangarh

Date-21.12.2020

ufrare Farme Project MITTE: 14 NHA

General Manager (Tech) & Project Director

National Highway Authority of India

Pg045

परियोजना निरंग्राक Project Director भाराराणा. प.का.इं. हनुपानगढ् / NHAI, PIU-Hanumangarh

(अनीता) उप वन संरक्षक चीकानेप

যুৱনার (বহ

0

)

प्रवन्धक (तक.)/Manager (Tech.) भाराराप्रा. प.का.ई. ह'नुमानगढ़/ NHAI, PIU, Hanumangarh

Ref: Stage-I Compliance Report – Rajasthan project (FP/RJ/ROAD/37034/2019), RO Ministry file No. 8B/Raj/06/25/2020/FC/854 dated 02.09.2020.

#### UNDERTAKING

27 All the funds received from the user agency under the project shall be transferred/deposited to CAMPA fund only through e-portal ( <u>https://parivesh.nic.in</u> ).	Funds deposited in Ad- hoc CAMPA account as per the demand letters raised by the 3 DCF's and details provided in Annexure-4
---	---

Place-Hanumangarh

Date-21.12.2020

ufraran farme Project MITTY TY NHA DH

1

प्रयन्थक (तक.)/Manager (Tech.) भाराराप्रा. प.का.ई. न्'नुमानगढ़/ NHAI, PIU, Hanumangarh

General Manager (Tech) & Project Director

National Highway Authority of India

परियोजना निरंशक/Project Director भागगणा प.का.इं. हनुमानगढ्/ NHAI, PIU-Hanumangarh

তাম মনা ভারধানার SIL

Ref: Stage-I Compliance Report – Rajasthan project (FP/RJ/ROAD/37034/2019), RO Ministry file No. 8B/Raj/06/25/2020/FC/854 dated 02.09.2020.

#### UNDERTAKING

28	The compliance report shall be uploaded on e-portal	In Compliance
	(https://parivesh.nic.in).	The said report
		is uploaded on
		PARIVESH.

Place-Hanumangarh

Date-21.12.2020

प्रबन्धक (तक.)/Manager (Tech.) भाराराप्रा. प.का.ई. तनुमानगढ़/ NHAI, PIU. Hanumangarh



General Manager (Tech) & Project Director

National Highway Authority of India

परियोजना निर्देशक ⁄Project Director भाराराष्ट्रा. य. इन् ई. हनुमानगढ ⁄ NHAI, PIU-Hanumangarh

(ज्ञागता) जप वन संरक्षक Them is a

Pq047



( सड़क परिवहन और राजमार्ग मंत्रालय ) परियोजना कार्यान्वयन इकाई, हनुमानगढ 191, कोर्ट रोड, नजदीक सिटी पुलिस स्टेशन, हनुमानगढ जंक्शन- 335512

दूरभाष / Phone : 01552-260069 ई-मेल/ E-mail : piuhanumangarh@nhai.org piuhanuman@gmail.com



#### National Highways Authority of India (Ministry of Road Transport & Highways) Project Implementation Unit, Hanumangarh 191, Court Road, Near City Police Sation, Hanumangarh Junction,- 335512

# Stage-1 Compliance Report - Rajasthan project (FP/RJ/ROAD/37034/2019)

SI.	Stage-I points	NHAI Compliance
1	Legal Status of the forest land shall remain unchanged.	In Compliance
2	Compensatory afforestation shall be taken up by the Forest Department over 127.5152 ha degraded forest land (Compartment/Khasra No. 1 Village Chak 329.700 RD & 244 RD, Tehsil Lunkaransar, District-Bikaner), (Compartment/Khasra No. 1, Village Sonari Meghsinghpura, Tehsil Nohar, District Hanumangarh), (Compartment/Khasra No. 3PPN, Village 3PPN, Tehsil Suratgarh, District-Sriganganagar) at the cost of the user agency. As far as possible, a mixture of local indigenous species shall be planted and monoculture of any species may be avoided.	In Compliance as per the approved CA scheme of GoR.
3	The cost of compensatory afforestation at the prevailing wage rate as per compensatory afforestation scheme and the cost of survey, demarcation and erection of permanent pillars if required on the CA land shall be deposited in advance with the Forest Department by the project authority. The CA will be maintained for 10 years. The scheme may include appropriate provision for anticipated cost increase for works scheduled for subsequent years.	CA, NPV, Pillar fixin
4	The State Government shall charge the Net Present Value (NPV) for the 63.6807 ha. forest area to be diverted under this proposal from the user agency as per the orders of the Hon'ble Supreme Court of India dated: 30/10/2002 01/08/2003, 28/03/2008, 24/04/2008 and 09/05/2008 ir IA No. 566 in WP (C) No. 202/1995 and as per the guidelines issued by the Ministry vide letters No. 5 1/1998-FC (Pt.II) dated: 18.09.2003, as well as letter No 5-2/2006-FC dated: 03/10/2006 and 5-3/2007-FC dated 05/02/2009 in this regard.	<ul> <li>approved CA scheme an</li> <li>demand notes raised b</li> <li>concerned</li> <li>DCF's.</li> <li>CA, NPV, Pillar fixir</li> <li>cost, etc already</li> <li>deposited by NEFT/D</li> </ul>

Project Di प्रबन्धक (तक)/Manager (Tech.) परियोजना प्रियोजना

मुख्यालय : जी-5 एवं 6, सेक्टर- 10, द्वारका, नई दिल्ली - 119सिर्स्झा. प्रत्रीई कंतुमलताइक्रां.org. भागगणा कर्मा हे) हनुमानगढ़ Corporate Office: G-5 & 6, Sector-10, Dwarka, New Delhi-110075, PIU, Hanumangarh NHAL MUHanumangarh



( सड़क परिवहन और राजमार्ग मंत्रालय ) परियोजना कार्यान्वयन इकाई, हनुमानगढ् 191, कोर्ट रोड, नजदीक सिटी पुलिस स्टेशन, हनुमानगढ जंक्शन- 335512


(Ministry of Road Transport & Highways)

Project Implementation Unit, Hanumangarh

191, Court Road, Near City Police Sation,

Hanumangarh Junction,- 335512

## National Highways Authority of India





भारतमाला प्रगति के पथ पर अग्रसर

5	Additional amount of the NPV of the diverted forest land,	Undertaking Furnished
5	if any, becoming due after finalization of the same by the Hon'ble Supreme Court of India on receipt of the report from the Expert Committee, shall be charged by the State Government from the User Agency. The User Agency shall furnish an undertaking to this effect.	Annexure-2
6	User agency shall restrict the felling of trees to minimum number in the diverted forest land and the trees shall be felled under the strict supervision of the State Forest Department and the cost of felling of trees shall be deposited by the User Agency with the State Forest Department.	In Compliance
7	As far as possible maximum number of trees shall be translocated according to detailed scheme for translocation of suitable plants prepared in consultation with the State Forest Department and the cost for the same shall be borne by the User Agency.	In Compliance
8	Road side plantation shall be done according to a scheme for Road side plantation as per IRC norms prepared in consultation with the State Forest Department and the cost for the same shall be borne by the user Agency.	In Compliance
9	The complete compliance of the FRA, 2006 shall be ensured by way of prescribed certificate from the concerned District Collector.	FRA Certificate of Bikaner (39.9826 Hactare) is Attached herewith and for Hanumangarh and Sri Ganganagar will be submitted at the earliest. (Annexure-7)
10	User agency shall raise strip plantation on both sides and central verge of the road as per the IRC norms.	In Compliance
11	Speed regulating signage will be crected along the road at regular intervals in the Protected Areas/Forest Areas.	In Compliance

परियोजना निरोशक/Project Director भारानग्रा प्रकार्त्त र स्पूर्णगढ् NHAL PIU Hannina garh

प्रबन्धक (तक.) Marager (Tech.) भाराराप्रा. प.का.ई. लन्मानगढ/

मुख्यालय : जी-5 एवं 6, सेक्टर- 10, द्वारका, नई दिल्ली - 110075 : Web: www.nhai.org. Corporate Office: G-5 & 6, Sector-10, Dwarka, New Delhi-110075 :



( सड़क परिवहन और राजमार्ग मंत्रालय ) परियोजना कार्यान्वयन इकाईं, हनुमानगढ़ 191, कोर्ट रोड, नजदीक सिटी पुलिस स्टेशन, हनुमानगढ़ जंक्शन- 335512 National Highways Authority of India

(Ministry of Road Transport & Highways)

Project Implementation Unit, Hanumangarh

191, Court Road, Near City Police Sation,

Hanumangarh Junction,- 335512

दूरभाष / Phone : 01552-260069 ई-मेल/ E-mail : piuhanumangarh@nhai.org piuhanuman@gmail.com



2	The user agency shall provide suitable under/over pass in Protected Area/Forest Area as per recommendations of CWLW/NBWL/FAC/REC.	In Compliance as per norms if required
13	User Agency shall obtain Environmental Clearance as per the provisions of the Environmental (Protection) Act, 1986, if applicable.	In Compliance, EC received and attached Annexure-3
14	The layout plan of the proposal shall not be changed without prior approval of Central Government.	In Compliance
15	No labour camp shall be established on the forest land.	In Compliance
16	Sufficient firewood, preferably the alternate fuel, shall be provided by the User Agency to the labourer after purchasing the same from the State Forest Department or the Forest Development Corporation or any other legal source or alternate fuel.	In Compliance
17	The boundary of the diverted forest land shall be suitably demarcated on ground at the project cost, as per the directions of the concerned Divisional Forest Officer.	In Compliance
18	No additional or new path will be constructed inside the forest area for transportation of construction materials for execution of the project work.	In Compliance
19	The period of diversion under this approval shall be co- terminus with the period of lease to be granted in favour of the user agency or the project life, whichever is less.	In Compliance
20	The forest land shall not be used for any purpose other than that specified in the project proposal.	In Compliance
21	The forest land proposed to be diverted shall under no circumstances be transferred to any other agencies department or person without prior approval of Govt. o India.	•1

परियोजना निदेशक/Project Dijector אותוזוט עודי ל ריערידע ( NHAL PILL Handmangarh

प्रवन्धक (तक )/Manager (Tech.) भाराराप्रा. प.का.ई. लनुमानगढ़/ NHAI, PIU. Hanumangam

मुख्यालय : जी-5 एवं 6, सेक्टर- 10, द्वारका, नई दिल्ली - 110075 : Web: www.nhai.org. Corporate Office: G-5 & 6, Sector-10, Dwarka, New Delhi-110075 :

1 - Ballin



)))) atr	भारतीय राष्ट्रीय राजमार्ग प्राधिकरण (सडक परिवहन और राजमार्ग मंत्रालय) परियोजना कार्यांक्यन इकाईं, हनुमानगढ 191, कोर्ट रोड, नजदीक सिटी पुलिस स्टेशन, हनुमानगढ जंक्शन- 335512 National Highways Authority of India (Ministry of Road Transport & Highways) Project Implementation Unit, Hanumangarh 191, Court Road, Near City Police Sation, Hanumangarh Junction,- 335512	दूरभाष / Phone : 01552-260069 / E-mail : piuhanumangarh@nhai.org piuhanuman@gmail.con <b>fiuhanuman@gmail.con</b> <b>fiuhanuman@gmail.con</b> <b>fiuhanuman@gmail.con</b> <b>fiuhanuman@gmail.con</b>
22	DFO should submit a certificate, certifying that no work has been executed in violation of Forest (Conservation) Act, 1980 in the said proposal.	
23	Violation of any of these conditions will amount to violation of Forest (Conservation) Act, 1980 and action would be taken as per the MoEF&CC Guideline F.No. 11-42/2017-FC dated: 29.01.2018.	
24	Before the sanction of this project, user agency must take approval from State Government as per Aravali Notification dated: 07.05.1992.	In Compliance, the said project road does not pass through any mountainous tracts/districts of the Aravalli hills as per notification. (Enclosed Notification Annexure-8)
25	The Project Proponent (NHAI) must allow free movement of vehicles of the Forest Department on official duty.	In Compliance as per NHAI guidelines
26	Any other condition that the Ministry of Environment, Forests & Climate Change may stipulate from time to time in the interest of conservation, protection and development of forests & wildlife.	In Compliance
27	All the funds received from the user agency under the project shall be transferred/deposited to CAMPA fund only through e-portal ( <u>https://parivesh.nic.in</u> ).	Funds deposited in CAMPA accounted as per details Annexure-4
28	The compliance report shall be uploaded on e-portal (https://parivesh.nic.in).	In Compliance

#### Other Annexures:

Annexure-5: Advertisements in 2 papers, one Hindi one English newspapers Annexure-6: All undertakings for the Stage-I compliance. Annexure-7: FRA certificate issued by DC Bikaner. Annexure-8: Aravalli Belt Notification, 1992

> परियोजना निर्देशक/Project Director भागगणा य.काई हन्मानगढ NHAL PIU Hanumanuara

प्रवन्धक (तक.)/Manager (Tech भारारामा. प.का.ई. हर्नुमानगढ़/ NHAI, PIU. Hanumangarh

मुख्यालय : जी-5 एवं 6, सेक्टर- 10, द्वारका, नई दिल्ली - 110075 : Web: www.nhai.org. Corporate Office: G-5 & 6, Sector-10, Dwarka, New Delhi-110075 :

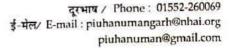
1000



भारतीय राष्ट्रीय राजमार्ग प्राधिकरण ( सडक परिवहन और राजमार्ग मंत्रालय ) परियोजना कार्यांत्वयन इकाई, हनुमानगढ़ 191, कोर्ट रोड, नजदीक सिटी पुलिस स्टेशन, हनुमानगढ़ जंबशन- 335512

National Highways Authority of India (Ministry of Road Transport & Highways) Project Implementation Unit, Hanumangarh

191, Court Road, Near City Police Sation, Hanumangarh Junction,- 335512





भारतमाला प्रगतिकं पत्र पर अग्रसर

# UNDERTAKING (NPV)

We/I General Manager (Tech) & Project Director National Highway Authority of India PIU Hanumangarh are/am willing to pay the Net Present Value (NPV) for the 63.6807 ha. of Forest Land to be diverted for the said non forestry purpose as per the Hon. Supreme Court's order.

The Revision of rate of NPV is under consideration of the expert committee appointed by the Hon. Supreme Court. Therefore the user agency mentioned above also undertakes to pay difference if any in case of upward revision of the NPV.

Place-Hanumangarh Date-03.11.2020

General Managoue Gech) & Project Director National Highway Authority of India

प्रयम्भक (तक.)// anager (Tech.)

भारतात्रा. प.का.इं. "ुमानगढु/ NHAI, PIU. Hanumangarh

मुख्यालय : जी-5 एवं 6, सेक्टर- 10, द्वारका, नई दिल्ली - 110075 : Corporate Office: G-5 & 6, Sector-10, Dwarka, New Delhi-110075 :



भारतीय राष्ट्रीय राजमार्ग प्राधिकरण ( सडक परिवहन और राजमार्ग मंत्रालय ) <sup>परियोजना कार्यान्ययन इकाई, हनुमानगढ् 191, कोर्ट रोड, नजदीक सिटी पुलिस स्टेशन, हनुमानगढ् जंक्शन- 335512</sup> National Highways Authority of India

(Ministry of Road Transport & Highways) Project Implementation Unit, Hanumangarh 191, Court Road, Near City Police Sation,

Hanumangarh Junction,- 335512

दूरभाष / Phone : 01552-260069 ई-मेल/ E-mail : piuhanumangarh@nhai.org piuhanuman@gmail.com





Sub: Construction of 4/6 lane road from Choutala in Sirsa district in the state of Haryana to Rasiser in Bikaner district in the state of Rajasthan from CH (-0.300) km to 252.500 km. This is a part of Amritsar to Kandla Express Way under Bharatmala Pariyojana. Diversion of 63.6807 ha forest land in favour of National Highways Authority of India PIU Hanumangarh.

Ref: Stage-I Compliance Report – Rajasthan project (FP/RJ/ROAD/37034/2019), RO Ministry file No. 8B/Raj/06/25/2020/FC/854 dated 02.09.2020.

#### UNDERTAKING

SI.	Stage-I points	NHAI Compliance	
1	Legal Status of the forest land shall remain unchanged.	In Compliance, Legal status will remain unchanged	

Place- Hanumangarh Date- 21.12.2020

परियोजन निरेशक (Project Director भागगपा. प.का जे -11141 NHAI, PIU Hanumangarh

General Manager (Tech) & Project Director National Highway Authority of India

प्रवन्धक (तक.) Manager (Tech.) भाराराम्रा. प.का.ई. हतुमानगढ़/ NHAI, PIU, Hanumangarh

मुख्यालय : जी-5 एवं 6, सेक्टर- 10, द्वारका, नई दिल्ली - 110075 : Corporate Office: G-5 & 6, Sector-10, Dwarka, New Delhi-110075 :



भारतीय राष्ट्रीय राजमार्ग प्राधिकरण ( सडक परिवहन और राजमार्ग मंत्रालय ) परियोजना कार्यान्वयन इकाई, हनुमानगढ 191, कोर्ट रोड, नजदीक सिटी पुलिस स्टेशन, हनुमानगढ जंक्शन- 335512 National Highways Authority of India (Ministry of Road Transport & Highways) Project Implementation Unit, Hanumangarh 191, Court Road, Near City Police Sation,

Hanumangarh Junction,- 335512

दूरभाष / Phone : 01552-260069 ई-मेल/ E-mail : piuhanumangarh@nhai.org piuhanuman@gmail.com



- Sub: Construction of 4/6 lane road from Choutala in Sirsa district in the state of Haryana to Rasiser in Bikaner district in the state of Rajasthan from CH (-0.300) km to 252.500 km. This is a part of Amritsar to Kandla Express Way under Bharatmala Pariyojana. Diversion of 63.6807 ha forest land in favour of National Highways Authority of India PIU Hanumangarh.
- Ref: Stage-I Compliance Report Rajasthan project (FP/RJ/ROAD/37034/2019), RO Ministry file No. 8B/Raj/06/25/2020/FC/854 dated 02.09.2020.

#### UNDERTAKING

2	Compensatory afforestation shall be taken up by the Forest Department over 127.5152 ha degraded forest land (Compartment/Khasra No. 1 Village Chak 329.700 RD & 244 RD, Tehsil Lunkaransar, District-Bikaner), (Compartment/Khasra No. 1, Village Sonari Meghsinghpura, Tehsil Nohar, District Hanumangarh), (Compartment/Khasra No. 3PPN, Village 3PPN, Tehsil Suratgarh, District-Sriganganagar) at the cost of the user agency. As far as possible, a mixture of local indigenous species shall be planted and monoculture of any species may be avoided.	CA scheme of GoR.
---	--	-------------------

Place- Hanumangarh Date- 21.12.2020

प्रबन्धक (तक.)/Manager (Tech.) भाराराप्रा. प.का.ई. लगुमानगढ/ NHAI, PIU. Hanumangarh

troject Director भागगण व का ई इन्द्र

General Manager (Tech) & Project Director National Lighway Authority of India

मुख्यालय : जी-5 एवं 6, सेक्टर- 10, द्वारका, नई दिल्ली - 110075 : Corporate Office: G-5 & 6, Sector-10, Dwarka, New Delhi-110075 : Web: www.nhai.org.

Pq054



भारतीय राष्ट्रीय राजमार्ग प्राधिकरण (सडक परिवहन और राजमार्ग मंत्रालय) परियोजना कार्यान्यन इकाई, हनुमानगढ 191, कोर्ट रोड, नजदीक सिटी पुलिस स्टेशन, हनुमानगढ जंक्शन- 335512 National Highways Authority of India दूरभाष / Phone : 01552-260069 ई-मेल/ E-mail : piuhanumangarh@nhai.org piuhanuman@gmail.com

1.18.14





(Ministry of Road Transport & Highways) Project Implementation Unit, Hanumangarh 191, Court Road, Near City Police Sation, Hanumangarh Junction,- 335512

- Sub: Construction of 4/6 lane road from Choutala in Sirsa district in the state of Haryana to Rasiser in Bikaner district in the state of Rajasthan from CH (-0.300) km to 252.500 km. This is a part of Amritsar to Kandla Express Way under Bharatmala Pariyojana. Diversion of 63.6807 ha forest land in favour of National Highways Authority of India PIU Hanumangarh.
- Ref: Stage-I Compliance Report Rajasthan project (FP/RJ/ROAD/37034/2019), RO Ministry file No. 8B/Raj/06/25/2020/FC/854 dated 02.09.2020.

#### UNDERTAKING

3	The cost of compensatory afforestation at	In Compliance as per the approved CA scheme and
	the protoning in 0	upproteu en es
	compensatory afforestation scheme and the	demand notes raised by
	cost of survey, demarcation and erection of	concerned DCF's.
	permanent pillars if required on the CA land	
	shall be deposited in advance with the Forest	CA, NPV, Pillar fixing cost, etc
1	Department by the project authority. The CA	
	will be maintained for 10 years. The scheme	
	will be maintained for 10 years. The scheme	CAMPA account and
	may include appropriate provision for	The second secon
	anticipated cost increase for works scheduled	respective DCF offices
	for subsequent years.	

Place- Hanumangarh Date- 21.12.2020

प्रयन्धक (तक.)/Man ner (Tech.) भारारात्रा. प.का.ई. न्नुमानगढ़/ NHAI, PIU. Hanumangarh

Project Director MUTUR TREET Kama / General Manager (Tech) & Project Director National Highway Authority of India

Scanned with CamScanner

Pg055



भारतीय राष्ट्रीय राजमार्ग प्राधिकरण (सडक परिवहन और राजमार्ग मंत्रालय) परियोजन कार्यावयन इकाई, हनुमानगढ 191, कोर्ट रोड, नजदीक सिटी पुलिस स्टेशन, हनुमानगढ जंक्शन- 335512 National Highways Authority of India दूरभाष / Phone : 01552-260069 ई-मेल/ E-mail : piuhanumangarh@nhai.org piuhanuman@gmail.com

भारतमाला

प्रगति को पत्र पर अग्रसर





(Ministry of Road Transport & Highways) Project Implementation Unit, Hanumangarh 191, Court Road, Near City Police Sation, Hanumangarh Junction,- 335512

- Sub: Construction of 4/6 lane road from Choutala in Sirsa district in the state of Haryana to Rasiser in Bikaner district in the state of Rajasthan from CH (-0.300) km to 252.500 km. This is a part of Amritsar to Kandla Express Way under Bharatmala Pariyojana. Diversion of 63.6807 ha forest land in favour of National Highways Authority of India PIU Hanumangarh.
- Ref: Stage-I Compliance Report Rajasthan project (FP/RJ/ROAD/37034/2019), RO Ministry file No. 8B/Raj/06/25/2020/FC/854 dated 02.09.2020.

#### UNDERTAKING

4 The State Government shall charge the Net In Compliance as per the Present Value (NPV) for the 63.6807 ha. forest approved CA scheme and area to be diverted under this proposal from the demand notes raised by user agency as per the orders of the Hon'ble concerned DCF's. Supreme Court of India dated: 30/10/2002, 01/08/2003, 28/03/2008, 24/04/2008 and CA, NPV, Pillar fixing cost, 09/05/2008 in IA No. 566 in WP (C) No. 202/1995 etc already deposited by and as per the guidelines issued by the Ministry NEFT/DD as per Annex-1 vide letters No. 5-1/1998-FC (Pt.II) dated: in CAMPA account and 18.09.2003, as well as letter No. 5-2/2006-FC respective DCF offices dated: 03/10/2006 and 5-3/2007-FC dated: 05/02/2009 in this regard.

> Place- Hanumangarh Date- 21.12.2020

aner (Tech.) प्रवन्धक (तक 0 भारारापा. प.का.इं. "न्मानगढ़/ NHAI, PIU Hanumangarh

Project Director

General Manager (Fech) & Project Director National Highway Authority of India

मुख्यालय : जी-5 एवं 6, सेक्टर- 10, द्वारका, नई दिल्ली - 110075 : Corporate Office: G-5 & 6, Sector-10, Dwarka, New Delhi-110075 : Web: www.nhai.org.

Pq056



भारतीय राष्ट्रीय राजमार्ग प्राधिकरण (सड़क परिवहन और राजमार्ग मंत्रालय) परियोजना कार्याययन इकारं, हनुपानगढ 191, कोर्ट गेह, गजटोक पिरी कृतिम स्टेशन, हनुपानगढ जंकान- 335512 National Highways Authority of India (Ministry of Road Transport & Highways) Project Implementation Unit, Hanumangarh 191, Court Road, Near City Police Sation.

Hanumangarh Junction,- 335512

दूरभाष / Phone : 01552-260069 ई-पेल्/ E-mail : piuhanumangarh@nhai.org piuhanuman@gmail.com





- Sub: Construction of 4/6 lane road from Choutala in Sirsa district in the state of Haryana to Rasiser in Bikaner district in the state of Rajasthan from CH (-0.300) km to 252.500 km. This is a part of Amritsar to Kandla Express Way under Bharatmala Pariyojana. Diversion of 63.6807 ha forest land in favour of National Highways Authority of India PIU Hanumangarh.
- Ref: Stage-I Compliance Report Rajasthan project (FP/RJ/ROAD/37034/2019), RO Ministry file No. 8B/Raj/06/25/2020/FC/854 dated 02.09.2020.

#### UNDERTAKING

5	Additional amount of the NPV of the diverted forest land, if any, becoming due after finalization of the same by the Hon'ble Supreme Court of India on	Furnished
	receipt of the report from the Expert Committee, shall be charged by the State Government from the User Agency. The User Agency shall furnish an undertaking to this effect.	Annexure-2

Place- Hanumangarh Date- 21.12.2020

DEPTH (TECM er (Tech) va MERTER, R MIT TOMPOL NHAU, PTU Hanumangarh

General Manager (Toch) & Project Director National Highway Authority of India

मुख्यालय : जी-5 एवं 6, संबटर- 10, द्वारबा, नई दिल्ली - 110075 : Corporate Office: G-5 & 6, Sector 10, Docarka, New Delhi-110075

Pg057



भारतीय राष्ट्रीय राजमार्ग प्राधिकरण (सडक परिवहन और राजमार्ग मंत्रालय) परियोजना कार्यान्वयन इकाई, हनुमानगढ् 191, कोर्ट रोड, नजदीक सिरी पुलिस स्टेशन, हनुमानगढ् जंक्शन- 335512 National Highways Authority of India (Ministry of Road Transport & Highways)

Project Implementation Unit, Hanumangarh

191, Court Road, Near City Police Sation,

Hanumangarh Junction,- 335512

दूरभाष / Phone : 01552-260069 ई-मेल/ E-mail : piuhanumangarh@nhai.org piuhanuman@gmail.com



स्वात् - शारत एक कदम लावहना की ओा

- Sub: Construction of 4/6 lane road from Choutala in Sirsa district in the state of Haryana to Rasiser in Bikaner district in the state of Rajasthan from CH (-0.300) km to 252.500 km. This is a part of Amritsar to Kandla Express Way under Bharatmala Pariyojana. Diversion of 63.6807 ha forest land in favour of National Highways Authority of India PIU Hanumangarh.
- Ref: Stage-I Compliance Report Rajasthan project (FP/RJ/ROAD/37034/2019), RO Ministry file No. 8B/Raj/06/25/2020/FC/854 dated 02.09.2020.

#### UNDERTAKING

6 User agency shall restrict the felling of trees to minimum In Compliance number in the diverted forest land and the trees shall be felled under the strict supervision of the State Forest Department and the cost of felling of trees shall be deposited by the User Agency with the State Forest Department.

> Place- Hanumangarh Date- 21.12.2020

प्रबन्धक (तक.)/ ger (Tech.) ुगानगन्त् भारारामा. प.बन.इं. NHAI, FIU. Hanumangarh

परियोत न निरंत्रक Project Director General Manager (Tech) & Project Director National Highway Authority of India

मुख्यालय : जी-5 एवं 6, सेक्टर- 10, द्वारका, नई दिल्ली - 110075 : Corporate Office: G-5 & 6, Sector-10, Dwarka, New Delhi-110075 :



भारतीय राष्ट्रीय राजमार्ग प्राधिकरण (सडक परिवहन और राजमार्ग मंत्रालय) परियोजना कार्यांचयन इकाई, हनुमानगढ् 191, कोर्ट रोड, नजदीक सिटी पुलिस स्टेशन, हनुमानगढ् जंबशन- 335512 दूरभाष / Phone : 01552-260069 ई-मेल/ E-mail : piuhanumangarh@nhai.org piuhanuman@gmail.com



National Highways Authority of India (Ministry of Road Transport & Highways) Project Implementation Unit, Hanumangarh 191, Court Road, Near City Police Sation, Hanumangarh Junction,- 335512

2020 07



- Sub: Construction of 4/6 lane road from Choutala in Sirsa district in the state of Haryana to Rasiser in Bikaner district in the state of Rajasthan from CH (-0.300) km to 252.500 km. This is a part of Amritsar to Kandla Express Way under Bharatmala Pariyojana. Diversion of 63.6807 ha forest land in favour of National Highways Authority of India PIU Hanumangarh.
- Ref: Stage-I Compliance Report Rajasthan project (FP/RJ/ROAD/37034/2019), RO Ministry file No. 8B/Raj/06/25/2020/FC/854 dated 02.09.2020.

#### UNDERTAKING

7	As far as possible maximum number of trees shall be	In Compliance
	translocated according to detailed scheme for	
	translocation of suitable plants prepared in consultation	
	with the State Forest Department and the cost for the	
	same shall be borne by the User Agency.	

Place- Hanumangarh Date- 21.12.2020

प्रबन्धक (तक.)/Manager (Tech.) भाराराप्रा. प.का.ई. लनुमानगढ़/

NHAI, PIU, Hanumangarh

**本/Broject Director** त्राधानगत् ।

General Manager (Tech) & Project Director National Highway Authority of India

मुख्यालय : जी-5 एवं 6, सेक्टर- 10, द्वारका, नई दिल्ली - 110075 : Corporate Office: G-5 & 6, Sector-10, Dwarka, New Delhi-110075 :



भारतीय राष्ट्रीय राजमार्ग प्राधिकरण सडक परिवहन और राजमार्ग मंत्रालय ) परियोजना कार्यान्वयन इकाई, हनुमानगढ 191, कोर्ट रोड, नजदीक मिटी पुलिम स्टेशन, हनुमानगढ जंवशन- 335512

दूरभाष / Phone : 01552-260069 ई-मेल/ E-mail : piuhanumangarh@nhai.org piuhanuman@gmail.com



प्रगति को पत्र पर अग्रमर

- National Highways Authority of India (Ministry of Road Transport & Highways) Project Implementation Unit, Hanumangarh 191, Court Road, Near City Police Sation, Hanumangarh Junction,- 335512
- Sub: Construction of 4/6 lane road from Choutala in Sirsa district in the state of Haryana to Rasiser in Bikaner district in the state of Rajasthan from CH (-0.300) km to 252.500 km. This is a part of Amritsar to Kandla Express Way under Bharatmala Pariyojana. Diversion of 63.6807 ha forest land in favour of National Highways Authority of India PIU Hanumangarh.
- Ref: Stage-I Compliance Report Rajasthan project (FP/RJ/ROAD/37034/2019), RO Ministry file No. 8B/Raj/06/25/2020/FC/854 dated 02.09.2020.

#### UNDERTAKING

8 Road side plantation shall be done according to a scheme In Compliance for Road side plantation as per IRC norms prepared in consultation with the State Forest Department and the cost for the same shall be borne by the user Agency.

> Place- Hanumangarh Date- 21.12.2020

प्रबन्धक (तक )// भाराराप्रा. प.का.ई. ग्नामानगढ/ NHAI, PIU Hanumangarh

Project Director i razara

General Manager (Tech) & Project Director National Highway Authority of India

मुख्यालय : जी-5 एवं 6, सेक्टर- 10, द्वारका, नई दिल्ली - 110075 : Corporate Office: G-5 & 6, Sector-10, Dwarka, New Delhi-110075 : Web: www.nhai.org.



भारतीय राष्ट्रीय राजमार्ग प्राधिकरण (सडक परिवहन और राजमार्ग मंत्रालय) परियोजना कार्याव्ययन इकाई, हनुमानगढ 191, कोर्ट रोड, नजवीक सिटी पुलिस स्टेशन, हनुमानगढ जंक्शन- 335512 National Highways Authority of India (Ministry of Road Transport & Highways) Project Implementation Unit, Hanumangarh 191, Court Road, Near City Police Sation,

Hanumangarh Junction,- 335512

दूरभाष / Phone : 01552-260069 ई-मेल/ E-mail : piuhanumangarh@nhai.org piuhanuman@gmail.com





- Sub: Construction of 4/6 lane road from Choutala in Sirsa district in the state of Haryana to Rasiser in Bikaner district in the state of Rajasthan from CH (-0.300) km to 252.500 km. This is a part of Amritsar to Kandla Express Way under Bharatmala Pariyojana. Diversion of 63.6807 ha forest land in favour of National Highways Authority of India PIU Hanumangarh.
- Ref: Stage-I Compliance Report Rajasthan project (FP/RJ/ROAD/37034/2019), RO Ministry file No. 8B/Raj/06/25/2020/FC/854 dated 02.09.2020.

#### UNDERTAKING

9	The complete compliance of the	FRA certificate for District Bikaner
	FRA, 2006 shall be ensured by way	(39.9826 Hactare) is herewith submitted and Hanumangarh and Sriganganagar will be submitted at the earliest when received from respective DC/DM offices. (Annuxure-7)

Place- Hanumangarh Date- 21.12.2020

प्रचन्धक (तक.) Manager (Tech.) भाराराप्रा. प.का.ई. र'नुमानगढ़/ NHAI, PIU. Hanumangarh

Project Director ATT THE SE General Manager (Tech) & Project Director National Highway Authority of India



भारतीय राष्ट्रीय राजमार्ग प्राधिकरण (सड़क परिवहन और राजमार्ग मंत्रालय) परियोजना कार्यान्वयन इकाई, हनुमानगढ् 191, कोर्ट रोड, नजदीक सिटी पुलिस स्टेशन, हनुमानगढ् जंक्शन- 335512

National Highways Authority of India



भारतमाला

प्रगति के पथ पर अग्रसर

द्रभाष / Phone : 01552-260069

ई-मेल/ E-mail : piuhanumangarh@nhai.org

स्वत्वर धारत एक कदय माण्डता की और (Ministry of Road Transport & Highways) Project Implementation Unit, Hanumangarh 191, Court Road, Near City Police Sation, Hanumangarh Junction,- 335512

- Sub: Construction of 4/6 lane road from Choutala in Sirsa district in the state of Haryana to Rasiser in Bikaner district in the state of Rajasthan from CH (-0.300) km to 252.500 km. This is a part of Amritsar to Kandla Express Way under Bharatmala Pariyojana. Diversion of 63.6807 ha forest land in favour of National Highways Authority of India PIU Hanumangarh.
- Ref: Stage-I Compliance Report Rajasthan project (FP/RJ/ROAD/37034/2019), RO Ministry file No. 8B/Raj/06/25/2020/FC/854 dated 02.09.2020.

#### UNDERTAKING

10	User agency shall raise strip plantation on both sides and	In Compliance
	central verge of the road as per the IRC norms.	

Place- Hanumangarh Date- 21.12.2020

प्रबन्धक (त Manager (Tech.) भाराराप्रा. प.का.ई. गनुमानगढ़/ NHAI, PIU, Hanumangarh

ufiginan anna/Project Director General Manager (Tech) & Project Director National Highway Authority of India

मुख्यालय : जी-5 एवं 6, सेक्टर- 10, द्वारका, नई दिल्ली - 110075 : Corporate Office: G-5 & 6, Sector-10, Dwarka, New Delhi-110075 :



( सड़क परिवहन और राजमार्ग मंत्रालय ) परियोजना कार्यान्वयन इकाई, हनुमानगढ् 191, कोर्ट रोड, नजदीक सिटी पुलिस स्टेशन, हनुमानगढ़ जंक्शन- 335512

दूरभाष / Phone : 01552-260069 ई-मेल/ E-mail : piuhanumangarh@nhai.org piuhanuman@gmail.com





National Highways Authority of India (Ministry of Road Transport & Highways) Project Implementation Unit, Hanumangarh 191, Court Road, Near City Police Sation, Hanumangarh Junction,- 335512

- Sub: Construction of 4/6 lane road from Choutala in Sirsa district in the state of Haryana to Rasiser in Bikaner district in the state of Rajasthan from CH (-0.300) km to 252.500 km. This is a part of Amritsar to Kandla Express Way under Bharatmala Pariyojana. Diversion of 63.6807 ha forest land in favour of National Highways Authority of India PIU Hanumangarh.
- Ref: Stage-I Compliance Report Rajasthan project (FP/RJ/ROAD/37034/2019), RO Ministry file No. 8B/Raj/06/25/2020/FC/854 dated 02.09.2020.

### UNDERTAKING

11	Speed regulating signage will be erected along the road at	In Compliance
	regular intervals in the Protected Areas/Forest Areas.	

Place- Hanumangarh Date- 21.12.2020

प्रवन्धक (तक.)/Manager (Tech.) भारायाः प.का.ई. गनमानगढ/

NHAI, FIU, Hanumangarh

lect Director 111111111

General Manager (Fech) & Project Director National Highway Authority of India

मुख्यालय : जी-5 एवं 6, सेक्टर- 10, द्वारका, नई दिल्ली - 110075 : Corporate Office: G-5 & 6, Sector-10, Dwarka, New Delhi-110075 : Web: www.nhai.org.



भारतीय राष्ट्रीय राजमार्ग प्राधिकरण (सडक परिवहन और राजमार्ग मंत्रालय) परियोजना कार्थान्वयन इकाई, हनुमानगढ् 191, कोर्ट रोड, नजदीक सिटी पुलिस स्टेशन, हनुमानगढ् जंक्शन- 335512 दूरभाष / Phone : 01552-260069 ई-मेल/ E-mail : piuhanumangarh@nhai.org piuhanuman@gmail.com



भारतमाला प्रगति के पश्च पर अग्रसर

in.

National Highways Authority of India (Ministry of Road Transport & Highways) Project Implementation Unit, Hanumangarh 191, Court Road, Near City Police Sation, Hanumangarh Junction,- 335512

- Sub: Construction of 4/6 lane road from Choutala in Sirsa district in the state of Haryana to Rasiser in Bikaner district in the state of Rajasthan from CH (-0.300) km to 252.500 km. This is a part of Amritsar to Kandla Express Way under Bharatmala Pariyojana. Diversion of 63.6807 ha forest land in favour of National Highways Authority of India PIU Hanumangarh.
- Ref: Stage-I Compliance Report Rajasthan project (FP/RJ/ROAD/37034/2019), RO Ministry file No. 8B/Raj/06/25/2020/FC/854 dated 02.09.2020.

#### UNDERTAKING

12	The user agency shall provide suitable under/over pass	In Compliance	as
	in Protected Area/Forest Area as per recommendations	per norms	if
	of CWLW/NBWL/FAC/REC.	required	
		31	

Place- Hanumangarh Date- 21.12.2020

प्रबन्धक (तक)/M Tager (Tech.) भाराराप्रा. प.का.ई. गनमानगढ/ NHAI, PIU Hanumangarh

Project Director General Manager (Tech) & Project Director National Highway Authority of India

मुख्यालय : जी-5 एवं 6, सेक्टर- 10, द्वारका, नई दिल्ली - 110075 : Corporate Office: G-5 & 6, Sector-10, Dwarka, New Delhi-110075 :

Pq064



भारतीय राष्ट्रीय राजमार्ग प्राधिकरण (सडक परिवहन और राजमार्ग मंत्रालय) परियोजना कार्यान्वयन इकाई, हनुमानगढ 191, कोर्ट रोड, नजदीक सिटी पुलिस स्टेशन, हनुमानगढ जंक्शन- 335512 National Highways Authority of India दूरभाष / Phone : 01552-260069 ई-मेल/ E-mail : piuhanumangarh@nhai.org piuhanuman@gmail.com



National Highways Authority of India (Ministry of Road Transport & Highways) Project Implementation Unit, Hanumangarh 191, Court Road, Near City Police Sation, Hanumangarh Junction,- 335512



- Sub: Construction of 4/6 lane road from Choutala in Sirsa district in the state of Haryana to Rasiser in Bikaner district in the state of Rajasthan from CH (-0.300) km to 252.500 km. This is a part of Amritsar to Kandla Express Way under Bharatmala Pariyojana. Diversion of 63.6807 ha forest land in favour of National Highways Authority of India PIU Hanumangarh.
- Ref: Stage-I Compliance Report Rajasthan project (FP/RJ/ROAD/37034/2019), RO Ministry file No. 8B/Raj/06/25/2020/FC/854 dated 02.09.2020.

#### UNDERTAKING

13	User Agency shall obtain Environmental Clearance	In Compliance, EC for the
	as per the provisions of the Environmental	project is received and is
	(Protection) Act, 1986, if applicable.	attached as Annexure-3

Place- Hanumangarh Date- 21.12.2020

प्रयन्धक (तक.) Manager (Tech.) भाराराप्रा. प.का.ई. लन्मानगढ/ NHAI, PIU. Hanumangarh

परियोजना निर्णक/Project Director भागरण्या प्रेर्ट्स इन्द्रमनगढ General Mähågër (Tech) & Project Director National Highway Authority of India

मुख्यालय : जी-5 एवं 6, सेक्टर- 10, द्वारका, नई दिल्ली - 110075 : Corporate Office: G-5 & 6, Sector-10, Dwarka, New Delhi-110075 :

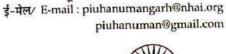


भारतीय राष्ट्रीय राजमार्ग प्राधिकरण ( सडक परिवहन और राजमार्ग मंत्रालय ) परियोजना कार्यावयन इकाई, हनुमानगढ 191, कोर्ट रोड, नजदीक सिटी पुलिस स्टेशन, हनुमानगढ जंक्शन- 335512

National Highways Authority of India (Ministry of Road Transport & Highways) Project Implementation Unit, Hanumangarh

191, Court Road, Near City Police Sation,

Hanumangarh Junction,- 335512



दूरभाष / Phone : 01552-260069



- Sub: Construction of 4/6 lane road from Choutala in Sirsa district in the state of Haryana to Rasiser in Bikaner district in the state of Rajasthan from CH (-0.300) km to 252.500 km. This is a part of Amritsar to Kandla Express Way under Bharatmala Pariyojana. Diversion of 63.6807 ha forest land in favour of National Highways Authority of India PIU Hanumangarh.
- Ref: Stage-I Compliance Report Rajasthan project (FP/RJ/ROAD/37034/2019), RO Ministry file No. 8B/Raj/06/25/2020/FC/854 dated 02.09.2020.

#### UNDERTAKING

14	The layout plan of the proposal shall not be changed	In Compliance
	without prior approval of Central Government.	

Place- Hanumangarh Date- 21.12.2020

प्रबन्धक (तक.) 🕰 ager (Tech.) भारारात्रा. प.का.ई. ग्लुमानगढ़/ NHAI, PIU Hanumangarh

Project Director त्रधानगत् / भागगणा गतः General Manager (Teph) & Broject Director National Highway Authority of India

मुख्यालय : जी-5 एवं 6, सेक्टर- 10, द्वारका, नई दिल्ली - 110075 : Corporate Office: G-5 & 6, Sector-10, Dwarka, New Delhi-110075 :



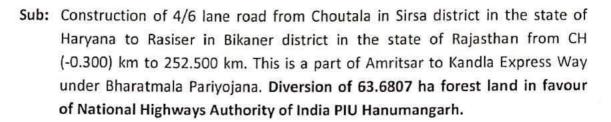
भारतीय राष्ट्रीय राजमार्ग प्राधिकरण ( सड़क परिवहन और राजमार्ग मंत्रालय ) परियोजना कार्यान्वयन इकाई, हनुमानगढ 191, कोर्ट रोड, नजदीक सिटी पुलिस स्टेशन, हनुमानगढ जंवशन- 335512 National Highways Authority of India (Ministry of Road Transport & Highways)

Project Implementation Unit, Hanumangarh 191, Court Road, Near City Police Sation,

Hanumangarh Junction,- 335512

दूरभाष / Phone : 01552-260069 ई-मेल/ E-mail : piuhanumangarh@nhai.org piuhanuman@gmail.com





Ref: Stage-I Compliance Report – Rajasthan project (FP/RJ/ROAD/37034/2019), RO Ministry file No. 8B/Raj/06/25/2020/FC/854 dated 02.09.2020.

#### UNDERTAKING

15	No labour camp shall be established on the forest land.	In Compliance

Place- Hanumangarh Date- 21.12.2020

प्रबन्धक (तक.)/Manager (Tech.) भाराराप्रा. प.का.ई. लन्मानगढ/ NHAI, PIU Hanumangarh

Project Director General Manager (Tech) & Project Director National Highway Authority of India



भारतीय राष्ट्रीय राजमार्ग प्राधिकरण सडक परिवहन और राजमार्ग मंत्रालय ) परियोजना कार्यान्वयन इकाई, हनुमानगढ् 191, कोर्ट रोड, नजदीक सिटी पुलिस स्टेशन, हनुमानगढ् जंक्शन- 335512 National Highways Authority of India (Ministry of Road Transport & Highways) Project Implementation Unit, Hanumangarh

दरभाष / Phone : 01552-260069 ई-मेल/ E-mail : piuhanumangarh@nhai.org piuhanuman@gmail.com



191, Court Road, Near City Police Sation, Hanumangarh Junction,- 335512



- Sub: Construction of 4/6 lane road from Choutala in Sirsa district in the state of Haryana to Rasiser in Bikaner district in the state of Rajasthan from CH (-0.300) km to 252.500 km. This is a part of Amritsar to Kandla Express Way under Bharatmala Pariyojana. Diversion of 63.6807 ha forest land in favour of National Highways Authority of India PIU Hanumangarh.
- Ref: Stage-I Compliance Report Rajasthan project (FP/RJ/ROAD/37034/2019), RO Ministry file No. 8B/Raj/06/25/2020/FC/854 dated 02.09.2020.

#### UNDERTAKING

Sufficient firewood, preferably the alternate fuel, shall be In Compliance 16 provided by the User Agency to the labourer after purchasing the same from the State Forest Department or the Forest Development Corporation or any other legal source or alternate fuel.

> Place- Hanumangarh Date- 21.12.2020

प्रबन्धक (तक.)/Manager (Tech.) भाराराप्रा. प.का.ई. गन्मानगढ/ NHAI, FIU. Hanumangarh

Project Director भागगण पता है General Manager (Tech) & Project Director National Highway Authority of India

मुख्यालय : जी-5 एवं 6, सेक्टर- 10, द्वारका, नई दिल्ली - 110075 : Web: www.nhai.org. Corporate Office: G-5 & 6, Sector-10, Dwarka, New Delhi-110075 :

Pq068



भारतीय राष्ट्रीय राजमार्ग प्राधिकरण ( सडक परिवहन और राजमार्ग मंत्रालय ) परियोजना कार्यान्ययन इकाई, हनुमानगढ 191, कोर्ट रोड, नजदीक सिटी पुलिस स्टेशन, हनुमानगढ जंक्शन- 335512

), काट राड, नजदाक ासटो पुलिस स्टेशन, हनुमानगढ जक्शन- 335512 ational Highways Authority of Ind



दूरभाष / Phone : 01552-260069 ई-मेल/ E-mail : piuhanumangarh@nhai.org piuhanuman@gmail.com

भारतमाला

प्रगति को पछ पर अग्रसर



National Highways Authority of India (Ministry of Road Transport & Highways) Project Implementation Unit, Hanumangarh 191, Court Road, Near City Police Sation, Hanumangarh Junction,- 335512

- Sub: Construction of 4/6 lane road from Choutala in Sirsa district in the state of Haryana to Rasiser in Bikaner district in the state of Rajasthan from CH (-0.300) km to 252.500 km. This is a part of Amritsar to Kandla Express Way under Bharatmala Pariyojana. Diversion of 63.6807 ha forest land in favour of National Highways Authority of India PIU Hanumangarh.
- Ref: Stage-I Compliance Report Rajasthan project (FP/RJ/ROAD/37034/2019), RO Ministry file No. 8B/Raj/06/25/2020/FC/854 dated 02.09.2020.

### UNDERTAKING

17 The boundary of the diverted forest land shall be suitably In Compliance demarcated on ground at the project cost, as per the directions of the concerned Divisional Forest Officer.

Place- Hanumangarh Date- 21.12.2020

प्रबन्धक (ते r.) Manager (Tech.) भाराया. प.का.ई. "नुमानगढ/

NHAI, PIU. Hanumangarh

Project Director

General Manager, (Tech) & Project Director National Highway Authority of India

मुख्यालय : जी-5 एवं 6, सेक्टर- 10, द्वारका, नई दिल्ली - 110075 : Corporate Office: G-5 & 6, Sector-10, Dwarka, New Delhi-110075 :

Pq069



भारतीय राष्ट्रीय राजमार्ग प्राधिकरण (सडक परिवहन और राजमार्ग मंत्रालय) परियोजना कार्यांचयन इकाई, हनुमानगढ् 191, कोर्ट रोड, नजदीक सिटी पुलिस स्टेशन, हनुमानगढ् जंक्शन- 335512 National Highways Authority of India (Ministry of Road Transport & Highways) Project Implementation Unit, Hanumangarh

191, Court Road, Near City Police Sation,

Hanumangarh Junction,- 335512

दूरभाष / Phone : 01552-260069 ई-मेल/ E-mail : piuhanumangarh@nhai.org piuhanuman@gmail.com





1

Sub: Construction of 4/6 lane road from Choutala in Sirsa district in the state of Haryana to Rasiser in Bikaner district in the state of Rajasthan from CH (-0.300) km to 252.500 km. This is a part of Amritsar to Kandla Express Way under Bharatmala Pariyojana. Diversion of 63.6807 ha forest land in favour of National Highways Authority of India PIU Hanumangarh.

Ref: Stage-I Compliance Report – Rajasthan project (FP/RJ/ROAD/37034/2019), RO Ministry file No. 8B/Raj/06/25/2020/FC/854 dated 02.09.2020.

#### UNDERTAKING

No additional or new path will be constructed inside the forest area for transportation of construction materials	In Compliance	
for execution of the project work.		

Place- Hanumangarh Date- 21.12.2020

प्रवन्धक (तम्) uanager (Tech.) भाराराप्रा. प.का.ई. एनुमानगढ़/ NHAI, FIU Hanumangarh

Project Director TE

General Mänager (Tech) & Project Director National Highway Authority of India

मुख्यालय : जी-5 एवं 6, सेक्टर- 10, द्वारका, नई दिल्ली - 110075 : Corporate Office: G-5 & 6, Sector-10, Dwarka, New Delhi-110075 :



भारतीय राष्ट्रीय राजमार्ग प्राधिकरण (सडक परिवहन और राजमार्ग मंत्रालय) परियोजना कार्यांचयन इकाई, हनुमानगढ 191, कोर्ट रोड, नजदीक सिटी पुलिस स्टेशन, हनुमानगढ जंक्शन- 335512 National Highways Authority of India दूरभाष / Phone : 01552-260069 ई-मेल/ E-mail : piuhanumangarh@nhai.org piuhanuman@gmail.com



(Ministry of Road Transport & Highways) Project Implementation Unit, Hanumangarh 191, Court Road, Near City Police Sation, Hanumangarh Junction,- 335512



- Sub: Construction of 4/6 lane road from Choutala in Sirsa district in the state of Haryana to Rasiser in Bikaner district in the state of Rajasthan from CH (-0.300) km to 252.500 km. This is a part of Amritsar to Kandla Express Way under Bharatmala Pariyojana. Diversion of 63.6807 ha forest land in favour of National Highways Authority of India PIU Hanumangarh.
- Ref: Stage-I Compliance Report Rajasthan project (FP/RJ/ROAD/37034/2019), RO Ministry file No. 8B/Raj/06/25/2020/FC/854 dated 02.09.2020.

#### UNDERTAKING

The period of diversion under this approval shall be co- terminus with the period of lease to be granted in favour of the user agency or the project life, whichever is less.	In Compliance	
of the user ugency of the project and		

Place- Hanumangarh Date- 21.12.2020

प्रवन्धक (तर्फ.)/Manager (Tech.) भाराराप्रा. प.का.ई. तनुमानगढ़/ NHAI, PIU. Hanumangarh

Ta Project Director पणियोजनार General Manager (Texh) & Project Director National Highway Authority of India

मुख्यालय : जी-5 एवं 6, सेक्टर- 10, द्वारका, नई दिल्ली - 110075 : Corporate Office: G-5 & 6, Sector-10, Dwarka, New Delhi-110075 :



( सड़क परिवहन और राजमार्ग मंत्रात्नय ) परियोजना कार्यात्वयन इकाई, हनुमानगढ़ 191, कोर्ट रोड, नजदीक सिटी पुलिस स्टेशन, हनुमानगढ़ जंक्शन- 335512

Project Implementation Unit, Hanumangarh 191, Court Road, Near City Police Sation,

Hanumangarh Junction,- 335512

National Highways Authority of India (Ministry of Road Transport & Highways)



piuhanuman@gmail.com

द्रभाष / Phone : 01552-260069

ई-मेल/ E-mail : piuhanumangarh@nhai.org

भारतमाला प्रगति को पत्र पर अग्रसर



- Sub: Construction of 4/6 lane road from Choutala in Sirsa district in the state of Haryana to Rasiser in Bikaner district in the state of Rajasthan from CH (-0.300) km to 252.500 km. This is a part of Amritsar to Kandla Express Way under Bharatmala Pariyojana. Diversion of 63.6807 ha forest land in favour of National Highways Authority of India PIU Hanumangarh.
- Ref: Stage-I Compliance Report Rajasthan project (FP/RJ/ROAD/37034/2019), RO Ministry file No. 8B/Raj/06/25/2020/FC/854 dated 02.09.2020.

### UNDERTAKING

	The forest land shall not be used for any purpose other	In Compliance	
20	The forest land shall hot be used for any purpose other		
	than that specified in the project proposal.		

Place- Hanumangarh Date- 21.12.2020

Hanager (Tech.) प्रबन्धक (तक) भारतप्रा. प.का.इं. "नुमानगढ़/ NHAI, FIU Hanumangarh

ufraisa frite Project Director General Manager (Tech) & Project Director National Highway Authority of India

मुख्यालय : जी-5 एवं 6, सेक्टर- 10, द्वारका, नई दिल्ली - 110075 : Corporate Office: G-5 & 6, Sector-10, Dwarka, New Delhi-110075 :



भारतीय राष्ट्रीय राजमार्ग प्राधिकरण (सडक परिवहन और राजमार्ग मंत्रालय) परिवेल्ग कार्यालयन इकाई, इनुयानगढ 191, कोर्ट गेड, नज्दीक थिटी यूलिय स्ट्रेलन, इनुयानगढ जंज्जन, 335512 National Highways Authority of India द्राधात / Phone 01552-260069 ई-मेल/ E-mail : piuhanumangarh@nhai.org piuhanuman@gmail.com





- (Ministry of Road Transport & Highways) Project Implementation Unit, Hanumangarh 191, Court Road, Near City Police Sation, Hanumangarh Junction,- 335512
- Sub: Construction of 4/6 lane road from Choutala in Sirsa district in the state of Haryana to Rasiser in Bikaner district in the state of Rajasthan from CH (-0.300) km to 252.500 km. This is a part of Amritsar to Kandla Express Way under Bharatmala Pariyojana. Diversion of 63.6807 ha forest land in favour of National Highways Authority of India PIU Hanumangarh.
- Ref: Stage-I Compliance Report Rajasthan project (FP/RJ/ROAD/37034/2019), RO Ministry file No. 8B/Raj/06/25/2020/FC/854 dated 02.09.2020.

### UNDERTAKING

21 The forest land proposed to be diverted shall under no circumstances be transferred to any other agencies, department or person without prior approval of Govt. of India.

> Place- Hanumangarh Date- 21.12.2020

प्रयन्तक ( तन Manager (Tech) אונוזינו. א שו ל ייועומינו. NHAI, PIU Hanumangash

roject Director

General Manager (Teck) & Project Director National Highway Authority of India

मुख्यालय : जी-5 एवं 6, मेक्टर- 10, द्वारका, नई दिल्ली - 110075 : Web: www.nhai.org. Corporate Office: G-5 & 6, Sector-10, Dwarka, New Delhi-110075



भारतीय राष्ट्रीय राजमार्ग प्राधिकरण (सडक परिवहन और राजमार्ग मंत्रालय) <sup>परियोजना कार्यान्वयन इकाई, हनुमानगढ् <sup>191, कोर्ट</sup> रोड, नजदीक सिटी पुलिस स्टेशन, हनुमानगढ जंक्शन- 335512 National Highways Authority of India</sup> दूरभाष / Phone : 01552-260069 ई-मेल/ E-mail : piuhanumangarh@nhai.org piuhanuman@gmail.com





(Ministry of Road Transport & Highways) Project Implementation Unit, Hanumangarh 191, Court Road, Near City Police Sation, Hanumangarh Junction,- 335512

- Sub: Construction of 4/6 lane road from Choutala in Sirsa district in the state of Haryana to Rasiser in Bikaner district in the state of Rajasthan from CH (-0.300) km to 252.500 km. This is a part of Amritsar to Kandla Express Way under Bharatmala Pariyojana. Diversion of 63.6807 ha forest land in favour of National Highways Authority of India PIU Hanumangarh.
- Ref: Stage-I Compliance Report Rajasthan project (FP/RJ/ROAD/37034/2019), RO Ministry file No. 8B/Raj/06/25/2020/FC/854 dated 02.09.2020.

### UNDERTAKING

DFO should submit a certificate, certifying that no work has been executed in violation of Forest (Conservation) Act, 1980 in the said proposal.	In Compliance

Place- Hanumangarh Date- 21.12.2020

प्रयन्धक (तक.)/Manager (Tech.) भाराया. प.का.ई. ननुमानगढ/

NHAI, PIU, Hanumangarh

परियोजना कि Project Director भारतनार: य.क. ्रम्सनगढ General Mamager (Tech) & Project Director National Highway Authority of India

मुख्यालय : जी-5 एवं 6, सेक्टर- 10, द्वारका, नई दिल्ली - 110075 : Corporate Office: G-5 & 6, Sector-10, Dwarka, New Delhi-110075 :

Pq074


Scanned with CamScanner



भारतीय राष्ट्रीय राजमार्ग प्राधिकरण (सडक परिवहन और राजमार्ग मंत्रालय)

परियोजना कार्यान्वयन इकाई, हनुमानगढ 191, कोर्ट रोड, नजदीक सिटी पुलिस स्टेशन, हनुमानगढ जंक्शन- 335512

National Highways Authority of India



दूरभाष / Phone : 01552-260069

(Ministry of Road Transport & Highways) Project Implementation Unit, Hanumangarh 191, Court Road, Near City Police Sation, Hanumangarh Junction,- 335512 भारतमाला प्रगति के पथ पर अग्रसर

- Sub: Construction of 4/6 lane road from Choutala in Sirsa district in the state of Haryana to Rasiser in Bikaner district in the state of Rajasthan from CH (-0.300) km to 252.500 km. This is a part of Amritsar to Kandla Express Way under Bharatmala Pariyojana. Diversion of 63.6807 ha forest land in favour of National Highways Authority of India PIU Hanumangarh.
- Ref: Stage-I Compliance Report Rajasthan project (FP/RJ/ROAD/37034/2019), RO Ministry file No. 8B/Raj/06/25/2020/FC/854 dated 02.09.2020.

### UNDERTAKING

	Violation of any of these conditions will amount to violation of Forest (Conservation) Act, 1980 and action would be taken as per the MoEF&CC Guideline F.No. 11-42/2017-FC dated: 29.01.2018.		
--	--	--	--

Place- Hanumangarh Date- 21.12.2020

प्रबन्धक (तक.)/Manager (Tech.) भारारात्रा. प.का.ई. त'नुमानगढ़/ NHAI, PIU. Hanumangarh

₹/Project Director वतत MALIN General Mähåger (Tech) & Project Director National Highway Authority of India

मुख्यालय : जी-5 एवं 6, सेक्टर- 10, द्वारका, नई दिल्ली - 110075 : Corporate Office: G-5 & 6, Sector-10, Dwarka, New Delhi-110075 :



भारतीय राष्ट्रीय राजमार्ग प्राधिकरण ( सडक परिवहन और राजमार्ग मंत्रालय )

परियोजना कार्यान्वयन इकाई, हनुमानगढ 191, कोर्ट रोड, नजदीक सिटी पुलिस स्टेशन, हनुमानगढ जंक्शन- 335512

National Highways Authority of India



(Ministry of Road Transport & Highways) Project Implementation Unit, Hanumangarh 191, Court Road, Near City Police Sation, Hanumangarh Junction,- 335512 दूरभाष / Phone : 01552-260069 ई-मेल/ E-mail : piuhanumangarh@nhai.org piuhanuman@gmail.com



- Sub: Construction of 4/6 lane road from Choutala in Sirsa district in the state of Haryana to Rasiser in Bikaner district in the state of Rajasthan from CH (-0.300) km to 252.500 km. This is a part of Amritsar to Kandla Express Way under Bharatmala Pariyojana. Diversion of 63.6807 ha forest land in favour of National Highways Authority of India PIU Hanumangarh.
- Ref: Stage-I Compliance Report Rajasthan project (FP/RJ/ROAD/37034/2019), RO Ministry file No. 8B/Raj/06/25/2020/FC/854 dated 02.09.2020.

### UNDERTAKING

	Before the sanction of this project, user agency must take approval from State Government as per Aravali Notification dated: 07.05.1992.	road does not pass through
--	---	----------------------------

Place- Hanumangarh Date- 21.12.2020

प्रवन्धक (तक.)/Manager (Tech.) भारारात्रा. प.का.ई. गन्मानगढ़/ NHAI, PIU. Hanumangarh

The poject Director 21177 जान /

General Manager (Tech) & Project Director National Highway Authority of India

मुख्यालय : जी-5 एवं 6, सेक्टर- 10, द्वारका, नई दिल्ली - 110075 : Corporate Office: G-5 & 6, Sector-10, Dwarka, New Delhi-110075 :

Pg076

Scanned with CamScanner



( सड़क परिवहन और राजमार्ग मंत्रालय ) परियोजना कार्याच्ययन इकाई, हनुमानगढ 191, कोर्ट रोड, नजदीक सिटी पुलिस स्टेशन, हनुमानगढ़ जंक्शन- 335512

National Highways Authority of India



दूरभाष / Phone: 01552-260069

piuhanuman@gmail.com

ई-मेल/ E-mail : piuhanumangarh@nhai.org

(Ministry of Road Transport & Highways) Project Implementation Unit, Hanumangarh 191, Court Road, Near City Police Sation, Hanumangarh Junction, - 335512

- Sub: Construction of 4/6 lane road from Choutala in Sirsa district in the state of Haryana to Rasiser in Bikaner district in the state of Rajasthan from CH (-0.300) km to 252.500 km. This is a part of Amritsar to Kandla Express Way under Bharatmala Pariyojana. Diversion of 63.6807 ha forest land in favour of National Highways Authority of India PIU Hanumangarh.
- Ref: Stage-I Compliance Report Rajasthan project (FP/RJ/ROAD/37034/2019), RO Ministry file No. 8B/Raj/06/25/2020/FC/854 dated 02.09.2020.

### UNDERTAKING

The Project Proponent (NHAI) must allow free movement of vehicles of the Forest Department on official duty.	In Compliance as per NHAI rules and guidelines for Toll collection.
movement of vehicles of the Forest Department	ACCOMPTING STREET

Place- Hanumangarh Date- 21.12.2020

प्रबन्धक (तक. Manager (Tech.) भाराराप्रा. प.का.ई. लनुमानगढ़/ NHAI, PIU. Hanumangarh

परियोजना वि Project Director

General Manager (Tech) Renoject Director National Highway Authority of India

मुख्यालय : जी-5 एवं 6, सेक्टर- 10, द्वारका, नई दिल्ली - 110075 : Corporate Office: G-5 & 6, Sector-10, Dwarka, New Delhi-110075 :

Pq077



and and a

भारतीय राष्ट्रीय राजमार्ग प्राधिकरण ( सडक परिवहन और राजमार्ग मंत्रालय ) <sup>परियोजना कार्याचयन इकाई, हनुमानगढ 191, कोर्ट रोड, नजदीक सिटी पुलिस स्टेशन, हनुमानगढ जंक्शन- 335512 National Highways Authority of India (Ministry of Road Transport & Highways) Project Implementation Unit, Hanumangarh 191, Court Road, Near City Police Sation,</sup>

Hanumangarh Junction,- 335512

दूरभाष / Phone : 01552-260069 ई-मेल/ E-mail : piuhanumangarh@nhai.org piuhanuman@gmail.com



भारतमाला प्रगति के पध पर अग्रसर

- Sub: Construction of 4/6 lane road from Choutala in Sirsa district in the state of Haryana to Rasiser in Bikaner district in the state of Rajasthan from CH (-0.300) km to 252.500 km. This is a part of Amritsar to Kandla Express Way under Bharatmala Pariyojana. Diversion of 63.6807 ha forest land in favour of National Highways Authority of India PIU Hanumangarh.
- Ref: Stage-I Compliance Report Rajasthan project (FP/RJ/ROAD/37034/2019), RO Ministry file No. 8B/Raj/06/25/2020/FC/854 dated 02.09.2020.

### UNDERTAKING

26 Any other condition that the Ministry of Environment, Forests & Climate Change may stipulate from time to time in the interest of conservation, protection and development of forests & wildlife.

> Place- Hanumangarh Date- 21.12.2020

प्रयन्धक (तेवने)/Manager (Tech.) भाराराप्रा. प.का.ई. हर्नुमानगढ़/ NHAI, PIU, Hanumangarh

Profect Director परियोजना General Manager (Teon) & Project Director National Highway Authority of India

मुख्यालय : जी-5 एवं 6, सेक्टर- 10, द्वारका, नई दिल्ली - 110075 : Corporate Office: G-5 & 6, Sector-10, Dwarka, New Delhi-110075 :



भारतीय राष्ट्रीय राजमार्ग प्राधिकरण सड़क परिवहन और राजमार्ग मंत्रालय ) परियोजना कार्यान्वयन इकाई, हनुमानगढ् 191, कोर्ट रोड, नजदीक सिटी पुलिस स्टेशन, हनुमानगढ् जंक्शन- 335512

ई-मेल/ E-mail : piuhanumangarh@nhai.org piuhanuman@gmail.com

National Highways Authority of India



(Ministry of Road Transport & Highways) Project Implementation Unit, Hanumangarh 191, Court Road, Near City Police Sation, Hanumangarh Junction,- 335512



दूरभाष / Phone : 01552-260069

- Sub: Construction of 4/6 lane road from Choutala in Sirsa district in the state of Haryana to Rasiser in Bikaner district in the state of Rajasthan from CH (-0.300) km to 252.500 km. This is a part of Amritsar to Kandla Express Way under Bharatmala Pariyojana. Diversion of 63.6807 ha forest land in favour of National Highways Authority of India PIU Hanumangarh.
- Ref: Stage-I Compliance Report Rajasthan project (FP/RJ/ROAD/37034/2019), RO Ministry file No. 8B/Raj/06/25/2020/FC/854 dated 02.09.2020.

### UNDERTAKING

|--|--|--|

Place- Hanumangarh Date- 21.12.2020

प्रबन्धक (तक.)/Manager (Tech.) भाराराप्रा. प.का.ई. लनुमानगढ़/ NHAI, PIU. Hanumangarh

क Project Director General Manager (Tech & Project Director National Highway Authority of India

मुख्यालय : जी-5 एवं 6, सेक्टर- 10, द्वारका, नई दिल्ली - 110075 : Web: www.nhai.org. Corporate Office: G-5 & 6, Sector-10, Dwarka, New Delhi-110075 :

Pq079



( सङ्क परिखहन और राजमार्ग मंत्रालय ) पथित्रेन कार्यालयन इकाई, हनुमानगढ़ 191, कोर्ट गेह, नजटीक मिटी पुलिस स्टेशन, हनुमानगढ़ संकान- 335512

Hanumangarh Junction, - 335512

National Highways Authority of India (Ministry of Road Transport & Highways) Project Implementation Unit, Hanumangarh 191, Court Road, Near City Police Sation, द्राभाष / Phone 01552-260069 ई.मेल/ E-mail · piuhanumangarh@nhai.org piuhanuman@gmail.com



- Sub: Construction of 4/6 lane road from Choutala in Sirsa district in the state of Haryana to Rasiser in Bikaner district in the state of Rajasthan from CH (-0.300) km to 252.500 km. This is a part of Amritsar to Kandla Express Way under Bharatmala Pariyojana. Diversion of 63.6807 ha forest land in favour of National Highways Authority of India PIU Hanumangarh.
- Ref: Stage-I Compliance Report Rajasthan project (FP/RJ/ROAD/37034/2019), RO Ministry file No. 8B/Raj/06/25/2020/FC/854 dated 02.09.2020.

### UNDERTAKING

28	The compliance report	shall	be	uploaded	on	In Compliance The said
20	e-portal (https://parivesh	nic,in)				report is uploaded on PARIVESH.

Place- Hanumangarh Date- 21.12.2020

प्रबन्धक (त Manager (Tech.) भारायमा. प. वत. ई. तन्मानगढ/ NHAI, PIU Hanumangarh

oject Director General Manager (Tech) & Project Director

National Highway Authority of India

मुख्यालय : जी-5 एवं 6, मेक्टर- 10, द्वारका, नई दिल्ली - 110075 : Corporate Office: G-5 & 6, Sector-10, Dwarka, New Delhi-110075 :



This is to Certify that I, Sh.Mohammad Safi, GM Technical and Project Director- NHAI PIU Hanumangarh, Rajasthan, resident of Uttar Pradesh is the official delegated by National Highway Authority of India, Government of India, to implement the said project in the state of Rajasthan.

And that NHAI agrees to abide by the terms and conditions of the Stage-I compliance document issued by the MoEFCC vide its letter file No. 8B/Raj/06/25/2020/FC/854 dated 02.09.2020.

nager (Tech.) प्रबन्धक (तक.) Ma भाराराप्रा. प.का.इ. टनमानगढ/ NHAI, PIU, Hanumangarh

Pg081

1

13

roject Director MUMMIN A.F. 1-11-11-NHAL D Hanumangarh

# Stage-I Compliance Report – Rajasthan (FP/RJ/ROAD/37034/2019)

SI.	Stage-I points	NHAI / User Agency Compliance
[	Legal Status of the forest land shall remain unchanged.	In Compliance
2	Compensatory afforestation shall be taken up by the Forest Department over 127.5152 ha degraded forest land (Compartment/Khasra No. 1 Village Chak 329.700 RD & 244 RD, Tehsil Lunkaransar, District-Bikaner), (Compartment/Khasra No. 1, Village Sonari Meghsinghpura, Tehsil Nohar, District Hanumangarh), (Compartment/Khasra No. 3PPN, Village 3PPN, Tehsil Suratgarh, District-Sriganganagar) at the cost of the user agency. As far as possible, a mixture of local indigenous species shall be planted and monoculture of any species may be avoided.	
3	The cost of compensatory afforestation at the prevailing wage rate as per compensatory afforestation scheme and the cost of survey, demarcation and erection of permanent pillars if required on the CA land shall be deposited in advance with the Forest Department by the projec authority. The CA will be maintained for 10 years. The scheme may include appropriate provision for anticipated cost increase for works scheduled for subsequent years.	the approved CA scheme and demand notes raised by t concerned DCF's.
4	The State Government shall charge the Net Present Valu (NPV) for the 63.6807 ha. forest area to be diverted und this proposal from the user agency as per the orders of th Hon'ble Supreme Court of India dated: 30/10/200 01/08/2003, 28/03/2008, 24/04/2008 and 09/05/2008 IA No. 566 in WP (C) No. 202/1995 and as per t guidelines issued by the Ministry vide letters No. 1/1998-FC (Pt.II) dated: 18.09.2003, as well as letter N 5-2/2006-FC dated: 03/10/2006 and 5-3/2007-FC date 05/02/2009 in this regard.	er the approved CA ne scheme and deman 2, notes raised b in concerned DCF's. he 5- CA, NPV, Pillar fixin lo. cost, etc. already
landari e	Release ( day ) ( ranader ( lecu ) alizati	Pit Harymangarh

project

Pg082

5	Additional amount of the NPV of the diverted forest land, if any, becoming due after finalization of the same by the Hon'ble Supreme Court of India on receipt of the report from the Expert Committee, shall be charged by the State Government from the User Agency. The User Agency shall furnish an undertaking to this effect.	Undertaking Furnished Annexure-2
6	User agency shall restrict the felling of trees to minimum number in the diverted forest land and the trees shall be felled under the strict supervision of the State Forest Department and the cost of felling of trees shall be deposited by the User Agency with the State Forest Department.	In Compliance
7	As far as possible maximum number of trees shall be trans located according to detailed scheme for translocation of suitable plants prepared in consultation with the State Forest Department and the cost for the same shall be borne by the User Agency.	In Compliance
8	Road side plantation shall be done according to a scheme for Road side plantation as per IRC norms prepared in consultation with the State Forest Department and the cost for the same shall be borne by the user Agency.	In Compliance
9	The complete compliance of the FRA, 2006 shall be ensured by way of prescribed certificate from the concerned District Collector.	FRA Certificate of Bikaner (39.9826 Hactare) is Attached herewith and for Hanumangarh and Sri Ganganagar will be submitted at the earliest. (Annexure-7)
10	User agency shall raise strip plantation on both sides and central verge of the road as per the IRC norms.	In Compliance
11	Speed regulating signage will be erected along the road at regular intervals in the Protected Areas/Forest Areas.	In Compliance
12	The user agency shall provide suitable under/over pass in Protected Area/Forest Area as per recommendations of CWLW/NBWL/FAC/REC.	In Compliance as per norms if required
13	User Agency shall obtain Environmental Clearance as per the provisions of the Environmental (Protection) Act, 1986, if applicable.	In Compliance, EC received and attached Annexure-3
		Project Director

14	The layout plan of the proposal shall not be changed without prior approval of Central Government.	In Compliance
15	No labour camp shall be established on the forest land.	In Compliance
16	Sufficient firewood, preferably the alternate fuel, shall be provided by the User Agency to the labourer after purchasing the same from the State Forest Department or the Forest Development Corporation or any other legal source or alternate fuel.	In Compliance
17	The boundary of the diverted forest land shall be suitably demarcated on ground at the project cost, as per the directions of the concerned Divisional Forest Officer.	In Compliance
18	No additional or new path will be constructed inside the forest area for transportation of construction materials for execution of the project work.	In Compliance
19	The period of diversion under this approval shall be co- terminus with the period of lease to be granted in favour of the user agency or the project life, whichever is less.	In Compliance
20	The forest land shall not be used for any purpose other than that specified in the project proposal.	In Compliance
21	The forest land proposed to be diverted shall under no circumstances be transferred to any other agencies, department or person without prior approval of Govt. of India.	In Compliance
22	DFO should submit a certificate, certifying that no work has been executed in violation of Forest (Conservation) Act, 1980 in the said proposal.	In Compliance
23	Violation of any of these conditions will amount to violation of Forest (Conservation) Act, 1980 and action would be taken as per the MoEF&CC Guideline F.No. 11-42/2017-FC dated: 29.01.2018.	In Compliance
24	Before the sanction of this project, user agency must take approval from State Government as per Aravali Notification dated: 07.05.1992.	In Compliance, the said project road does not pass through any mountainous tracts, districts of the Aravali hills as per notification. (Enclosed Notification <b>Annexure-8</b> )
	Harles (das ) manager Tech )	The Area Project Director

0

-

1

25	The Project Proponent (NHAI) must allow free movement of vehicles of the Forest Department on official duty.	In Compliance as per NHAI guidelines
26	Any other condition that the Ministry of Environment, Forests & Climate Change may stipulate from time to time in the interest of conservation, protection and development of forests & wildlife.	In Compliance
27	All the funds received from the user agency under the project shall be transferred / deposited to CAMPA fund only through e-portal ( <u>https://parivesh.nic.in</u> ).	Funds deposited in CAMPA accounted as per details Annexure-4
28	The compliance report shall be uploaded on e-portal ( <u>https://parivesh.nic.in</u> ).	In Compliance

### Other Annexures:

Annexure-5: Advertisements in 2 papers, one Hindi one English newspapers Annexure-6: All undertakings for the Stage-I compliance. Annexure-7: FRA certificate issued by DC Bikaner. Annexure-8: Aravali Belt Notification, 1992.

प्रबन्धक (तक (Mahagar (Tech.) भाराराग्रा. प.का.ई. ग्लुमानगढ़/ NHAI, PIU. Hanumangarh

# DCF SRIGANGANAGAR COMPLIANCE REPORT



- विषय :- Diversion of 63.6807 Ha. of forest land in favoun fo National Highway Authority of India PIU Hanumangarh for Construction. of Aapproach road for Construction of 4/6 Lane road from Choutala in Sirsa District in the State or Haryana to Rasisar in Bikaner in the State of Rajasthan from CH (0.300) km to 252.300 km this is part of Amritsar to Kandla express way under Bhartmala priyojana.
- संदर्भ :– भारत सरकार पर्यावरण वन एवं जलवायु परिवर्तन मंत्रालय क्षेत्रीय कार्यालय (मध्य) लखनऊ का पत्रांक 854 दिनांक 02.09.2020

महोदय,

121

उपरोक्त विषयान्तर्गत संदर्भित पत्र के क्रम में निवेदन है कि आलौच्य प्रकरण में जारी सैद्धांतिक स्वीकृति की बिन्दुवार पालना रिपोर्ट 4 प्रतियों में निम्नानुसार प्रेषित है :–

SI.	Stage-I points	NHAI/User Agency Compliance
1	Legal Status of the forest land shall remain unchanged.	Undertaking is Enclosed
2	Compensatory afforestation shall be taken up by the Forest Department over 127.5152 ha degraded forest land (Compartment/Khasra No. 1 Village Chak 329.700 RD & 244 RD, Tehsil Lunkaransar, District-Bikaner), (Compartment/Khasra No. 1, Village Sonari Meghsinghpura, Tehsil Nohar, District Hanumangarh), (Compartment/Khasra No. 3PPN, Village 3PPN, Tehsil Suratgarh, District-Sriganganagar) at the cost of the user agency. As far as possible, a mixture of local indigenous species shall be planted and monoculture of any species may be avoided.	afforestation shall be taken degraded forest land Compartment/ Khasra No. 3PPN, Village 3PPN, Tehsil Suratgarh, District- Sriganganagar amount Rs. 6131513/-
3	The cost of compensatory afforestation at the prevailing wage rate as per compensatory afforestation scheme and	In Compliance as per the approved CA scheme

### Stage-I Compliance Report - Rajasthan project (FP/RJ/ROAD/37034/2019)

General Letter FCA.doc

	the cost of survey, demarcation and erection of permanent pillars if required on the CA land shall be deposited in advance with the Forest Department by the project authority. The CA will be maintained for 10 years. The scheme may include appropriate provision for anticipated cost increase for works scheduled for subsequent years.	and demand notes raised by concerned DCF's. CA, NPV, Pillar fixing cost, etc already deposited by NEFT/DD as per Annexure-1 in CAMPA account and respective DCF offices
4	The State Government shall charge the Net Present Value (NPV) for the 63.6807 ha. forest area to be diverted under this proposal from the user agency as per the orders of the Hon'ble Supreme Court of India dated: 30/10/2002, 01/08/2003, 28/03/2008, 24/04/2008 and 09/05/2008 in IA No. 566 in WP (C) No. 202/1995 and as per the guidelines issued by the Ministry vide letters No. 5-1/1998-FC (Pt.II) dated: 18.09.2003, as well as letter No. 5-2/2006-FC dated: 03/10/2006 and 5-3/2007-FC dated: 05/02/2009 in this regard.	In Compliance as per the approved CA scheme and demand notes raised by concerned DCF's. CA, NPV, Pillar fixing cost, etc already deposited by NEFT/DD as per Annexure-1 in CAMPA account and respective DCF offices
5	Additional amount of the NPV of the diverted forest land, if any, becoming due after finalization of the same by the Hon'ble Supreme Court of India on receipt of the report from the Expert Committee, shall be charged by the State Government from the User Agency. The User Agency shall furnish an undertaking to this effect.	Undertaking Furnished Annexure-2
6	User agency shall restrict the felling of trees to minimum number in the diverted forest land and the trees shall be felled under the strict supervision of the State Forest Department and the cost of felling of trees shall be deposited by the User Agency with the State Forest Department.	In Compliance
7	As far as possible maximum number of trees shall be translocated according to detailed scheme for translocation of suitable plants prepared in consultation with the State Forest Department and the cost for the same shall be borne by the User Agency.	In Compliance
8	Road side plantation shall be done according to a scheme for Road side plantation as per IRC norms prepared in consultation with the State Forest Department and the cost for the same shall be borne by the user Agency.	In Compliance
9	The complete compliance of the FRA, 2006 shall be ensured by way of prescribed certificate from the concerned District Collector.	Compliance of the FRA, 2006 has been completed. Copy of the FRA Certificate in

		Prescribed Format i Enclosed(Annexure-7
10	User agency shall raise strip plantation on both sides and central verge of the road as per the IRC norms.	In Compliance
11	Speed regulating signage will be erected along the road at regular intervals in the Protected Areas/Forest Areas.	In Compliance
12	The user agency shall provide suitable under/over pass in Protected Area/Forest Area as per recommendations of CWLW/NBWL/FAC/REC.	In Compliance as pe norms if required
13	User Agency shall obtain Environmental Clearance as per the provisions of the Environmental (Protection) Act, 1986, if applicable.	EC received and attached Annexure-3
14	The layout plan of the proposal shall not be changed without prior approval of Central Government.	In Compliance
15	No labour camp shall be established on the forest land.	In Compliance
16	Sufficient firewood, preferably the alternate fuel, shall be provided by the User Agency to the labourer after purchasing the same from the State Forest Department or the Forest Development Corporation or any other legal source or alternate fuel.	In Compliance
17	The boundary of the diverted forest land shall be suitably demarcated on ground at the project cost, as per the directions of the concerned Divisional Forest Officer.	In Compliance
18	No additional or new path will be constructed inside the forest area for transportation of construction materials for execution of the project work.	In Compliance
19	of the user agency or the project life, whichever is less	In Compliance
20	The forest land shall not be used for any purpose other than that specified in the project proposal.	In Compliance
21	department or person without prior approval of Govt. of India.	In Compliance
22	DFO should submit a certificate, certifying that no work has been executed in violation of Forest (Conservation) Act, 1980 in the said proposal.	User agency has not violated the Forest Conservation Act, 1980 Provision's. Certificate is enclosed.
	Violation of any of these conditions will amount to violation of Forest (Conservation) Act, 1980 and action would be taken as per the MoEF&CC Guideline F.No. 11-42/2017-FC dated: 29.01.2018.	User agency has not violated the Forest Conservation Act, 1980
24	Before the sanction of this arguingt	In Compliance, the said project road does not

€

1

	Notification dated: 07.05.1992.	pass unrough any mountainous tracts/districts of the Aravalli hills as per notification. (Enclosed Notification Annexure- 8)
25	The Project Proponent (NHAI) must allow free In Compliance movement of vehicles of the Forest Department on NHAI guidelines official duty.	In Compliance as per NHAI guidelines
26	ondition that the Ministry of Environment, limate Change may stipulate from time to interest of conservation, protection and of forests & wildlife.	In Compliance
27	user agency under the ited to CAMPA fund esh.nic.in).	Funds deposited in CAMPA accounted as per details Annexure-4
28	The compliance report shall be uploaded on e-portal In Compliance (https://narivesh.nic.in).	In Compliance

F

•

=

All undertakings for the Stage-I compliance on NHAI Letter head and Rs.100/- Non-Judicial Stamp paper.

(आथुतोष ओझा)<sub>IFS</sub> उप वन संरक्षक श्रीगंगानगर 2

# OFFICE OF DEPUTY CONSERVATOR OF FOREST, SRIGANGANAGAR

# PROFORMA FOR VERIFICATION OF DEPOSITS IN COMPENSATORY AFFORESTATION FUND

Jareer Di User Agency, nature of proposal       Name of User Agency, nature of proposal       Nether original of extension       If extension of leas, please clarify if proposal involves additional forest area and if so, h proposal       Whether original of extension       If extension of leas, please clarify if proposal involves additional forest area and if so, h proposal       Date of 1st Stage clearance       Extent of CAMPA charges, head wise viz       Date of 1st Stage clearance       If obtinational compensatory Afforestation       (a) Compensatory Afforestation       (b) Additional charges for diversion of area filling under notified/protected area       (c) Penal Compensatory Afforestation       (d) Catchment Area Treatment       (e) Wildlife Management Plan       (f) Additional charges/levels (please specify)       1	ates Rajasthan/Sriganganagar/Sriganganaga NHAI, Online Road NHAI, Online Road EP/RU/ROAD/37034 FP/RU/ROAD/37034 21.2752 21.275	Name of User Agency, nature Nature and category of propo Proposal number					Actional cities conservator of forest, bikaner	DIVAILEI
Nature and category of proposal     NHAI, Online       Nature and category of proposal     Road       Proposal number     Road       Extent of forest area involved     21.2752       Whether original of extension     Original       If extension     Original       Steectly     Date of Jast Stage clarity if proposal involves additional forest area and if so, Nil       Specify     Date of Jast Stage clarance       Extent of CAMPA charges     Bs4 bate 02.09.2020       Extent of CAMPA charges     Bs4 bate 02.09.2020       I () Padditional Compensatory Afforestation     0       I () Padditional Compensatory Afforestation     0       I () Padditional Compensatory Afforestation     0       I () Additional charges for diversion of area filling under notified/protected area     9318538       I () Maditional charges/levels (Please specify)     0       I () Mether payment Plan     0       I () Maditional charges/levels (Please specify)     0       I () Math Annough Charling     0       I () Math Charges/levels (Please specify)     0       I () Math Charges/levels (Please specify)     0       I () Math Charges/levels (Please specify)     0       I () Math Internet     0   <	Multical and category of proposal     MHAI, Online       Nature and category of proposal     Road       Proposal number     Road       Proposal number     Road       Rent of forest area involved     21.2752       Went of forest area involves     21.2752       Went of forest area involved     21.2752       Went of forest area involved     21.2752       Date of 15 Stepe clearance     0.16jinal       Date of 15 Stepe clearance     854 Date 02.09.2020       Extern of CAWPA chorestation     0       Distribution     0       Compensatory Afforestation     0       (1) Additional Compensatory Afforestation     0       (2) Extern of CAWPA chorestation     0       (3) Catchment Area Treatment     0       (4) Catchment Area Treatment     0       (5) Additional Compensatory Afforestation     0       (6) Winditional Compensatory Afforestation     0       (1) Catchment Area Treatment     0       (2) Catchment Area Treatment     0       (1) Additional Compensatory Afforestation     0       (2) Catchment Area Treatment     0       (3) Catchment Area Treatment     0 <t< td=""><td>Nature and category of propo Proposal number</td><td>o which the pro</td><td>posal relates</td><td></td><td>Rajasthan/Srig</td><td>anganagar/Sriganganag</td><td>gar</td></t<>	Nature and category of propo Proposal number	o which the pro	posal relates		Rajasthan/Srig	anganagar/Sriganganag	gar
Nature and category of proposal     Read       Proposal number     FP/RJ/ROAD/37034       Extent of forest area involved     21.2752       Whether original of extension     010/iginal       If extension of leas, please clarify if proposal involves additional forest area and if so, kill     21.2752       Whether original of extension     01/iginal       If extension of leas, please clarify if proposal involves additional forest area and if so, kill     21.2152       Date offy     01/iginal     01/iginal       If extension of leas, please clarify     01/iginal       If additional Compensatory Afforestation     0       Is Compensatory Afforestation     0       I (1) Additional Charges/head wise viz     0       I (2) Extent for CAMPA charges, head wise viz     0       I (3) Compensatory Afforestation     0       I (3) Compensatory Afforestation     0       I (3) Compensatory Afforestation     0       I (3) Externet Xaue     0       I (4) Externet Xaue     0       I (5) Additional Charges/fores (Filesas specify)     0       I (2) Extension of area filling under notified/protected area     0       I (3) Compensatory Afforestation     0       I (4) Additional Charges/fores (Filesas specify)     0       I (5) Additional Charges/fores (Filesas specify)     0       I (5) Additional Charges/fores	Nature and category of proposal     Mature and category of proposal       Proposal number     FP/RU/RO/D/37034       Extent of forest area involved     21.2752       Extention of leasy please clarify if proposal involves additional forest area and if so, Nil     21.2752       Precify     Date of 1st Stage clearance     21.2752       Extent of forest, please clarify if proposal involves additional forest area and if so, Nil     21.2752       Date of 1st Stage clearance     21.2752       Date of 2cMNA charges, head wise viz     0       Different of component plan     0       Different charges/levels (Please specify)     701       Date of deposit     10       Date of deposit     0       Details of deposits <t< td=""><td>Nature and category of propo Proposal number</td><td>of proposal</td><td></td><td></td><td>NUAL Online</td><td></td><td></td></t<>	Nature and category of propo Proposal number	of proposal			NUAL Online		
	Proposal number         FP/IV(RO.AD/37034           Ettent of forest area involved         21.12752           Whether ofginal of extension         21.12752           Whether ofginal of extension         21.12752           If extension of leas, please clarify if proposal involves additional forest area and if so, Nil         21.12752           Specify         Date of 151 Stage clearance         85.4 Date 02.09.2020           Extent of CMMA charges, head wise viz.         85.4 Date 02.09.2020           13 Compensatory Afforestation         6131513           13 Compensatory Afforestation         0           13 Compensatory Afforestation         0           14 Additional Compensatory Afforestation         0           15 Compensatory Afforestation         0           16 (Feal Compensatory Afforestation         0           17 (Compensatory Afforestation         0           18 (Compensatory Afforestation         0           19 (Compensatory Afforestation         0           10 (additional forest Areas Treatment         0           11 Additional forest Areas Treatment         0           12 (Steam Value         0           13 (Compensatory Afforestation         0           13 (Steam Value         0           13 (Steam Value         0	Proposal number	sal					
Proposal number         FP/RJ/ROAD/37034           Extent of forest area involved         21.2752           Extent of forest area involved         21.2752           If which the original of extension         0.01g/inal           If which the original of extension         0.01g/inal           If servity         0.01g/inal           Servity         0.01g/inal           Date of 1st Stage clearance         854 Date 02.09.2020           Extern of CAMPA charges, head wise viz.         0.01g/inal           Date of 1st Stage clearance         854 Date 02.09.2020           Extern of CAMPA charges, head wise viz.         0.01g/inal           Date of List Stage clearance         0.01g/inal           Extern of CAMPA charges, head wise viz.         0.0           Date of List Stage clearance         0.0           (i) Catchment Area         0.0           (i) Catchment Area         0.0           (i) Catchment Area         0.0           (i) Matrixen Streak/forestation         0           (i) Catchment Area         0.0           (i) Matrixen Streak/forestation         0           (i) Matrixensities of drepositie         0           (i) Matrixen Streak/forestation         0           (i) Matrixen Streparentine         0	Protocal numer         FP/RU/ROAD/33034           Extent of forest area involved         21.2752           Extent of forest area involved         21.2752           If extension of leas, please clarify if proposal involves additional forest area and if so, Nill specify         0riginal           Date of 1st Stage clearance         6131513           Extent of CAMPA chorestation         01           Otomensatory Afforestation         6131513           Date of 1st Stage clearance         6131513           Extent of CAMPA chorestation         0           I(I) Additional Compensatory Afforestation         0           I(I) Catchment Area Treatment         0           I(I) Catchment Area Treatment         0           I(I) Additional charges/flevels (Please specify)         0           I(I) Additional charges/flevels (Please specify) <td>Proposal number</td> <td></td> <td></td> <td></td> <td>Koad</td> <td></td> <td></td>	Proposal number				Koad		
Extent of forest area involved     21.2752       Whether original of extension     0riginal specify       Vhether original of extension     0riginal specify       Date of 1st Stage clearance     0riginal specify       Extern of CAMPA charges, head wise viz     010 mg/sol       Extern of CAMPA charges, head wise viz     854 Date 02.09.2020       Extern of CAMPA charges, head wise viz     0       Extern of CAMPA charges, head wise viz     6131513       Extern of CAMPA charges, head wise viz     0       (1) Additional charges     0       (1) Catchment Area Treatment     0       (1) Catchment Area Treatment     0       (1) Catchment Area Treatment     0       (1) Additional charges for diversion of area filling under notified/protected area     0       (1) Additional charges for diversion of area filling under notified/protected area     0       (1) Additional charges for diversion of area filling under notified/protected area     0       (1) Any other charges/levels (Please specify)     Total       1     Whether payment made through challan or otherwise. In case of online payment, online       1     Whether payment made through challan or otherwise. In case of online payment, online       1     Vire of deposits       1     Urbe of deposits       1     Vire of deposits       1     Canara Bank from	Krent of forest area involved     21.275.2       Werther original of extension     Original       specify     0riginal       specify     0riginal       Date of 1st Stage clearance     0riginal       Extern of CAMPA charges, head wise viz     0riginal       Extern of CAMPA charges, head wise viz     6131513       Date of 1st Stage clearance     6131513       Extern of CAMPA charges, head wise viz     6131513       (b) Additional compensatory Afforestation     0       (c) Penal Compensatory Afforestation     0       (d) Catchment Area Treatment     0       (f) Additional charges/fervels (Please specify)     0       (f) Additional charges/fervels (Please specify)     0       (g) Met Present Value     0       (h) Any other charges/fervels (Please specify)     0       (f) Additional charges/fervels (Please specify)     0       (g) Nuch rehate payment made through challan or otherwise. In case of online payment, Online       (h) Any other charges/fervels (Please specify)     0       (h) Any other charges/fervels (Please specify)     0       (g) Nuch rehate payment made through challan or otherwise. In case of online payment, Online       (h) Any other charges/fervels (Please specify)     0       (g) Present Value     0       (h) Any other charges/fervels (Pleasespecify)     0       (f) Re					FP/RJ/ROAD/3	7034	
Whether original of extension         Z1.1752           If extension of leas, please clarify if proposal involves additional forest area and if so, Nil         Directify if proposal involves additional forest area and if so, Nil           Date of 1st Stage clearance         B54 Date 02.09.2020           Extent of CANPA Alarges, head wise viz         B54 Date 02.09.2020           Extent of CANPA Alarges, head wise viz         B131513           (a) Compensatory Afforestation         0           (b) Additional Compensatory Afforestation         0           (c) Catchment Area Treatment         0           (c) Catchment Plan         0           (c) Math anagement Plan         0           (d) Additional charges/fereis (Please specify)         Total 15450051           1         Whether payment made through challan or otherwise. In case of online payment, and etails or challan           1         Whether payment made through challan or otherwise. In case of online payment, and the anount details or challan           2         Type of deposits           1         Whether payment made through challan or otherwise. In case of online payment, and the anount details or challan           1         (nVV/CA/IWWF/Others         RTGS/DD/NET           1         Calling under or otherwise. In case of conline payment, and the of deposite of deposite           1         Netther payment made through chalan or	Whether original of extension     District       If extension of leas, please clarify if proposal involves additional forest area and if so, Nil     District       Date of 1st Stage clearance     0.11.27.2       Extern of CAMPA charges, head wise viz     0.131513       Extern of CAMPA charges, head wise viz     0.131513       1 (a) Compensatory Afforestation     0       1 (a) Compensatory Afforestation     0       1 (b) Additional Compensatory Afforestation     0       1 (c) Catchment Area Treatment     0       1 (c) Any other charges/fevels (please specify)     Total 15450551       1 (d) Any other charges/fevels (please specify)     Total 15450551       1 Whether payment made through challan or otherwise. In case of online payment, Online       1 (n) Any other charges/fevels (please specify)     Total 15450551       2 Details of deposits     0       0     0       1 (NPV/CA/IWMP/Others	Extent of forest area involved						
If extension of leas, please clarify if proposal involves additional forest area and if so, Nil     Original       specify     Extent of CAMPA charges, head wise viz     854 Date 02.09.2020       Extent of CAMPA charges, head wise viz     854 Date 02.09.2020       Extent of CAMPA charges, head wise viz     6131513       (b) Additional Compensatory Afforestation     0       (c) Panal Compensatory Afforestation     0       (c) Catchment Area Treatment     0       (e) Wildlife Management Plan     0       (f) Additional charges/levels (Please specify)     Total 15450051       1     Whether payment made through challan or otherwise. In case of online payment, Online       0     O       1     Whether payment made through challan or otherwise. In case of online payment, Online       1     Unrepresent Value       1     Seciry)       1     Seciry) <t< td=""><td>If extension of leas, please clarify if proposal involves additional forest area and if so, NII     Original       pare of 15tSrage clearance     Bate of 15tSrage clearance       Extent of CAMPA charges, head wise viz     B54 Date 02.09.2020       Extent of CAMPA charges, head wise viz     B54 Date 02.09.2020       (a) Compensatory Afforestation     Compensatory Afforestation       (b) Additional Compensatory Afforestation     0       (c) Prenal Compensatory Afforestation     0       (c) Houst afforestation     0       (c) Houst afforestation     0       (c) Houst afforestation     0       (c) Houst afforestation     0       (c) Mark afforestation     0       (c) Mark afforestation     0       (f) Additional charges for diversion of area filling under notified/protected area     0       (f) Additional charges for diversion of area filling under notified/protected area     0       (f) Additional charges for diversion     0       (f) Additional charges for</td><td>Whether original of extension</td><td></td><td></td><td></td><td>21.2752</td><td></td><td></td></t<>	If extension of leas, please clarify if proposal involves additional forest area and if so, NII     Original       pare of 15tSrage clearance     Bate of 15tSrage clearance       Extent of CAMPA charges, head wise viz     B54 Date 02.09.2020       Extent of CAMPA charges, head wise viz     B54 Date 02.09.2020       (a) Compensatory Afforestation     Compensatory Afforestation       (b) Additional Compensatory Afforestation     0       (c) Prenal Compensatory Afforestation     0       (c) Houst afforestation     0       (c) Houst afforestation     0       (c) Houst afforestation     0       (c) Houst afforestation     0       (c) Mark afforestation     0       (c) Mark afforestation     0       (f) Additional charges for diversion of area filling under notified/protected area     0       (f) Additional charges for diversion of area filling under notified/protected area     0       (f) Additional charges for diversion     0       (f) Additional charges for	Whether original of extension				21.2752		
specify     Nill       Date of 1st Stage clearance     854 Date 02.09.2020       Extent of CAMPA charges, head wise viz     854 Date 02.09.2020       Extent of CAMPA charges, head wise viz     854 Date 02.09.2020       10) Additional Compensatory Afforestation     0       11) Additional Compensatory Afforestation     0       12) Carchment Area     0       13) Additional Compensatory Afforestation     0       14) Additional Compensatory Afforestation     0       15) Additional Compensatory Afforestation     0       16) Additional Compensatory Afforestation     0       16) Additional Compensatory Afforestation     0       16) Additional Compensatory Afforestation     0       17) Additional charges for diversion of area filling under notified/protected area     0       18) Net Present Value     0       10) Additional charges/levels (Please specify)     Total       11) Any other charges/levels (Please specify)     Total       12) Details of deposits     Total       13) Observed     15450051       14) Avo other why     Onine       15     Type of deposits       16) Additional charges/levels (Please specify)     Total       16) Additional charges/levels (Please specify)     Total       17     Total 1550051       18     Type of deposits <td< td=""><td>specify     Set Date of 1st Stage clearance     B54 Date 02.09.2020       Date of 1st Stage clearance     Extern of CANIPA charges, head wise viz     B54 Date 02.09.2020       Extern of CANIPA charges, head wise viz     B54 Date 02.09.2020       Extern of CANIPA charges, head wise viz     B54 Date 02.09.2020       Extern of CANIPA charges, head wise viz     B5131513       (b) Additional Compensatory Afforestation     0       (c) Catchment Area Treatment     0       (c) Catchment Area Treatment     0       (e) Wildlife Management Plan     0       (e) Wildlife Management Plan     0       (f) Additional charges for diversion of area filling under notified/protected area     0       (g) Nucherler payment made through challan or otherwise. In case of online payment, Online     0       1     Whether payment made through challan or otherwise. In case of online payment, Online       2     Type of deposit     Whether by       1     Whether by     UTR/ DD No.       1     May ther charges/levels (Please specify)     1       2     Type of deposit     Name of Bank from       3     (NV/CANIWNP/Others)     RTGS/DD/NEFT     Whether by       1     Nov     Amount     Date of deposit       1     Type of deposit     RTGS/DD/NEFT     CA       1     NPV     POS210087384350051</td><td>If extension of leas please cla</td><td>arify if accent</td><td>- 100 (100 - 100 -</td><td></td><td>Original</td><td></td><td></td></td<>	specify     Set Date of 1st Stage clearance     B54 Date 02.09.2020       Date of 1st Stage clearance     Extern of CANIPA charges, head wise viz     B54 Date 02.09.2020       Extern of CANIPA charges, head wise viz     B54 Date 02.09.2020       Extern of CANIPA charges, head wise viz     B54 Date 02.09.2020       Extern of CANIPA charges, head wise viz     B5131513       (b) Additional Compensatory Afforestation     0       (c) Catchment Area Treatment     0       (c) Catchment Area Treatment     0       (e) Wildlife Management Plan     0       (e) Wildlife Management Plan     0       (f) Additional charges for diversion of area filling under notified/protected area     0       (g) Nucherler payment made through challan or otherwise. In case of online payment, Online     0       1     Whether payment made through challan or otherwise. In case of online payment, Online       2     Type of deposit     Whether by       1     Whether by     UTR/ DD No.       1     May ther charges/levels (Please specify)     1       2     Type of deposit     Name of Bank from       3     (NV/CANIWNP/Others)     RTGS/DD/NEFT     Whether by       1     Nov     Amount     Date of deposit       1     Type of deposit     RTGS/DD/NEFT     CA       1     NPV     POS210087384350051	If extension of leas please cla	arify if accent	- 100 (100 - 100 -		Original		
Date of 1st Stage clearance     B54 Date 02.09.2020       Extent of CAMPA charges, head wise viz     Extent of CAMPA charges, head wise viz       Extent of CAMPA charges, head wise viz     Extent of CAMPA charges, head wise viz       (a) Compensatory Afforestation     6 [131513       (b) Additional Compensatory Afforestation     0       (c) Penal Compensatory Afforestation     0       (c) Paratelment the Tages/forestation     0       (f) Additional Charges for diversion of area filling under notified/protected area     0       (f) Additional Charges for diversion of area filling under notified/protected area     0       (f) Additional Charges for diversion of area filling under notified/protected area     0       (f) Additional Charges/fores (plasse specify)     Total 15450051       (h) Any other charges/levels (plasse specify)     0       Multifier Management made through challan or otherwise. In case of online payment, Online       Details or challan     UTR/ DD No.       Amount (Specity)     6 deposited       (NeV/CA/IWMP/Others     RTGS/DD/ NEFT       Amount (Specity)     704       NPV	Date of 1st Stage clearance     Bst Date 02.09.2020       Extent of CAWIA charges, head wise viz     Bst Date 02.09.2020       Extent of CAWIA charges, head wise viz     Bit 31513       Extent of CAWIA charges, head wise viz     Bit 31513       Extent of CAWIA charges, head wise viz     Bit 31513       Extent of CAWIA charges, head wise viz     Bit 31513       Extent of CAMIP Areastation     0       (E) Additional charges for diversion of area filling under notified/protected area     0       (I) Additional charges/levels (Please specify)     0       (I) Any other charges/levels (Please specify)     Total 15450051       Whether payment made through challan or otherwise. In case of online payment, online     15450051       Whether payment made through challan or otherwise. In case of online payment, online     15450051       Voc/(WMP/Others     RTGS/DD/NEFT     UTR/DD No.       Type of deposits     Total 1550000878430     5822117       Type of deposits     CA     Whether by       (NPV/CA/WMP/Others     RTGS/DD/NEFT     Mount       (NPV     Pasetivy)     25.00.20       CA     NPV     Postal       NPV     POS510008784320531     303956       CA     NPV     15450051	specify	in y noposal	involves additional fores	st area and if so	, Nil		
Extent of CAMPA charges, head wise viz     Extent of CAMPA charges, head wise viz     63-4 Jate 02.03-2020       (a) Compensatory Afforestation     (b) Additional Compensatory Afforestation     0       (b) Additional Compensatory Afforestation     0     0       (c) Penal Compensatory Afforestation     0     0       (b) Viuldifie Management Plan     0     0       (c) Nuldifie Management Plan     0     0       (f) Additional charges for diversion of area filling under notified/protected area     0     0       (f) Additional charges for diversion of area filling under notified/protected area     0     0       (f) Additional charges for diversion of area filling under notified/protected area     0     0       (f) Additional charges for diversion of area filling under notified/protected area     0     0       (f) Any other charges/levels (Please specify)     Total 15450051     0       (h) Any other charges/levels (Please specify)     Total 15450051     15450051       Whether payment made through challan or otherwise. In case of online payment, Online     15450051     15450051       Vector     Type of deposits     Total 15450051     15450051       Type of deposits     Type of deposits     17700     25.06.20     Canara Bank from       (NPV/CA/IWMP/Others     RTGS/DD/NEFT     P0252100843320531     30336     25.01.21     Canara Bank <td>Extent of CAMPA charges, head wise viz     834 Late 02.09.2020       (a) Compensatory Afforestation     6131513       (b) Additional Compensatory Afforestation     0       (c) Fanal Compensatory Afforestation     0       (c) Fanal Compensatory Afforestation     0       (c) Fanal Compensatory Afforestation     0       (c) Catchment Area Treatment     0       (e) Wildlife Management Plan     0       (f) Additional charges for diversion of area filling under notified/protected area     0       (f) Additional charges for diversion of area filling under notified/protected area     0       (f) Additional charges/levels (Please specify)     7 notal 15450051       (h) Any other charges/levels (Please specify)     7 notal 15450051       (h) Any other charges/levels (Please specify)     7 notal 15450051       (h) Any other charges/levels (Please specify)     7 notal 15450051       (h) Any other charges/levels (Please specify)     7 notal 15450051       (h) Any other charges/levels (Please specify)     7 notal 15450051       (h) Any other charges/levels (Please specify)     7 notal 15450051       (h) Any other charges/levels (Please specify)     7 notal 15450051       (h) Any other charges/levels (Please specify)     7 notal 15450051       (h) Any other charges/levels (Please specify)     7 notal 15450051       (h) Any other charges/levels     7 notal 15450051</td> <td>Date of 1st Stage clearance</td> <td></td> <td></td> <td></td> <td></td> <td></td> <td></td>	Extent of CAMPA charges, head wise viz     834 Late 02.09.2020       (a) Compensatory Afforestation     6131513       (b) Additional Compensatory Afforestation     0       (c) Fanal Compensatory Afforestation     0       (c) Fanal Compensatory Afforestation     0       (c) Fanal Compensatory Afforestation     0       (c) Catchment Area Treatment     0       (e) Wildlife Management Plan     0       (f) Additional charges for diversion of area filling under notified/protected area     0       (f) Additional charges for diversion of area filling under notified/protected area     0       (f) Additional charges/levels (Please specify)     7 notal 15450051       (h) Any other charges/levels (Please specify)     7 notal 15450051       (h) Any other charges/levels (Please specify)     7 notal 15450051       (h) Any other charges/levels (Please specify)     7 notal 15450051       (h) Any other charges/levels (Please specify)     7 notal 15450051       (h) Any other charges/levels (Please specify)     7 notal 15450051       (h) Any other charges/levels (Please specify)     7 notal 15450051       (h) Any other charges/levels (Please specify)     7 notal 15450051       (h) Any other charges/levels (Please specify)     7 notal 15450051       (h) Any other charges/levels (Please specify)     7 notal 15450051       (h) Any other charges/levels     7 notal 15450051	Date of 1st Stage clearance						
(a) Compensatory Afforestation     (b) Additional Compensatory Afforestation     0       (b) Additional Compensatory Afforestation     0       (c) Penal Compensatory Afforestation     0       (c) Catchment Area Treatment     0       (e) Catchment Area Treatment     0       (e) Valditife Management Plan     0       (f) Catchment Area Treatment     0       (f) Additional charges for diversion of area filling under notified/protected area     0       (g) Net Present Value     0       (h) Any other charges/levels (Please specify)     0       Muether payment made through challan or otherwise. In case of online payment, Online     0       Vhether payment made through challan or otherwise. In case of online payment, Online     1       Type of deposits     1       Type of deposits     1       (NV/CA/IWMP/Others     RTGS/DD/NETT       (NV/CA/IWMP/Others     RTGS/DD/NETT       (NPV/CA/IWMP/Others     RTGS/DD/NETT       (NPV/CA/IWMP/Others     P282200000878430       Secity)     5822117       O     Canara Bank       NPV     0       NPV     0       O     25.01.21       CA     0       NPV     0       O     25.01.21       CA     0       NPV     0	(a) Compensatory Afforestation     (a) Compensatory Afforestation     (b) Additional Compensatory Afforestation       (b) Additional Compensatory Afforestation     0     0       (c) Penal Compensatory Afforestation     0     0       (c) Carbinent Area Treatment     0     0       (c) Catchment Area Treatment     0     0       (e) Midditional charges/for diversion of area filling under notified/protected area     0     0       (f) Additional charges/fevels (Please specify)     0     0       (f) Any other charges/levels (Please specify)     0     0       (g) Net Present Value     9318538     9318538       (h) Any other charges/levels (Please specify)     0     0       (g) Net Present Value     0     0     0       (h) Any other charges/levels (Please specify)     0     0       (g) Net Present Value     0     0     0       (h) Any other charges/levels (Please specify)     0     0       (h) Any other charges/levels (Please specify)     0     0       (g) Net Present Value     0     0     0       (h) Any other charges/levels (Please specify)     0     0       (g) Net Present Value     0     0     0       (g) Statistical distribution     0     0     0       0     0     0     0     <	Extent of CAMPA charges, he	ad wise viz			854 Date 02.09	5020	
(b) Additional Compensatory Afforestation     6131513       (c) Penal Compensatory Afforestation     0       (c) Catchment Area Treatment     0       (d) Catchment Area Treatment     0       (e) Wildlife Management Plan     0       (e) Wildlife Management Plan     0       (e) Wildlife Management Plan     0       (f) Additional charges for diversion of area filling under notified/protected area     0       (f) Additional charges for diversion of area filling under notified/protected area     0       (f) Additional charges for diversion of area filling under notified/protected area     0       (g) Net Present Value     9318538       (h) Any other charges/levels (Please specify)     10ai       (g) Net Present Value     9318538       (h) Any other charges/levels (Please specify)     10ai       (g) Net Present Value     9318538       (h) Any other charges/levels (Please specify)     10ai       (f) Additional charges/levels (Please specify)     10ai       (f) Additional charges/levels     0       (f) Additional charges/levels     153538       (h) Any other charges/levels     0       (f) Additional charges/levels     0       (f) Additional     0       (f) Additional     0       (f) Additional     0       (f) Additional     0       (NPV/CA/IW	(b) Additional Compensatory Afforestation     0       (c) Penal Compensatory Afforestation     0       (c) Catchment Area Treatment     0       (e) Vuldifie Management Plan     0       (f) Additional charges for diversion of area filling under notified/protected area     0       (f) May other charges/levels (Please specify)     0       (h) Any other charges/levels (Please specify)     0       Whether payment made through challan or otherwise. In case of online payment, online     9318538       Verther payment made through challan or otherwise. In case of online payment, online     15450051       Verther payment made through challan or otherwise. In case of online payment, online     15450051       Verther payment made through challan or otherwise. In case of online payment, online     15450051       Verther payment     0     0       Type of deposits     Total     15450051       Type of deposits     16(socity)     16(socity)       (specity)     (Specity)     16(socity)       (specity)     16(socity)     25.01.21       NPV     NPV     25.01.21       NPV     130336     25.01.21       CA     NPV <td>(a) Compensatory Afforestati</td> <td>uo</td> <td></td> <td></td> <td></td> <td></td> <td></td>	(a) Compensatory Afforestati	uo					
(c) Penal Compensatory Afforestation       0       0         (d) Catchment Area Treatment       0       0         (e) Wildlife Management Plan       0       0         (f) Additional charges for diversion of area filling under notified/protected area       0       0         (f) Additional charges for diversion of area filling under notified/protected area       0       0         (g) Net Present Value       9318538       9318538         (h) Any other charges/levels (Please specify)       nontified/protected area       0         (h) Any other charges/levels (Please specify)       nontified/protected area       9318538         (h) Any other charges/levels (Please specify)       nontified/protected area       9318538         (h) Any other charges/levels (Please specify)       nontified/protected area       9318538         (h) Any other charges/levels (Please specify)       nontified/protected area       9318538         (h) Any other charges/levels (Please specify)       Total 15450051       nontified/protected area         Vhether payment made through challan or otherwise. In case of online payment, Online       nontified/protected area       0         Details of deposits       Nhether by       UTR/DD No.       Amount       Nhether avected to account (secity)         (NPV/CA/IWMP/Others       RTGS/DD/NEFT       P282200000878430       58	(c) Penal Compensatory Afforestation     0       (d) Catchment Area Treatment     0       (e) Vildlife Management Plan     0       (e) Vildlife Management Plan     0       (e) Wildlife Management Plan     0       (f) Additional charges for diversion of area filling under notified/protected area     0       (g) Net Present Value     9318538       (h) Any other charges/levels (Please specify)     Total 15450051       Whether payment made through challan or otherwise. In case of online payment, Online     9318538       Vbether payment made through challan or otherwise. In case of online payment, Online     9       Vbether payment made through challan or otherwise. In case of online payment, Online     1       Vbether payment made through challan or otherwise. In case of online payment, Online     1       Vbether by     UTR/ DD No.     Amount, Risci 15450051       Vbether by     VTR/ DD No.     Amount, Risci 15450051       Vbot (specity)     (Specity)     (Specity)       Stocity)     (Specity)     5822117       VPV     CA     9318538       NPV     NPV     25.01.21       CA     NPV     25.01.21       CA     P0252100843520531     309396       CA     P0252100843520531     203956	(b) Additional Compensatory	Afforestation			6131513		
(d) Catchment Area Treatment     0       (e) Wildlife Management Plan     0       (f) Additional charges for diversion of area filling under notified/protected area     0       (f) Additional charges for diversion of area filling under notified/protected area     0       (g) Net Present Value     9318538       (h) Any other charges/levels (Please specify)     0       (h) Any other charges/levels (Please specify)     0       whether payment made through challan or otherwise. In case of online payment, Online     0       Wether payment made through challan or otherwise. In case of online payment, Online     0       Vhether payment made through challan or otherwise. In case of online payment, Online     0       Vettils of deposits     Whether by     UTR/ DD No.       Type of deposits     Mount (Rs.)     0       Type of deposits     Vetter by     UTR/ DD No.       Type of deposits     Manount (S.)     0       Type of deposits     CA     0       Type of deposits     153220000878430     5822117       VPV/CA/IWMP/Others     RTGS/DD/ NEFT     P28220000878430       NPV     NPV     9318538     0       CA     NPV     7025100843520531     303396       CA     NPV     15450051     Canara Bank	(d) Catchment Area Treatment     0       (e) Wildlife Management Plan     0       (f) Additional charges for diversion of area filling under notified/protected area     0       (g) Net Present Value     9318538       (g) Net Present Value     9318538       (h) Any other charges/levels (Please specify)     7 ordal       (h) Any other charges/levels (Please specify)     0       (h) Any other charges/levels (Please specify)     10 ordal       (h) Any other charges/levels (Please specify)     10 ordal       (h) Any other charges/levels (Please specify)     10 ordal       (h) Any other payment, ordal     0       (h) V/CA/IWMP/Others     RTGS/DD/ NET       (NPV/CA/IWMP/Others     RTGS/DD/ NET       (specity)     (Rs.)       (specity)     (specity)       (specity)     003395       (NPV     0       (NPV     13450051       (NPV     0       (NPV     0       (specity)	(c) Penal Compensatory Affor	estation			0		
(e) Wildlife Management Plan     0       (f) Additional charges for diversion of area filling under notified/protected area     0       (g) Net Present Value     0       (g) Net Present Value     9318538       (h) Any other charges/levels (Please specify)     0       Netther payment made through challan or otherwise. In case of online payment, online     0       Whether payment made through challan or otherwise. In case of online payment, online     0       Details or challan     0       Type of deposits     Nhether by (NPV/CA/IWMP/Others       Type of deposits     Menther by (Specity))       (Specity))     (Specity)       (Specity))     5822117       ZA     25.06.20       CA     RTGS       PO252100843520531     309396       Z5.01.21     Canara Bank	(e) Wildlife Management Plan     0       (f) Additional charges for diversion of area filling under notified/protected area     0       (g) Net Present Value     9318538       (h) Any other charges/levels (Please specify)     0       (h) Any other charges/levels (Please specify)     15450051       (h) Any other payment made through there by     UTR/ DD No.       Type of deposite     Newhich amount (Rs.)       (h) CA/WWP/Others     RTGS       (h) V/CA/WWP/Others     RTGS       (h) V/CA/WWP/Others     RTGS       (h) N/CA/WWP/Others     RTGS       (h) N/CA/WWP/Others     RTGS       (h) N/CA/WWP/Others     RTGS       (h) N/CA/WWP/Others     RTGS       (h) N/CA/WP/Others     RTGS	(d) Catchment Area Treatmer	at .			0		
Notificity     0       (f) Additional charges for diversion of area filling under notified/protected area     0       (g) Net Present Value     9318538       (h) Any other charges/levels (Please specify)     0       (h) Any other charges/levels (Please specify)     100       Whether payment made through challan or otherwise. In case of online payment, online     0       Whether payment made through challan or otherwise. In case of online payment, online     0       Verkies     Total     15450051       Whether payment made through challan or otherwise. In case of online payment, online     0       Details of deposit     Whether by     UTR/ DD No.       Type of deposit     Whether by     UTR/ DD No.       Amount     (Rs.)     Amount       Rocity)     (Specity)     (Specity)       Rocity)     (Specity)     522100878430       NPV     NPV     9318538     Canara Bank       NPV     NPV     903366     25.01.21       CA     NPV     104al     15450051	(1) Any other charges for diversion of area filling under notified/protected area     0       (1) Any other charges/levels (Please specify)     9318538       (1) Any other charges/levels (Please specify)     0       (1) Any other charges/levels (Please specify)     100       Whether payment made through challan or otherwise. In case of online payment, online     9318538       Whether payment made through challan or otherwise. In case of online payment, online     15450051       Whether payment made through challan or otherwise. In case of online payment, online     15450051       Vector     RTGS/DD/NEFT     UTR/DD/No.     Amount, deposited       (NPV/CA/IWMP/Others     RTGS/DD/NEFT     0       (NPV/CA/IWMP/Others     RTGS/DD/NEFT     25.00.20       CA     RTGS     9318538     0       NPV     NPV     9318538     25.01.21       CA     RTGS     70252100843520531     309396       CA     NPV     70tal     15450051	(a) Wildlife Management				0		
Itility additional charges for diversion of area filling under notified/protected area     0       (g) Net Present Value     9318538       (h) Any other charges/levels (Please specify)     Total 15450051       (h) Any other charges/levels (Please specify)     Total 15450051       Whether payment made through challan or otherwise. In case of online payment, Online     9318538       Whether payment made through challan or otherwise. In case of online payment, Online     0       Details of deposits     Whether by     UTR/ DD No.       Type of deposit     Whether by     UTR/ DD No.       (NPV/CA/IWMP/Others     RTGS/DD/ NEFT     Bate of deposit       (Specity)     (Specity)     Total 15450053       CA     RTGS     P28220000878430     5822117     25.06.20       CA     NPV     9318538     25.01.21     Canara Bank       CA     NPV     P0252100843520531     309396     25.01.21     Canara Bank	(1) Additional charges for diversion of area filling under notified/protected area     0       (g) Net Present Value     9318538       (h) Any other charges/levels (Please specify)     Total 15450051       (h) Any other charges/levels (Please specify)     Total 15450051       Whether payment made through challan or otherwise. In case of online payment, Online     9318538       Vector)     Vectoral     15450051       Whether payment made through challan or otherwise. In case of online payment, Online     9318538       Vectory)     (NeV/CA/WMP/Others     RTGS/DD/ NEFT       Vectory)     (Specify)     (Specify)       (specify)     (Specify)     25.06.20       CA     RTGS     9318538       NPV     P0252100843520531     309396       CA     NPV     9318538       CA     S25.01.21     Canara Bank	Ic / Windlife Management Pla	-			0		
(g) Net Present Value     9318538       (h) Any other charges/levels (Please specify)     0       (h) Any other charges/levels (Please specify)     Total       (h) Any other charges/levels (Please specify)     0       Whether payment made through challan or otherwise. In case of online payment, online     0       Whether payment made through challan or otherwise. In case of online payment, online     0       Details of deposits     Whether by       Type of deposit     Whether by       (NPV/CA/IWMP/Others     RTGS/DD/ NEFT       (NPV/CA/IWMP/Others     RTGS/DD/ NEFT       (NPV/CA/IWMP/Others     RTGS       NPV     9318538       CA     9318538       CA     NPV       NPV     93396       CA     25.01.21       CA     Notal       Interve     15450051	(g) Net Present Value     9318538       (h) Any other charges/levels (Please specify)     0       (h) Any other charges/levels (Please specify)     Total 15450051       Whether payment made through challan or otherwise. In case of online payment, online     9318538       Whether payment made through challan or otherwise. In case of online payment, online     0       Vivether payment     0       Details or challan     Total 15450051       Vertils of deposit     Whether by (NPV/CA/WMP/Others       RTGS/DD/NEFT     UTR/DD No.       (NPV/CA/WMP/Others     RTGS/DD/NEFT       (NPV/CA/NMP/Others     RTGS/DD/NEFT       (NPV/CA/NMP/Others     RTGS/DD/NEFT       (NPV/CA/NMP/Others     RTGS/DD/NEFT       (NPV/CA/NMP/Others     RTGS/DD/NEFT       (NPV/CA/NMP/Others     RTGS/DD/NEFT       (NPV     Storits)     25.01.21       CA     Notal     15450051	(f) Additional charges for divi	ersion of area fill	ling under notified/protect	cted area	0		
(h) Any other charges/levels (Please specify)     Total     15450051       Whether payment made through challan or otherwise. In case of online payment, online     Total     15450051       Whether payment made through challan or otherwise. In case of online payment, online     Date of deposit     Name of Bank from       VpP of deposits     Whether by     UTR/ DD No.     Amount     Date of deposit     Name of Bank from       (NPV/CA/IWMP/Others     RTGS/DD/ NEFT     UTR/ DD No.     Amount     Rs.)     Date of deposit     Name of Bank from       (NPV/CA/IWMP/Others     RTGS/DD/ NEFT     UTR/ DD No.     Amount     Rs.)     Date of deposit     Name of Bank from       (NPV/CA/IWMP/Others     RTGS/DD/ NEFT     Name of Bank from     Which amount     Name of Bank from       (NPV/CA/IWMP/Others     RTGS/DD/ NEFT     P282200000878430     5822117     25.06.20     Canara Bank       NPV     NPV     P0252100843520531     309396     25.01.21     Canara Bank       CA     NPV     P025100843520531     309396     25.01.21     Canara Bank	(h) Any other charges/levels (Please specify)     0       Whether payment made through challan or otherwise. In case of online payment, online     0       Whether payment made through challan or otherwise. In case of online payment, online     0       Details or challan     Total 15450051       Details of deposits     Whether by       Type of deposit     Whether by       (NPV/CA/IWMP/Others     RTGS/DD/NEFT       (Specity)     (Specity)       (Specity)     5822117       CA     RTGS       NPV     9318538       CA     NTGS       NPV     00396       CA     P0252100843520531       309396     25.01.21       Canara Bank	(g) Net Present Value				9318538		
Total 15450051       Total 15450051       Total 15450051       Uhether payment, made through challan or otherwise. In case of online payment, Online       Details of deposits       Type of deposits       Type of deposit     Whether by (NPV/CA/IWMP/Others     UTR/ DD No.     Amount     Date of deposit     Name of Bank from which amount (Rs.)       (NPV/CA/IWMP/Others     RTGS/DD/ NEFT     UTR/ DD No.     Amount     Date of deposit     Name of Bank from which amount (Rs.)       (NPV/CA/IWMP/Others     RTGS/DD/ NEFT     UTR/ DD No.     Amount     Resolution of CAF     Which amount of CAF       (NPV/CA/IWMP/Others     RTGS     P282200000878430     5822117     25.06.20     Canara Bank of CAF       NPV     NPV     NPV     P0252100843520531     309396     25.01.21     Canara Bank       CA     Total     15450051     15450051     Canara Bank	Total 15450051       Total 15450051       Vhether payment made through challan or otherwise. In case of online payment, Online       Details of deposits     Whether by (NPV/CA/NWMP/Others     UTR/ DD No.     Amount     Date of deposit     Name of Bank from which amount (Rs.)       (NPV/CA/NWMP/Others     RTGS/DD/NEFT     UTR/ DD No.     Amount     Date of deposit     Name of Bank from which amount (Rs.)       (NPV/CA/NWMP/Others     RTGS/DD/NEFT     UTR/ DD No.     Amount (Rs.)     Date of deposit     Name of Bank from which amount (Rs.)       (NPV/CA/NWMP/Others     RTGS     P282200000878430     5822117     25.06.20     Canara Bank       NPV     NPV     NPV     9318538     25.01.21     Canara Bank       CA     NDV     NPV     15450051     303396     25.01.21     Canara Bank	(h) Any other charges/levels	(Please specify)			0		
Whether payment made through challan or otherwise. In case of online payment, online       Outer payment, online         details or challan       Details or challan         Details or challan       Details or challan         Details or deposits       Mhether by         Type of deposits       Whether by         (NPV/CA/IWMP/Others       RTGS/DD/NEFT         (NPV/CA/IWMP/Others       RTGS/DD/NEFT         (specity)       (Specity)         (specity)       (Specity)         (specity)       S222117         CA       25.06.20         CA       MpV         NPV       9318538         CA       9318538         CA       703396         CA       25.01.21         CA       7041	Whether payment made through challan or otherwise. In case of online payment, Online       details or challan       Details of deposits       UTR/ DD No.       Amount     Date of deposit       NPV/CA/IWMP/Others     RTGS/DD/ NEFT     UTR/ DD No.       Recity)     (Specity)     (Rs.)       Pare of deposit     Name of Bank from through amount       (NPV/CA/IWMP/Others     RTGS/DD/ NEFT     Name of Bank from through amount       (NPV/CA/IWMP/Others     RTGS/DD/ NEFT     05 CAF       NPV     RTGS     P282200000878430     5822117     25.06.20       CA     NPV     9318538     25.01.21     Canara Bank       O     CA     Total     15450051     15450051				Tatal	1EAEAAF4		
Details of deposits       Whether by Type of deposit       UTR/ DD No.       Amount       Date of deposit       Name of Bank from which amount (Rs.)         (NPV/CA/IWMP/Others       RTGS/DD/ NEFT       UTR/ DD No.       Amount       Date of deposit       Name of Bank from which amount (Rs.)         (NPV/CA/IWMP/Others       RTGS/DD/ NEFT       UTR/ DD No.       Amount       Date of deposit       Name of Bank from which amount (Rs.)         (NPV/CA/IWMP/Others       RTGS/DD/ NEFT       UTR/ DD No.       Amount (Rs.)       CA       Which amount (Rs.)         (NPV/CA/IWMP/Others       RTGS       P282200000878430       5822117       25.06.20       Canara Bank       O         (NPV       NPV       P0252100843520531       303396       25.01.21       Canara Bank       O         CA       Total       15450051       15450051       Canara Bank       O	Details of deposits     Amount     Date of deposit     Name of Bank from which amount       Type of deposits     Whether by (NPV/Ca/IWMP/Others     Whether by (Specity)     UTR/ DD No.     Amount     Date of deposit     Name of Bank from which amount       (NPV/Ca/IWMP/Others     RTGS/DD/ NEFT     UTR/ DD No.     Amount     Date of deposit     Name of Bank from which amount       (Specity)     (Specity)     (Specity)     (Specity)     CA     P28220000878430     5822117     25.06.20     Canara Bank       CA     NPV     P0252100843520531     309396     25.01.21     Canara Bank     Canara Bank       CA     P0252100843520531     15450051     15450051     Canara Bank		ough challan o	r otherwise. In case of c	online payment,	Online		
Type of depositWhether by (NPV/CA/IWMP/OthersUTR/ DD No.AmountDate of depositName of Bank from which amount (Rs.)(NPV/CA/IWMP/OthersRTGS/DD/ NEFTUTR/ DD No.AmountDate of depositName of Bank from which amount of CAF(specity))(Specity)(Specity)Specity)Specity)Specity)Specity)(specity))(Specity)Specity)Specity)Specity)Specity)Specity)(specity)CAP28220000878430S82211725.06.20Canara BankONPVNPV931853825.01.21Canara BankOCANPVP025210084352053130939625.01.21Canara BankOCATotal1545005115450051Scon 20.01.21Scon 20.01.21Scon 20.01.21	Type of depositWhether by NEHrUTR/ DD No.Amount depositedDate of depositName of Bank from which amount (Rs.)(NPV/CA/IWMP/OthersRTGS/DD/ NEFTdeposited(Rs.)depositedName of Bank from which amount of CAF(Specity)(Specity)(Specity)SS2211725.06.20Canara Bankof CAFNPVNPV931853830939625.01.21Canara BankofCAPO25210084352053130939625.01.21Canara Bankof	1						
{NPV/CA/IWMP/Others     RTGS/DD/ NEFT     deposited     deposited     Mich amount       (specity)     (Specity)     (Specity)     (Specity)     multicle amount       (specity)     (Specity)     (Specity)     (Specity)     (Specity)       (specity)     (Specity)     (Specity)     (Specity)     (Specity)       (specity)     (Specity)     (Specity)     (Specity)     (Specity)       (specity)     (Specity)     (Specity)     (Speciy)     (Specity)       (spe	{NPV/CA/IWMP/Others     RTGS/DD/ NEFT     deposited     deposited     memonank from which amount (Rs.)       (specity))     (Specity)     (Specity)     (Specity)     mount (Rs.)     which amount (Rs.)           25.06.20     mount of CAF     of CAF	-	Whether by	UTR/ DD No.	Amount	Date of denosit	2 1- d 2 omen	
CA         RTGS         P282200000878430         5822117         25.06.20         Canara Bank           NPV         9318538         9318538         53.06.20         Canara Bank           CA         P0252100843520531         309396         25.01.21         Canara Bank           CA         P0252100843520531         309396         25.01.21         Canara Bank	CA         RTGS         P28220000878430         5822117         25.06.20         Canara Bank           NPV         NPV         9318538         25.01.21         Canara Bank           CA         P0252100843520531         309396         25.01.21         Canara Bank           Total         Total         15450051         15450051         Y		RTGS/DD/ NEFT (Specity)		deposited (Rs.)		which amount transferred to account	Bank Account of CAF managed by CAMPA in which fund deposited
NPV         9318538         9318538           CA         P0252100843520531         309396         25.01.21         Canara Bank           Total         15450051         15450051         Canara Bank	NPV         9318538         9318538         9318538           CA         P0252100843520531         309396         25.01.21         Canara Bank           Total         Total         15450051         15450051         Y		RTGS	P28220000878430	5822117	25.06.20	1 B C	
CA         P0252100843520531         309396         25.01.21         Canara Bank           Total         15450051         15450051         15450051         15450051         15450051	CA         P0252100843520531         309396         25.01.21         Canara Bank           Total         15450051         15450051         Y				9318538			Carporation Bank Lodhi
15450051 23.01.21 Canara Bank	15450051 23.01.21 Canara Bank			P0252100843520531	APEPOF	10 10 20		Unplex New Delhi
15450051	X .			Treal	000000	17-10-67	Canara Bank	15085613703423
				I OTAL	15450051			CC++CO/CTOCOACT

Pg091

: 2

E F F F F F

21

0

Srig ang grass of the second state of the second state of the second sec

Dy. Conservator of Forest



शर्त संख्या 22

Full title of the Project - Diversion of 63.6807 Ha. of forest land in favoun fo National Highway Authority of India PIU Hanumangarh for Construction. of Aapproach road for Construction of 4/6 Lane road from Choutala in Sirsa District in the State or Haryana to Rasisar in Bikaner in the State of Rajasthan from CH (0.300) km to 252.300 km this is part of Amritsar to Kandla express way under Bhartmala priyojana

File No:

Proposol No. FP/RJ/ROAD/37034/2019

Date of Proposal: 19-01-2019

### प्रमाण–पत्र

सैद्धान्तिक स्वीकृति की शर्त संख्या 22 की पूर्ति में यह प्रमाणित किया जाता है कि भारतीय राष्ट्रीय राजमार्ग प्राधिकरण कार्यान्वयन इकाई, हनुमानगढ़ द्वारा जिला श्रीगंगानगर (राज0) में प्रत्यावर्तित 21.2752 हैक्टेयर वन भूमि पर सडक निर्माण में वन संरक्षण अधिनियम, 1980 के तहत् कोई उल्लंघन नहीं किया गया है।

М

(आशुतोष ओझा)।FS उप वन संरक्षक श्रीगंगानगर

1

### FORM-II (for projects other than linear projects) Government of- <u>Rajasthan</u> Office of the District Collector <u>Sri Ganganagar</u> To WHOWSOEVER IT MAY CONCERN

S.No. 2585

Dated 22-01-2021

In compliance of the Ministry of Environment and Forests (MoEF), Government of india's letter No.11- 9/98-FC (pt.) dated 3rd August 2009 wherein the MoEF issued guidelines on submission of evidences for having initiated and completed the process of settlement of rights under the Scheduled Tribes and Other Traditional Forest Dwellers (Recognition of Forest Right) Act, 2006 ('FRA', for short) on the forest land proposed to be diverted for non-forest purposes, it is certified that 21.2752 hectare of forest land proposed to be diverted in favour of <u>Project Director, NHAI, PIU Hanumangarh reg.</u> (name of user agency) for <u>Bharat Mala Project of Sangriya (Near Chautala)-rajisar</u> (<u>Near Bikaner)section of NH-EPC mode under Bharatmala Pariyoina (PKG-01 to 09) at Gram Panchayat Thethar & Sardarpura kharta Teh, SURATGARH, Distt. Sri Ganganagar</u> (purpose for diversion of forest land) in <u>Sri Ganganagar</u> district falls within jurisdiction of Relative <u>Gram Punchayat (s) in SURATGARH</u> tehsils Distt. Sri Ganganagar.

It is further certified that :-

के

न्त

- (a) the complete process for identification and settlement of rights under the FRA has been carried out for the entire <u>21.2752</u> hectares of forest area proposed for diversion. A copy of records of all consultations and meetings of the Forest Rights Committee(s), Gram Sabha(s), Sub-Division Level Committee(s) and the District Level Committee are enclosed as Annexure-I to
   Annexure-II
- (b) the proposal for such diversion (with full details of the project and its implications, in vernacular/ local language) have been placed before each concerned Gram Sabha of forest-dwellers, who eligible under the FRA;
- (c) the each of concerned Gram Sabha(s), has certified that all formalities/processes under the FRA have been carried out, and that they have given their consent to the proposed diversion and the compensation and ameliorative measures, if any, having understood the purpose and details of proposed diversion. A copy of certificate issued by the gram sabha of <u>Gram Panchayat</u> (s) is enclosed as annexure –II.
- (d) the discussion and decisions on such proposals had taken pace only when there was a quorum of minimum 50% of the members of. <u>Gram Sabha</u> present;
- (e) the diversion of forest land for facilities managed by the Government as required under section
   3 (2) of the FRA have been completed and the Gram Sabhas have given their consent to it;
- (f) The Purposed does not involve recognised rights of Primitive Tribal Groups' and Pre-Agricultural Communities.

Ends.: As above.

(Ashutosh Ojha) Dist. Forest Officer, Sri Ganganagar

(Mahaveer Prasad Varma) District Collector, Sri Ganganagar



( सड्क परिवहन और राजमार्ग मंत्रालय ) परियोजना कार्यान्वयन इकाई, हनुमानगढ् 191, कोर्ट रोड, नजदीक सिटी पुलिस स्टेशन, हनुमानगढ़ जंक्शन- 335512

Hanumangarh Junction,- 335512

दूरभाष / Phone : 01552-260069 ई-मेल/ E-mail : piuhanumangarh@nhai.org piuhanuman@gmail.com







### Stage-I Compliance Report - Rajasthan project (FP/RJ/ROAD/37034/2019)

	SI.	Stage-I points	NHAI/User Agency Compliance
	1	Legal Status of the forest land shall remain unchanged.	In Compliance
0	2	Compensatory afforestation shall be taken up by the Forest Department over 127.5152 ha degraded forest land (Compartment/Khasra No. 1 Village Chak 329.700 RD & 244 RD, Tehsil Lunkaransar, District-Bikaner), (Compartment/Khasra No. 1, Village Sonari Meghsinghpura, Tehsil Nohar, District Hanumangarh), (Compartment/Khasra No. 3PPN, Village 3PPN, Tehsil Suratgarh, District- Sriganganagar) at the cost of the user agency. As far as possible, a mixture of local indigenous species shall be planted and monoculture of any species may be avoided.	approved CA scheme of GoR.
	3	The cost of compensatory afforestation at the prevailing wage rate as per compensatory afforestation scheme and the cost of survey, demarcation and erection of permanent pillars if required on the CA land shall be deposited in advance with the Forest Department by the project authority. The CA will be maintained for 10 years. The scheme may include appropriate provision for anticipated cost increase for works scheduled for subsequent years.	In Compliance as per the approved CA scheme and demand notes raised by concerned DCF's. CA, NPV, Pillar fixing cost, etc already deposited by NEFT/DD as per Annexure-1 in CAMPA account and respective DCF offices
	4	The State Government shall charge the Net Present Value (NPV) for the 63.6807 ha. forest area to be diverted under this proposal from the user agency as per the orders of the Hon'ble Supreme Court of India dated: 30/10/2002, 01/08/2003, 28/03/2008, 24/04/2008 and 09/05/2008 in IA No. 566 in WP (C) No. 202/1995 and as per the guidelines issued by the Ministry vide letters No. 5-1/1998-FC (Pt.II) dated: 18.09.2003, as well as letter No. 5-2/2006-FC dated: 03/10/2006 and 5-3/2007-FC dated: 05/02/2009 in this regard.	In Compliance as per the approved CA scheme and demand notes raised by concerned DCF's. CA, NPV, Pillar fixing cost, etc already deposited by NEFT/DD as per Annexure-1 in CAMPA account and respective DCF offices
0	5	Additional amount of the NPV of the diverted forest land, if any, becoming due after finalization of the same by the Hon'ble Supreme Court of India on receipt of the report from the Expert Committee, shall be charged by the State Government from the User Agency. The User Agency shall furnish an undertaking to this effect.	Undertaking Furnished Annexure-2. आश्विम् अनेस उप स्टेन स्टेव्स अंडांगावर्ग्स (सज्
प्रबन्धक (तल्ह्र))	Manager	Tech	- 1 185 ···

NHAI, PIU-Hanumangarh

	<ul> <li>परियोजना कार्यान्वयन इकाई, हनुमानगढ़</li> <li>191, कोर्ट रोड, नजदीक सिटी पुलिस स्टेशन, हनुमानगढ़ जंक्शन- 335512</li> <li>National Highways Authority of India (Ministry of Road Transport &amp; Highways)</li> <li>Project Implementation Unit, Hanumangarh 191, Court Road, Near City Police Sation,</li> </ul>	piuhanuman@gma र्णि भारतमाला प्रगति के पथ पर अग्रसर
को ओर 6	Hanumangarh Junction335512 User agency shall restrict the felling of trees to minimum number in the diverted forest land and the trees shall be felled under the strict supervision of the State Forest Department and the cost of felling of trees shall be deposited by the User Agency with the State Forest Department.	In Compliance
7	As far as possible maximum number of trees shall be translocated according to detailed scheme for translocation of suitable plants prepared in consultation with the State Forest Department and the cost for the same shall be borne by the User Agency.	
8	Road side plantation shall be done according to a scheme for Road side plantation as per IRC norms prepared in consultation with the State Forest Department and the cost for the same shall be borne by the user Agency.	
9	The complete compliance of the FRA, 2006 shall be ensured by way of prescribed certificate from the concerned District Collector.	In Compliance. All the FRA Certificates of Bikaner, Hanumangarh and Sriganganagar districts are attached herewith. (Annexure-7)
10	User agency shall raise strip plantation on both sides and central verge of the road as per the IRC norms.	In Compliance
11	Speed regulating signage will be erected along the road at regular intervals in the Protected Areas/Forest Areas.	In Compliance
12	The user agency shall provide suitable under/over pass in Protected Area/Forest Area as per recommendations of CWLW/NBWL/FAC/REC.	In Compliance as per norms if required
13	User Agency shall obtain Environmental Clearance as per the provisions of the Environmental (Protection) Act, 1986, if applicable.	In Compliance, EC received and attached Annexure-3
14	The layout plan of the proposal shall not be changed without prior approval of Central Government.	In Compliance
15	No labour camp shall be established on the forest land.	In Compliance
16	Sufficient firewood, preferably the alternate fuel, shall be provided by the User Agency to the labourer after purchasing the same from the State Forest Department or the Forest Development Corporation or any other legal source or alternate fuel.	In Compliance
17	The boundary of the diverted forest land shall be suitably demarcated on ground at the project cost, as per the directions of the concerned Divisional Forest Officer.	In Compliance

NHAI, PIU Hanumangarh

भागगणा. प.का.इं. हनुमानगढ्/ NHAI. PIU-Hanumangarh

**	<ul> <li>(सडक परिवहन और राजमार्ग मंत्रालय) परियांजना कार्यान्वयन इकाई, हनुमानगढ 191, कोर्ट रोड, नजदीक सिटी पुलिस स्टेशन, हनुमानगढ जंक्शन- 335512</li> <li>National Highways Authority of India (Ministry of Road Transport &amp; Highways)</li> <li>Project Implementation Unit, Hanumangarh 191, Court Road, Near City Police Sation, Hanumangarh Junction, - 335512 No additional or new path will be constructed inside the</li> </ul>	piuhanuman@gmai
10	forest area for transportation of construction materials for execution of the project work.	
19	The period of diversion under this approval shall be co- terminus with the period of lease to be granted in favour of the user agency or the project life, whichever is less.	
20	The forest land shall not be used for any purpose other than that specified in the project proposal.	In Compliance
21	The forest land proposed to be diverted shall under no circumstances be transferred to any other agencies, department or person without prior approval of Govt. of India.	In Compliance
22	DFO should submit a certificate, certifying that no work has been executed in violation of Forest (Conservation) Act, 1980 in the said proposal.	In Compliance
23	Violation of any of these conditions will amount to violation of Forest (Conservation) Act, 1980 and action would be taken as per the MoEF&CC Guideline F.No. 11-42/2017-FC dated: 29.01.2018.	In Compliance
24	Before the sanction of this project, user agency must take approval from State Government as per Aravali Notification dated: 07.05.1992.	In Compliance, the said project road does not pass through any mountainous tracts/districts of the Aravalli hills as per notification. (Enclosed Notification Annexure-8)
25	The Project Proponent (NHAI) must allow free movement of vehicles of the Forest Department on official duty.	In Compliance as per NHAI guidelines
26	Any other condition that the Ministry of Environment, Forests & Climate Change may stipulate from time to time in the interest of conservation, protection and development of forests & wildlife.	In Compliance
27	All the funds received from the user agency under the project shall be transferred/deposited to CAMPA fund only through e-portal (https://parivesh.nic.in).	Funds deposited in CAMPA accounted as per details Annexure-4
28	The compliance report shall be uploaded on e-portal (https://parivesh.nic.in).	In Compliance

Annexure-5: Advertisements in 2 papers, one Hindi one English newspapers

Annexure-6: All undertakings for the Stage-I compliance on NHAI Letter head and Rs.100/- Non-Judicial Stamp paper.

C

आस

उप य

A STITL ITE

125 की

TIGHT

प्रवन्धक तिक Hanager (Tech.)

भारतका, प.का.ई. ानानगढ़/ NHAI, PIU Hanumangariporate Office: G-5 & 6, Sector-10, Dwarka, New Delhi-110075 : SE25 Web: www.Hillai.Brg. ई. हनुमानगढ़/ NHAI, PIU Hanumangariporate Office: G-5 & 6, Sector-10, Dwarka, New Delhi-110075 : NHAI, PIU-Hanumangari oject Director NHAI, PIU-Hanumangarh



भारतीय राष्ट्रीय राजमार्ग प्राधिकरण सडक परिवहन और राजमार्ग मंत्रालय ) परियोजना कार्यान्वयन इकाई, हनुमानगढ 191, कोर्ट रोड, नजदीक सिटी पुलिस स्टेशन, हनमानगढ जंक्शन- 335512

दरभाष / Phone : 01552-260069 ई-मेल/ E-mail : piuhanumangarh@nhai.org piuhanuman@gmail.com



National Highways Authority of India (Ministry of Road Transport & Highways) Project Implementation Unit, Hanumangarh 191, Court Road, Near City Police Sation, Hanumangarh Junction,- 335512



# **UNDERTAKING (NPV)**

We/I General Manager (Tech) & Project Director National Highway Authority of India PIU Hanumangarh are/am willing to pay the Net Present Value (NPV) for the 63.6807 ha. of Forest Land to be diverted for the said non forestry purpose as per the Hon. Supreme Court's order.

The Revision of rate of NPV is under consideration of the expert committee appointed by the Hon. Supreme Court. Therefore the user agency mentioned above also undertakes to pay difference if any in case of upward revision of the NPV.

Place-Hanumangarh Date-03.11.2020

General Managor (Tech) & Project Director National Highway Authority of India

34 6

श्रीगणानगर (राज.) इ.न. 18925

जाक/Project Director परियोजना भागगाम प्रकोई हनगानगढ़। NHAI, PIC Hanumangach

NHAI, PIU Hanumangarh प्रबन्धक (ते Menager (Tech.)

भाराराप्रा. प.का.ई. हन्मानगढ/ NHAI, PIU Hanumangarh

प्रवन्धक (तक )/Manager (Tech.) भारत्यात्रा, प.का.ई. "[मानगढ/

मुख्यालय : जी-5 एवं 6, सेक्टर- 10, द्वारका, नई दिल्ली - 110075 : Web: www.nhai.org. Corporate Office: G-5 & 6, Sector-10, Dwarka, New Delhi-110075 : Pg097



( सड्क परिवहन और राजमार्ग मंत्रालय ) परियोजना कार्यान्वयन इकाई, हनुमानगढ 191, कोर्ट रोड, नजदीक सिटी पुलिस स्टेशन, हनुमानगढ जंक्शन- 335512 दूरभाष / Phone : 01552-260069 ई-मेल/ E-mail : piuhanumangarh@nhai.org piuhanuman@gmail.com





National Highways Authority of India (Ministry of Road Transport & Highways) Project Implementation Unit, Hanumangarh 191, Court Road, Near City Police Sation, Hanumangarh Junction,- 335512

- Sub: Construction of 4/6 lane road from Choutala in Sirsa district in the state of Haryana to Rasiser in Bikaner district in the state of Rajasthan from CH (-0.300) km to 252.500 km. This is a part of Amritsar to Kandla Express Way under Bharatmala Pariyojana. Diversion of 63.6807 ha forest land in favour of National Highways Authority of India PIU Hanumangarh.
- Ref: Stage-I Compliance Report Rajasthan project (FP/RJ/ROAD/37034/2019), RO Ministry file No. 8B/Raj/06/25/2020/FC/854 dated 02.09.2020.

### UNDERTAKING

sı.	Stage-I points	NHAI Compliance
1	Legal Status of the forest land shall remain unchanged.	In Compliance, Legal status will remain unchanged

गानगर (सज.) गोद नं. 18925

प्रबन्धक (तकः)/श्विनाधुवन (Tech.) भारतराप्रा, प का.ई ः गुपानगढ़/ NHAL PIU Hanumangarh

परियोजन निरंशक (Project Director भागगणा एका के नेपानगढा NHAI PIU Hanumangarh

Place- Hanumangarh Date- 21.12.2020

General Manager (Tech) & Project Director National Highway Authority of India

set/Project Director परियोजना भागगापा किके हन्मानाह NHAL PILLHamuniangach

प्रबन्धक (तर्क.)मणब्तबger (Tech.) भाराराप्रा. प.का.ई. न्युमानगढ़/

NHAI, PIU, Hanumangarh



( सड़क परिवहन और राजमार्ग मंत्रालय ) परियोजना कार्यान्वयन इकाई, हनुमानगढ़ 191, कोर्ट रोड, नजदीक सिटी पुलिस स्टेशन, हनुमानगढ़ जंक्शन- 335512 दूरभाष / Phone : 01552-260069 ई-मेल/ E-mail : piuhanumangarh@nhai.org piuhanuman@gmail.com





National Highways Authority of India (Ministry of Road Transport & Highways) Project Implementation Unit, Hanumangarh 191, Court Road, Near City Police Sation, Hanumangarh Junction,- 335512

- Sub: Construction of 4/6 lane road from Choutala in Sirsa district in the state of Haryana to Rasiser in Bikaner district in the state of Rajasthan from CH (-0.300) km to 252.500 km. This is a part of Amritsar to Kandla Express Way under Bharatmala Pariyojana. Diversion of 63.6807 ha forest land in favour of National Highways Authority of India PIU Hanumangarh.
- Ref: Stage-I Compliance Report Rajasthan project (FP/RJ/ROAD/37034/2019), RO Ministry file No. 8B/Raj/06/25/2020/FC/854 dated 02.09.2020.

### UNDERTAKING

Compensatory afforestation shall be taken up by the In Compliance 2 as Forest Department over 127.5152 ha degraded forest per the approved CA scheme of GoR. land (Compartment/Khasra No. 1 Village Chak 329.700 RD & 244 RD, Tehsil Lunkaransar, District-Bikaner), Village Sonari (Compartment/Khasra No. 1. Meghsinghpura, Tehsil Nohar, District Hanumangarh), (Compartment/Khasra No. 3PPN, Village 3PPN, Tehsil Suratgarh, District-Sriganganagar) at the cost of the user agency. As far as possible, a mixture of local indigenous species shall be planted and monoculture of any species may be avoided.

Place- Hanumangarh Date- 21.12.2020 विश्वमान्द्रा ( राज.) परियोजना निटेलक/Project Director ोड नं. 18935 प्रजन्धक (तक भारतराष्ट्रा, य.सा.डे. इन्यानगढ्/ #Manager (Tech.) भाराराप्ता. प.का.ई. हन्मानगढ/ NHAL PILL Hanumangarh NHAI, PIU. Hanumangarh roject Director General Manager (Tech) & Project Director प्रबन्धक (तर्क /Manager (Tech.) National Highway Authority of India भारारामा. प.का.ई. नामानगढ/ NHAI, PIU Hanumangarh



( सड्क परिवहन और राजमार्ग मंत्रालय ) परियोजना कार्यान्वयन इकाई, हनुमानगढ 191, कोर्ट रोड, नजदीक सिटी पुलिस स्टेशन, हनुमानगढ जंक्शन- 335512 दूरभाष / Phone : 01552-260069 ई-मेल/ E-mail : piuhanumangarh@nhai.org piuhanuman@gmail.com





National Highways Authority of India (Ministry of Road Transport & Highways) Project Implementation Unit, Hanumangarh 191, Court Road, Near City Police Sation, Hanumangarh Junction,- 335512

- Sub: Construction of 4/6 lane road from Choutala in Sirsa district in the state of Haryana to Rasiser in Bikaner district in the state of Rajasthan from CH (-0.300) km to 252.500 km. This is a part of Amritsar to Kandla Express Way under Bharatmala Pariyojana. Diversion of 63.6807 ha forest land in favour of National Highways Authority of India PIU Hanumangarh.
- Ref: Stage-I Compliance Report Rajasthan project (FP/RJ/ROAD/37034/2019), RO Ministry file No. 8B/Raj/06/25/2020/FC/854 dated 02.09.2020.

### UNDERTAKING

The cost of compensatory afforestation at In Compliance as per the 3 CA scheme approved and the prevailing wage rate as per compensatory afforestation scheme and the demand notes raised by concerned DCF's. cost of survey, demarcation and erection of permanent pillars if required on the CA land shall be deposited in advance with the Forest CA, NPV, Pillar fixing cost, etc deposited Department by the project authority. The CA already by will be maintained for 10 years. The scheme NEFT/DD as per Annex-1 in may include appropriate provision for CAMPA account and respective DCF offices anticipated cost increase for works scheduled for subsequent years.

प्रबन्धक (सर्व:)/Manager (Tech.) की भाराराप्रा. प.का.ई. हेनुमानगढ़/ NHAI, PIU. Hanumangarh

प्रबन्धक (तक) Manager (Tech.)

भारतराप्रा, प.का.ई. रान्मानगढ़/

NHAI, PIU Hanumangarh

आश्तोष/आझा ॥3 उप वन सेरक्षक श्रीगंगानगर (राज.) कोड नं. 18925

परियोजन सिर्ज़क/Project Director भारमधाः प.कार्डः हनुपानगढ् ' NHAL PIU-Hanuman çarh Place- Hanumangarh Date- 21.12.2020

Project Director Harris 14

General Manager (Tech) & Project Director National Highway Authority of India

मुख्यालय : जी-5 एवं 6, सेक्टर- 10, द्वारका, नई दिल्ली - 110075 : Corporate Office: G-5 & 6, Sector-10, Dwarka, New Delhi-110075 : Pq100



( सड़क परिवहन और राजमार्ग मंत्रालय ) परियोजना कार्यान्वयन इकाई, हनुमानगढ़ 191, कोर्ट रोड, नजदीक सिटी पुलिस स्टेशन, हनुमानगढ़ जंक्शन- 335512 दूरभाष / Phone : 01552-260069 ई-मेल/ E-mail : piuhanumangarh@nhai.org piuhanuman@gmail.com





National Highways Authority of India (Ministry of Road Transport & Highways) Project Implementation Unit, Hanumangarh 191, Court Road, Near City Police Sation, Hanumangarh Junction,- 335512

- Sub: Construction of 4/6 lane road from Choutala in Sirsa district in the state of Haryana to Rasiser in Bikaner district in the state of Rajasthan from CH (-0.300) km to 252.500 km. This is a part of Amritsar to Kandla Express Way under Bharatmala Pariyojana. Diversion of 63.6807 ha forest land in favour of National Highways Authority of India PIU Hanumangarh.
- Ref: Stage-I Compliance Report Rajasthan project (FP/RJ/ROAD/37034/2019), RO Ministry file No. 8B/Raj/06/25/2020/FC/854 dated 02.09.2020.

### UNDERTAKING

The State Government shall charge the Net In Compliance as per the 4 Present Value (NPV) for the 63.6807 ha. forest approved CA scheme and area to be diverted under this proposal from the demand notes raised by user agency as per the orders of the Hon'ble concerned DCF's. Supreme Court of India dated: 30/10/2002, 01/08/2003, 28/03/2008, 24/04/2008 CA, NPV, Pillar fixing cost, and 09/05/2008 in IA No. 566 in WP (C) No. 202/1995 etc already deposited by and as per the guidelines issued by the Ministry NEFT/DD as per Annex-1 in CAMPA account and vide letters No. 5-1/1998-FC (Pt.II) dated: 18.09.2003, as well as letter No. 5-2/2006-FC respective DCF offices dated: 03/10/2006 and 5-3/2007-FC dated: 05/02/2009 in this regard.

utral an friend / Project Director

भागगण् पत्रगई हेनसामगत्र

NHAL PIL Hanumangarh

आश्वतीय ओझा ॥ उप येन देरक प्रबन्धक (तर्फ मर्ग्रहात्व) भारताप्रा. प.का.इं. न्नुमानगढ़/ NHAI, PIU Hanumangarh

प्रत्यन्धक (तक Manager (Tech.) भावराया. प.का.ई. गामानगढ/ NHAL PIU Hanumangarh

Place- Hanumangarh Date- 21.12.2020

Project Director 3177

General Manager (Tech) & Project Director National Highway Authority of India



( सड़क परिवहन और राजमार्ग मंत्रालय ) परियोजना कार्यान्वयन इकाई, हनुमानगढ 191, कोर्ट रोड, नजदीक सिटी पुलिस स्टेशन, हनुमानगढ जंक्शन- 335512 दूरभाष / Phone : 01552-260069 ई-मेल/ E-mail : piuhanumangarh@nhai.org piuhanuman@gmail.com



National Highways Authority of India (Ministry of Road Transport & Highways) Project Implementation Unit, Hanumangarh 191, Court Road, Near City Police Sation, Hanumangarh Junction,- 335512



- Sub: Construction of 4/6 lane road from Choutala in Sirsa district in the state of Haryana to Rasiser in Bikaner district in the state of Rajasthan from CH (-0.300) km to 252.500 km. This is a part of Amritsar to Kandla Express Way under Bharatmala Pariyojana. Diversion of 63.6807 ha forest land in favour of National Highways Authority of India PIU Hanumangarh.
- Ref: Stage-I Compliance Report Rajasthan project (FP/RJ/ROAD/37034/2019), RO Ministry file No. 8B/Raj/06/25/2020/FC/854 dated 02.09.2020.

### UNDERTAKING

Additional amount of the NPV of the diverted forest	Undertaking
изания или стория стории С	
same by the Hon'ble Supreme Court of India on	
receipt of the report from the Expert Committee, shall	Annexure-2
be charged by the State Government from the User	
Agency. The User Agency shall furnish an undertaking	
to this effect.	

परियोजन मिलिक /Project Director

भागमधा धारता हे तम्प्रामध्वा

NELAI PIL Hanumanyarh

उप वान अंगिमानगर प्रवन्धक (भ फोड ने. 18925 AAManager (Tech.) भारारायाः प.का.ई. इन्मानगढ/ NHAI, PIU. Hanumangarh प्रबन्धक (तक.🛈 nager (Tech.)

भाराराप्रा. प.का.ई. तनुमानगढ़/ NHAI, PIU Hanumangarh

Place- Hanumangarh Date- 21.12.2020

General Manager (Tech) & Project Director National Highway Authority of India



( सड़क परिवहन और राजमार्ग मंत्रालय ) परियोजना कार्यान्वयन इकाई, हनुमानगढ़ 191, कोर्ट रोड, नजदीक सिटी पुलिस स्टेशन, हनुमानगढ़ जंक्शन- 335512 दूरभाष / Phone : 01552-260069 ई-मेल/ E-mail : piuhanumangarh@nhai.org piuhanuman@gmail.com





National Highways Authority of India (Ministry of Road Transport & Highways) Project Implementation Unit, Hanumangarh 191, Court Road, Near City Police Sation, Hanumangarh Junction,- 335512

- Sub: Construction of 4/6 lane road from Choutala in Sirsa district in the state of Haryana to Rasiser in Bikaner district in the state of Rajasthan from CH (-0.300) km to 252.500 km. This is a part of Amritsar to Kandla Express Way under Bharatmala Pariyojana. Diversion of 63.6807 ha forest land in favour of National Highways Authority of India PIU Hanumangarh.
- Ref: Stage-I Compliance Report Rajasthan project (FP/RJ/ROAD/37034/2019), RO Ministry file No. 8B/Raj/06/25/2020/FC/854 dated 02.09.2020.

### UNDERTAKING

6 User agency shall restrict the felling of trees to minimum In Compliance number in the diverted forest land and the trees shall be felled under the strict supervision of the State Forest Department and the cost of felling of trees shall be deposited by the User Agency with the State Forest Department.

utalan (aim) Project Director भारतगर्ग य को है हन्दायगढ़ NHAL SHE Hanumangarh

आहम कर

18335

General Manager (Tech)

Place- Hanumangarh Date- 21.12.2020

Project Director

National Highway Authority of India

प्रबन्धक (तक)/ gar (Tech.) [िलगह/ भारत्यमा. प.ला.ई. NHAI, FIU. Hanumangarh

प्रवन्धक (तेकः)/Manager (Tech.) भाराराप्रा. प.का.ई. न्नुमानगढ़/ NHAI, PIU. Hanumangarh आसताह

গ্রীর্থানসমূহ (য়াজ.)

103 1. 18928

डेप दान



( सड़क परिवहन और राजमार्ग मंत्रालय ) परियोजना कार्यान्वयन इकाई, हनुमानगढ़ 191, कोर्ट रोड, नजदीक सिटी पुलिस स्टेशन, हनुमानगढ़ जंक्शन- 335512 दूरभाष / Phone : 01552-260069 ई-मेल/ E-mail : piuhanumangarh@nhai.org piuhanuman@gmail.com



National Highways Authority of India (Ministry of Road Transport & Highways) Project Implementation Unit, Hanumangarh 191, Court Road, Near City Police Sation, Hanumangarh Junction,- 335512



- Sub: Construction of 4/6 lane road from Choutala in Sirsa district in the state of Haryana to Rasiser in Bikaner district in the state of Rajasthan from CH (-0.300) km to 252.500 km. This is a part of Amritsar to Kandla Express Way under Bharatmala Pariyojana. Diversion of 63.6807 ha forest land in favour of National Highways Authority of India PIU Hanumangarh.
- Ref: Stage-I Compliance Report Rajasthan project (FP/RJ/ROAD/37034/2019), RO Ministry file No. 8B/Raj/06/25/2020/FC/854 dated 02.09.2020.

# UNDERTAKING

7	As far as possible maximum number of trees shall be translocated according to detailed scheme for translocation of suitable plants prepared in consultation with the State Ferret Department and the sect for the	
	with the State Forest Department and the cost for the same shall be borne by the User Agency.	

परियोजन जि Project Director MILITY & FIRE PRINTER Negt Pay Handmangath

Place- Hanumangarh Date- 21.12.2020

亦 /groject Director मग्दाप्रात 277 1 17 3

General Manager (Tech) & Project Director National Highway Authority of India

प्रबन्धक (तक.)/Manager (Tec!1.) भाराराप्रा. प.का.ई. हनुमानगढ़/ NHAI, PIU. Hanumangarh

प्रबन्धक (तक.)/Manager (Tech.)

भाराराप्रा. प.का.ई. लनुमानगढ/

NHAI, PIU, Hanumangarh

आशुतोष ओझा ॥s उप यन सरक्षक श्रीपंगानगर (गज.) योड् नं. 18925



( सड़क परिवहन और राजमार्ग मंत्रालय ) परियोजना कार्यान्वयन इकाई, हनुमानगढ् 191, कोर्ट रोड, नजदीक सिटी पुलिस स्टेशन, हनुमानगढ् जंक्शन- 335512 दूरभाष / Phone : 01552-260069 ई-मेल/ E-mail : piuhanumangarh@nhai.org piuhanuman@gmail.com





National Highways Authority of India (Ministry of Road Transport & Highways) Project Implementation Unit, Hanumangarh 191, Court Road, Near City Police Sation, Hanumangarh Junction,- 335512

- Sub: Construction of 4/6 lane road from Choutala in Sirsa district in the state of Haryana to Rasiser in Bikaner district in the state of Rajasthan from CH (-0.300) km to 252.500 km. This is a part of Amritsar to Kandla Express Way under Bharatmala Pariyojana. Diversion of 63.6807 ha forest land in favour of National Highways Authority of India PIU Hanumangarh.
- Ref: Stage-I Compliance Report Rajasthan project (FP/RJ/ROAD/37034/2019), RO Ministry file No. 8B/Raj/06/25/2020/FC/854 dated 02.09.2020.

### UNDERTAKING

8 Road side plantation shall be done according to a scheme In Compliance for Road side plantation as per IRC norms prepared in consultation with the State Forest Department and the cost for the same shall be borne by the user Agency.

Place- Hanumangarh Date- 21.12.2020

सुनियोजन विश्वते /Project Director भारताज्ञ च राष्ट्र इन्याराह NHAL PIL Han स्वव gath

Project Director

General Manager (Tech) & Project Director National Highway Authority of India

प्रबन्धक (तक.)/Manager (Tech.)

प्रबन्धक (तक.)//

भाराराप्रा. प.का.इं. गत्मानगढ/

NHAI, PIU, Hanumangarh

Ger (Tech)

भारासमा. प.का.ई. होमानगढ़/ NHAI, PIU Hanumangarh

ओझा गाउ उप वन सरक्षक श्रीगंगानगर (राज.) कोड नं. 18925



( सड़क परिवहन और राजमार्ग मंत्रात्नय ) परियोजना कार्यान्वयन इकाई, हनुमानगढ़ 191, कोर्ट रोड, नजदीक सिटी पुलिस स्टेशन, हनुमानगढ़ जंक्शन- 335512 दूरभाष / Phone : 01552-260069 ई-मेल/ E-mail : piuhanumangarh@nhai.org piuhanuman@gmail.com



National Highways Authority of India (Ministry of Road Transport & Highways) Project Implementation Unit, Hanumangarh 191, Court Road, Near City Police Sation, Hanumangarh Junction,- 335512



- Sub: Construction of 4/6 lane road from Choutala in Sirsa district in the state of Haryana to Rasiser in Bikaner district in the state of Rajasthan from CH (-0.300) km to 252.500 km. This is a part of Amritsar to Kandla Express Way under Bharatmala Pariyojana. Diversion of 63.6807 ha forest land in favour of National Highways Authority of India PIU Hanumangarh.
- Ref: Stage-I Compliance Report Rajasthan project (FP/RJ/ROAD/37034/2019), RO Ministry file No. 8B/Raj/06/25/2020/FC/854 dated 02.09.2020.

# UNDERTAKING

9	The complete compliance of the	FRA certificate for District Bikaner
		(39.9826 Hactare) is herewith
	of prescribed certificate from the	submitted and Hanumangarh and
	concerned District Collector.	Sriganganagar will be submitted at the
		earliest when received from respective
		DC/DM offices. (Annuxure-7)

Place- Hanumangarh Date- 21.12.2020

roject Director

utainen Frider Project Director भारतगढ़ा प्रता हे, हनुयानगढ़/ NHAL PIU Hanumangarh

प्रबन्धक (तक )7Manager (Tech.) भाराराप्रा. प.का.ई. लन्मानगढ/ NHAI, PIU Hanumangarh

प्रवन्धक (तक जिलित) भारतज्ञा. प.का.ई. टतुमानगढ/ NHAI, PIU. Hanumangerh

General Manager (Tech) & Project Director National Highway Authority of India

Aतेता त्व ডা খন 2018155 श्रीगंगलगर (राज.) कोड नं. 18925



**National Highways Authority of India** 

( सड्क परिवहन और राजमार्ग मंत्रालय ) परियोजना कार्यान्वयन इकाई, हनुमानगढ् 191, कोर्ट रोड, नजदीक सिटी पुलिस स्टेशन, हनुमानगढ् जंक्शन- 335512 दूरभाष / Phone : 01552-260069 ई-मेल/ E-mail : piuhanumangarh@nhai.org piuhanuman@gmail.com





(Ministry of Road Transport & Highways) Project Implementation Unit, Hanumangarh 191, Court Road, Near City Police Sation, Hanumangarh Junction,- 335512

- Sub: Construction of 4/6 lane road from Choutala in Sirsa district in the state of Haryana to Rasiser in Bikaner district in the state of Rajasthan from CH (-0.300) km to 252.500 km. This is a part of Amritsar to Kandla Express Way under Bharatmala Pariyojana. Diversion of 63.6807 ha forest land in favour of National Highways Authority of India PIU Hanumangarh.
- Ref: Stage-I Compliance Report Rajasthan project (FP/RJ/ROAD/37034/2019), RO Ministry file No. 8B/Raj/06/25/2020/FC/854 dated 02.09.2020.

# UNDERTAKING

9.	The complete compliance of the FRA, 2006 shall be ensured by way of prescribed	In Compliance.
	certificate from the concerned District Collector.	All the FRA Certificates of Bikaner, Hanumangarh and Sriganganagar districts are Attached herewith. (Annexure-7).

Place- Hannumangarh Date- 25.01.2021 परियोजना निदेशक Project Director भागगण्ण. प.काई हनुपानगढ्/ NHAI. PlU-Hanumangarh

प्रबन्धक (सक.)/Manager (Tech.)

भाराराप्रा, प.का.ई. हनुमानगढ़/ NHAI, PIU: Hanumar जिम्ना Paral Manager (Tech) & Project Director National Highway Authority of India





(सड्क परिवहन और राजमार्ग मंत्रालय) परियोजना कार्याव्ययन इकाई, हनुमानगढ 191, कोर्ट रोड, नजदीक सिटी पुलिस स्टेशन, हनुमानगढ जंक्शन- 335512 दूरभाष / Phone : 01552-260069 ई-मेल/ E-mail : piuhanumangarh@nhai.org piuhanuman@gmail.com



National Highways Authority of India (Ministry of Road Transport & Highways) Project Implementation Unit, Hanumangarh 191, Court Road, Near City Police Sation, Hanumangarh Junction,- 335512



- Sub: Construction of 4/6 lane road from Choutala in Sirsa district in the state of Haryana to Rasiser in Bikaner district in the state of Rajasthan from CH (-0.300) km to 252.500 km. This is a part of Amritsar to Kandla Express Way under Bharatmala Pariyojana. Diversion of 63.6807 ha forest land in favour of National Highways Authority of India PIU Hanumangarh.
- Ref: Stage-I Compliance Report Rajasthan project (FP/RJ/ROAD/37034/2019), RO Ministry file No. 8B/Raj/06/25/2020/FC/854 dated 02.09.2020.

#### UNDERTAKING

10User agency shall raise strip plantation on both sides and<br/>central verge of the road as per the IRC norms.In Compliance

परियोजन निटेनक Project Director भाराराष्ट्रा यक्त हे हन्मानगढ / NHAI PIL Hanumangarh

Place- Hanumangarh Date- 21.12.2020

TA/Project Director

General Manager (Tech) & Project Director National Highway Authority of India

प्रबन्धक (त्तर्क Manager (Tech.) भाराराप्रा. प.का.ई. लनुमानगढ़/ NHAI, PIU. Hanumangarh

प्रबन्धक (तर्फ, VAAanager (Tech.) भाराराग्रा, प.का.ई. न्नुमानगढ़/ NHAI, PIU. Hanumangarh

उप वनः APES 2100 ात ( राज. ) 18923



( सड़क परिवहन और राजमार्ग मंत्रालय ) परियोजना कार्यान्वयन इकाई, हनुमानगढ़ 191, कोर्ट रोड, नजदीक सिटी पुलिस स्टेशन, हनुमानगढ़ जंक्शन- 335512 दूरभाष / Phone : 01552-260069 ई-मेल/ E-mail : piuhanumangarh@nhai.org piuhanuman@gmail.com





National Highways Authority of India (Ministry of Road Transport & Highways) Project Implementation Unit, Hanumangarh 191, Court Road, Near City Police Sation, Hanumangarh Junction,- 335512

- Sub: Construction of 4/6 lane road from Choutala in Sirsa district in the state of Haryana to Rasiser in Bikaner district in the state of Rajasthan from CH (-0.300) km to 252.500 km. This is a part of Amritsar to Kandla Express Way under Bharatmala Pariyojana. Diversion of 63.6807 ha forest land in favour of National Highways Authority of India PIU Hanumangarh.
- Ref: Stage-I Compliance Report Rajasthan project (FP/RJ/ROAD/37034/2019), RO Ministry file No. 8B/Raj/06/25/2020/FC/854 dated 02.09.2020.

#### UNDERTAKING

**11**Speed regulating signage will be erected along the road at<br/>regular intervals in the Protected Areas/Forest Areas.In Compliance

परियोजन निरोजन/Project Director भागसण् २ स्ट ई. हम्मानाद् / NHAL PIC-Hanumangarh

Place- Hanumangarh Date- 21.12.2020

ect Director ATTITUT IL-L

General Manager (Tech) & Project Director National Highway Authority of India

प्रवन्धक (तक JManager (Tech.) भाराराप्रा. प.का.ई. न्नुमानगढ़/ NHAI, PIU. Hanumangarh

प्रबन्धक (तक.)/Manager (Tech.)

भारारात्रा. ष.का.ई. तनुमानगढ/ NHAI, PIU. Hanumangarh

Cerop. াহ (যান.) 18925



National Highways Authority of India

( सड़क परिवहन और राजमार्ग मंत्रालय ) परियोजना कार्यान्वयन इकाई, हनुमानगढ़ 191, कोर्ट रोड, नजदीक सिटी पुलिस स्टेशन, हनुमानगढ़ जंक्शन- 335512 दूरभाष / Phone : 01552-260069 ई-मेल/ E-mail : piuhanumangarh@nhai.org piuhanuman@gmail.com





(Ministry of Road Transport & Highways) Project Implementation Unit, Hanumangarh 191, Court Road, Near City Police Sation, Hanumangarh Junction,- 335512

- Sub: Construction of 4/6 lane road from Choutala in Sirsa district in the state of Haryana to Rasiser in Bikaner district in the state of Rajasthan from CH (-0.300) km to 252.500 km. This is a part of Amritsar to Kandla Express Way under Bharatmala Pariyojana. Diversion of 63.6807 ha forest land in favour of National Highways Authority of India PIU Hanumangarh.
- Ref: Stage-I Compliance Report Rajasthan project (FP/RJ/ROAD/37034/2019), RO Ministry file No. 8B/Raj/06/25/2020/FC/854 dated 02.09.2020.

#### UNDERTAKING

The user agency shall provide suitable under/over pass In Compliance 12 as if in Protected Area/Forest Area as per recommendations per norms of CWLW/NBWL/FAC/REC. required Place- Hanumangarh Date-21.12.2020 परियोजना निरेगक/Project Director ध्याणगणप्रा य.सः ई हल्म्यानसङ्घर NHAL 28 Hanumandarh Project Director General Manager (Tegn) & Project Director प्रबन्धक (तवर Manager (Tech.) National Highway Authority of India भाराराम्राः प.का.ई. गणमानगढ/ NHAI, PIU Hanumangarh प्रवन्धक (तव्द्रीManager (Tech.) ओझा urs आशत भारारामा. प.का.ई. लनुमानगढ़/ उप वन सेरक्षक श्रीगंगानगर (राज.) NHAI, PIU, Hanumangarh कोड नं. 18925



(सडक परिवहन और राजमार्ग मंत्रात्नय) परियोजना कार्यान्वयन इकाई, हनुमानगढ् 191, कोर्ट रोड, नजदीक सिटी पुलिस स्टेशन, हनुमानगढ् जंक्शन- 335512 दूरभाष / Phone : 01552-260069 ई-मेल/ E-mail : piuhanumangarh@nhai.org piuhanuman@gmail.com



National Highways Authority of India (Ministry of Road Transport & Highways) Project Implementation Unit, Hanumangarh 191, Court Road, Near City Police Sation, Hanumangarh Junction,- 335512



- Sub: Construction of 4/6 lane road from Choutala in Sirsa district in the state of Haryana to Rasiser in Bikaner district in the state of Rajasthan from CH (-0.300) km to 252.500 km. This is a part of Amritsar to Kandla Express Way under Bharatmala Pariyojana. Diversion of 63.6807 ha forest land in favour of National Highways Authority of India PIU Hanumangarh.
- Ref: Stage-I Compliance Report Rajasthan project (FP/RJ/ROAD/37034/2019), RO Ministry file No. 8B/Raj/06/25/2020/FC/854 dated 02.09.2020.

#### UNDERTAKING

13User Agency shall obtain Environmental Clearance<br/>as per the provisions of the Environmental<br/>(Protection) Act, 1986, if applicable.In Compliance, EC for the<br/>project is received and is<br/>attached as Annexure-3

Place- Hanumangarh Date- 21.12.2020

परियोजन निर्देशक /Project Director भारत्यात्र प्रज्ञा है, तनुपानम्ब्र NHAL FILL Hannmangarh

> परियोजन निर्णक Project Director भारायाप्र देखें र प्रत्नाह General Manager (Tech) & Project Director National Highway Authority of India

प्रवन्धक (तक)/Manager (Tech.) भाराराज्ञा. प.का.इं. गनुमानगढ़/ NHAI, PIU Hanumangarh

आएतोब ओझा Irs उप वन संरक्षक शीगंगानगर (राज.) कोड नं. 18925

प्रजन्धक (ति भाराराजा. य.का.ई. म्नुमानगढ्/ Fager (Tech.) NHAI, PIU. Hanumangarh



( सड़क परिवहन और राजमार्ग मंत्रालय ) परियोजना कार्यान्वयन इकाई, हनुमानगढ़ 191, कोर्ट रोड, नजदीक सिटी पुलिस स्टेशन, हनुमानगढ़ जंक्शन- 335512 दूरभाष / Phone : 01552-260069 ई-मेल/ E-mail : piuhanumangarh@nhai.org piuhanuman@gmail.com





National Highways Authority of India (Ministry of Road Transport & Highways) Project Implementation Unit, Hanumangarh 191, Court Road, Near City Police Sation, Hanumangarh Junction,- 335512

- Sub: Construction of 4/6 lane road from Choutala in Sirsa district in the state of Haryana to Rasiser in Bikaner district in the state of Rajasthan from CH (-0.300) km to 252.500 km. This is a part of Amritsar to Kandla Express Way under Bharatmala Pariyojana. Diversion of 63.6807 ha forest land in favour of National Highways Authority of India PIU Hanumangarh.
- Ref: Stage-I Compliance Report Rajasthan project (FP/RJ/ROAD/37034/2019), RO Ministry file No. 8B/Raj/06/25/2020/FC/854 dated 02.09.2020.

#### UNDERTAKING

14The layout plan of the proposal shall not be changedIn Compliancewithout prior approval of Central Government.In Compliance

परियोजना निर्णायक Project Director

NHAL FILL Hanumangarh

Place- Hanumangarh Date- 21.12.2020

F/Project Director ग्रानगतु /

General Manager (Tech) & Project Director National Highway Authority of India

प्रवन्धक (तक.) er (Tech.) भाराराजा. प.का.ई. ानुमालगढ़/ NHAI, PIU Hanumangarh

प्रबन्धव्यस्त्रिक )/Manager (Tech.) भाराराया. प.का.ई. ह'नुमानगढ़/ NHAI, PIU. Hanumangarh

अगद्मा एड उप चन संरक्षक ओगंगातगर (राज.) फोड न. 18925



( सड्क परिवहन और राजमार्ग मंत्रालय ) परियोजना कार्यान्वयन इकाई, हनुमानगढ् 191, कोर्ट रोड, नजदीक सिटी पुलिस स्टेशन, हनुमानगढ् जंक्शन- 335512 दूरभाष ∕ Phone : 01552-260069 ई-मेल∕ E-mail : piuhanumangarh@nhai.org piuhanuman@gmail.com



National Highways Authority of India (Ministry of Road Transport & Highways) Project Implementation Unit, Hanumangarh 191, Court Road, Near City Police Sation, Hanumangarh Junction,- 335512



- Sub: Construction of 4/6 lane road from Choutala in Sirsa district in the state of Haryana to Rasiser in Bikaner district in the state of Rajasthan from CH (-0.300) km to 252.500 km. This is a part of Amritsar to Kandla Express Way under Bharatmala Pariyojana. Diversion of 63.6807 ha forest land in favour of National Highways Authority of India PIU Hanumangarh.
- Ref: Stage-I Compliance Report Rajasthan project (FP/RJ/ROAD/37034/2019), RO Ministry file No. 8B/Raj/06/25/2020/FC/854 dated 02.09.2020.

#### UNDERTAKING

15 No labour camp shall be established on the forest land. In Compliance Place- Hanumangarh Date-21.12.2020 परियोजन निर्णात /Project Director कागागणा य भा के हमराजान्तुं। RHAT pit] Honomatigarh olect Director General Manager (Tech) & Project Director प्रबन्धक (तक.)/Manager (Tech.) National Highway Authority of India भाराराप्रा. प.का.ई. लनुमानगढ/ NHAI, PIU Hanumangarh 1.1 Caras प्रबन्धक (तक.)/Manager (Tech.) श्रीगानगर (राज.) भाराराज्रा, प.का.ई. इन्मानगढ़/ कोड नं. 18925 NHAI, PIU. Hanumangarh



( सड़क परिवहन और राजमार्ग मंत्रालय ) परियोजना कार्यांन्वयन इकाई, हनुमानगढ़ 191, कोर्ट रोड, नजदीक सिटी पुलिस स्टेशन, हनुमानगढ़ जंक्शन- 335512 दूरभाष / Phone : 01552-260069 ई-मेल/ E-mail : piuhanumangarh@nhai.org piuhanuman@gmail.com



National Highways Authority of India (Ministry of Road Transport & Highways) Project Implementation Unit, Hanumangarh 191, Court Road, Near City Police Sation, Hanumangarh Junction,- 335512



- Sub: Construction of 4/6 lane road from Choutala in Sirsa district in the state of Haryana to Rasiser in Bikaner district in the state of Rajasthan from CH (-0.300) km to 252.500 km. This is a part of Amritsar to Kandla Express Way under Bharatmala Pariyojana. Diversion of 63.6807 ha forest land in favour of National Highways Authority of India PIU Hanumangarh.
- Ref: Stage-I Compliance Report Rajasthan project (FP/RJ/ROAD/37034/2019), RO Ministry file No. 8B/Raj/06/25/2020/FC/854 dated 02.09.2020.

#### UNDERTAKING

16 Sufficient firewood, preferably the alternate fuel, shall be provided by the User Agency to the labourer after purchasing the same from the State Forest Department or the Forest Development Corporation or any other legal source or alternate fuel.

Project Director ulanter " भारताज्ञ व तो इंडावलन् / WHAI, PHU Hanumangarh

सरका

अंग्रामानगर (राज.)

काड नं. 18925

Place- Hanumangarh Date- 21.12.2020

Project Director परियो तना नि भागगण प का

General Manager (Tech) & Project Director National Highway Authority of India

NHAI, PIU Hanumangarh प्रवन्धक (तक.)/Menager (Tech.) भाराराप्ता. प.का.ई. लनुमानगढ़/ NHAI, PIU, Hanumangarh

प्रबन्धक (तक.)/Manager (Tech.)

भाराराप्रा. प.का.ई. तनुमानगढ/



( सड्क परिवहन और राजमार्ग मंत्रालय ) परियोजना कार्यान्वयन डकाई, हनुमानगढ् 191, कोर्ट रोड, नजदीक सिटी पुलिस स्टेशन, हनुमानगढ जंक्शन- 335512

**National Highways Authority of India** 

द्राभाष / Phone : 01552-260069 ई-मेल/ E-mail : piuhanumangarh@nhai.org piuhanuman@gmail.com





(Ministry of Road Transport & Highways) Project Implementation Unit, Hanumangarh 191, Court Road, Near City Police Sation, Hanumangarh Junction,- 335512

- Sub: Construction of 4/6 lane road from Choutala in Sirsa district in the state of Harvana to Rasiser in Bikaner district in the state of Rajasthan from CH (-0.300) km to 252.500 km. This is a part of Amritsar to Kandla Express Way under Bharatmala Pariyojana. Diversion of 63.6807 ha forest land in favour of National Highways Authority of India PIU Hanumangarh.
- Ref: Stage-I Compliance Report Rajasthan project (FP/RJ/ROAD/37034/2019), RO Ministry file No. 8B/Raj/06/25/2020/FC/854 dated 02.09.2020.

#### UNDERTAKING

17 The boundary of the diverted forest land shall be suitably In Compliance demarcated on ground at the project cost, as per the directions of the concerned Divisional Forest Officer.

> Place- Hanumangarh Date-21.12.2020

ufritan faires/Project Director भागागा, प्रकार सम्मानात् NHAL PIU Hanumangarh

F Project Director

General Manager (Tech) & Project Director National Highway Authority of India

NHAI, PIU. Hanumangarh प्रबन्धक (तक.)/Manager (Tech.) भाराराप्रा. य.का.ई. हनुमानगढ़/

प्रबन्धक (तनेः) Manager (Tech.)

भाराराप्रा. प.का.ई. एन्मानगढ/

NHAI, PIU, Hanumangarh

आशतोप ओझा 🕫 उप वन सेरक्षक श्रीगंगानगर (राज.) कोड नं. 18925



( सड़क परिवहन और राजमार्ग मंत्रालय ) परियोजना कार्यान्वयन इकाई, हनुमानगढ़ 191, कोर्ट रोड, नजदीक सिटी पुलिस स्टेशन, हनुमानगढ़ जंक्शन- 335512 दूरभाष / Phone : 01552-260069 ई-मेल/ E-mail : piuhanumangarh@nhai.org piuhanuman@gmail.com



National Highways Authority of India (Ministry of Road Transport & Highways) Project Implementation Unit, Hanumangarh 191, Court Road, Near City Police Sation, Hanumangarh Junction,- 335512



- Sub: Construction of 4/6 lane road from Choutala in Sirsa district in the state of Haryana to Rasiser in Bikaner district in the state of Rajasthan from CH (-0.300) km to 252.500 km. This is a part of Amritsar to Kandla Express Way under Bharatmala Pariyojana. Diversion of 63.6807 ha forest land in favour of National Highways Authority of India PIU Hanumangarh.
- Ref: Stage-I Compliance Report Rajasthan project (FP/RJ/ROAD/37034/2019), RO Ministry file No. 8B/Raj/06/25/2020/FC/854 dated 02.09.2020.

#### UNDERTAKING

18No additional or new path will be constructed inside the<br/>forest area for transportation of construction materials<br/>for execution of the project work.In Compliance

Place- Hanumangarh Date- 21.12.2020

परियोजना निर्णाक/Project Director भारतगणः यत्तः ई इनुपानगढ्/ NHAI, Pril-Hanumangarh

Project Director

General Manager (Tech) & Project Director National Highway Authority of India

प्रवन्धक (तक.)/Manager (Tech.)

प्रबन्धक (तक

भाराराप्रा. प.का.ई. नतुमानगढ़/ NHAI, PIU Hanumangarh

Manager (Tech.)

भारतराजा. प.का.ई. र'नुमानसढ/ NHAI, PIU Hanumangarh

इत तड उप चन संरक्षक ओगंगानगर (राज.) चाड च. 18925



( सड़क परिवहन और राजमार्ग मंत्रालय ) परियोजना कार्यान्वयन इकाई, हनुमानगढ़ 191, कोर्ट रोड, नजदीक सिटी पुलिस स्टेशन, हनुमानगढ़ जंक्शन- 335512 दूरभाष / Phone : 01552-260069 ई-मेल/ E-mail : piuhanumangarh@nhai.org piuhanuman@gmail.com



National Highways Authority of India (Ministry of Road Transport & Highways) Project Implementation Unit, Hanumangarh 191, Court Road, Near City Police Sation, Hanumangarh Junction,- 335512



- Sub: Construction of 4/6 lane road from Choutala in Sirsa district in the state of Haryana to Rasiser in Bikaner district in the state of Rajasthan from CH (-0.300) km to 252.500 km. This is a part of Amritsar to Kandla Express Way under Bharatmala Pariyojana. Diversion of 63.6807 ha forest land in favour of National Highways Authority of India PIU Hanumangarh.
- Ref: Stage-I Compliance Report Rajasthan project (FP/RJ/ROAD/37034/2019), RO Ministry file No. 8B/Raj/06/25/2020/FC/854 dated 02.09.2020.

#### UNDERTAKING

**19** The period of diversion under this approval shall be coterminus with the period of lease to be granted in favour of the user agency or the project life, whichever is less.

Place- Hanumangarh Date- 21.12.2020

परियोजन निरेशक/Project Director भारागण प्राज्ञ हे इनुपालगढ़/ NHA1 PIU Hanumangarh

प्रबन्धक (तर्द )Manager (Tech.) भारारात्रा. प.का.ई. गनगानगढ/ NHAI, PIU Hanumangarh

General Manager (Tech) & Project Director National Highway Authority of India

যুৱন্যক (বিহা

प्रयम्बक (तकाः)/Managar (Tech.) भाराराजा. यु.का.ई. लनुमानगढ़/ NHAI, PIU, Hanumangarh

K-1-K 2-1-5F शीर्वमान (उ. कि.)



( सड़क परिवहन और राजमार्ग मंत्रालय ) परियोजना कार्यान्वयन इकाई, हनुमानगढ़ 191, कोर्ट रोड, नजदीक सिटी पुलिस स्टेशन, हनुमानगढ़ जंक्शन- 335512 दूरभाष / Phone : 01552-260069 ई-मेल/ E-mail : piuhanumangarh@nhai.org piuhanuman@gmail.com





National Highways Authority of India (Ministry of Road Transport & Highways) Project Implementation Unit, Hanumangarh 191, Court Road, Near City Police Sation, Hanumangarh Junction,- 335512

- Sub: Construction of 4/6 lane road from Choutala in Sirsa district in the state of Haryana to Rasiser in Bikaner district in the state of Rajasthan from CH (-0.300) km to 252.500 km. This is a part of Amritsar to Kandla Express Way under Bharatmala Pariyojana. Diversion of 63.6807 ha forest land in favour of National Highways Authority of India PIU Hanumangarh.
- Ref: Stage-I Compliance Report Rajasthan project (FP/RJ/ROAD/37034/2019), RO Ministry file No. 8B/Raj/06/25/2020/FC/854 dated 02.09.2020.

#### UNDERTAKING

The forest land shall not be used for any purpose other In Compliance 20 than that specified in the project proposal. Place- Hanumangarh Date- 21.12.2020 olect Director भारतमध्य च ३१ । इत्यामान् / NHAL FIL Hansimangarn a /Project Director General Manager (Tech) & Project Director प्रबन्धक (तक.)/Manager (Tech.) National Highway Authority of India भाराराप्रा. प.का.ई. तन्मानगढ़/ NHAI, PIU Hanumangarh प्रयम्भक (तक.) ager (Tech.) भाराराता. ए.का.ई. हनुमानगढ़/ NHAI, PIU. Hanumangarh



( सड़क परिवहन और राजमार्ग मंत्रालय ) परियोजना कार्याचयन इकाई, हनुमानगढ़ 191, कोर्ट रोड, नजदीक सिटी पुलिस स्टेशन, हनुमानगढ़ जंक्शन- 335512 दूरभाष / Phone : 01552-260069 ई-मेल/ E-mail : piuhanumangarh@nhai.org piuhanuman@gmail.com





National Highways Authority of India (Ministry of Road Transport & Highways) Project Implementation Unit, Hanumangarh 191, Court Road, Near City Police Sation, Hanumangarh Junction,- 335512

- Sub: Construction of 4/6 lane road from Choutala in Sirsa district in the state of Haryana to Rasiser in Bikaner district in the state of Rajasthan from CH (-0.300) km to 252.500 km. This is a part of Amritsar to Kandla Express Way under Bharatmala Pariyojana. Diversion of 63.6807 ha forest land in favour of National Highways Authority of India PIU Hanumangarh.
- Ref: Stage-I Compliance Report Rajasthan project (FP/RJ/ROAD/37034/2019), RO Ministry file No. 8B/Raj/06/25/2020/FC/854 dated 02.09.2020.

#### UNDERTAKING

21 The forest land proposed to be diverted shall under no circumstances be transferred to any other agencies, department or person without prior approval of Govt. of India.

Place- Hanumangarh Date- 21.12.2020

परियोजना निरोशक/Project Director भारणदा, प्रजने इन्ग्रानगढ (JHAT, PIC-Hantimangarh

Project Director परियोचन

प्रबन्धक (तम् )4गanager (Tech.) भाराराप्रा. प.का.ई. लनुमानगढ़/ NHAI, PIU Hanumangarh

प्रबन्धक (न<u>व्रः)/Ma</u>nager (Tech.) भाराराप्रा. प.का.ई. स्नुमानगढ़/ NHAI, PIU, Hanumangarh General Manager (Tech) & Project Director National Highway Authority of India



भारतीय राष्ट्रीय राजमार्ग प्राधिकरण (सडक परिवहन और राजमार्ग मंत्रालय)

परियोजना कार्यान्वयन इकाई, हनुमानगढ 191, कोर्ट रोड, नजदीक सिटी पुलिस स्टेशन, हनुमानगढ़ जंक्शन- 335512 दूरभाष / Phone : 01552-260069 ई-मेल/ E-mail : piuhanumangarh@nhai.org piuhanuman@gmail.com





National Highways Authority of India (Ministry of Road Transport & Highways) Project Implementation Unit, Hanumangarh 191, Court Road, Near City Police Sation, Hanumangarh Junction,- 335512

- Sub: Construction of 4/6 lane road from Choutala in Sirsa district in the state of Haryana to Rasiser in Bikaner district in the state of Rajasthan from CH (-0.300) km to 252.500 km. This is a part of Amritsar to Kandla Express Way under Bharatmala Pariyojana. Diversion of 63.6807 ha forest land in favour of National Highways Authority of India PIU Hanumangarh.
- Ref: Stage-I Compliance Report Rajasthan project (FP/RJ/ROAD/37034/2019), RO Ministry file No. 8B/Raj/06/25/2020/FC/854 dated 02.09.2020.

#### UNDERTAKING

22DFO should submit a certificate, certifying that no work has<br/>been executed in violation of Forest (Conservation) Act,<br/>1980 in the said proposal.In Compliance

Place- Hanumangarh Date- 21.12.2020

ufraोजन निर्देशक/Project Director भारतगढ़ा, य.जा.ई. इन्यानगढ़/ NHAL Pill Hanomangarh

> परियोजन किस्मिक / Project Director भारतन्त्रः यजन

General Manager (Tech) & Project Director National Highway Authority of India

प्रबन्धक (तक )/Manager (Tech.) भाराराप्रा. प.का.ई. ?'नुमानगढ/ NHAI, PIU, Hanumangarh

प्रवन्धक (तर्क)/Manager (Tech.) भाराराप्रा, प.का.ई. ल्युमानगढ़/ NHAI, PIU, Hanumangarh आशुतोप ओझा ॥ उप वन संरक्षक श्रीगंगानगर (राज.) कोड नं. 13925



National Highways Authority of India

( सड़क परिवहन और राजमार्ग मंत्रालय ) परियोजना कार्यान्वयन इकाई, हनुमानगढ 191, कोर्ट रोड, नजदीक सिटी पुलिस स्टेशन, हनुमानगढ जंक्शन- 335512 दूरभाष / Phone : 01552-260069 ई-मेल/ E-mail : piuhanumangarh@nhai.org piuhanuman@gmail.com





(Ministry of Road Transport & Highways) Project Implementation Unit, Hanumangarh 191, Court Road, Near City Police Sation, Hanumangarh Junction,- 335512

- Sub: Construction of 4/6 lane road from Choutala in Sirsa district in the state of Haryana to Rasiser in Bikaner district in the state of Rajasthan from CH (-0.300) km to 252.500 km. This is a part of Amritsar to Kandla Express Way under Bharatmala Pariyojana. Diversion of 63.6807 ha forest land in favour of National Highways Authority of India PIU Hanumangarh.
- Ref: Stage-I Compliance Report Rajasthan project (FP/RJ/ROAD/37034/2019), RO Ministry file No. 8B/Raj/06/25/2020/FC/854 dated 02.09.2020.

#### UNDERTAKING

23 Violation of any of these conditions will amount to In Compliance violation of Forest (Conservation) Act, 1980 and action would be taken as per the MoEF&CC Guideline F.No. 11-42/2017-FC dated: 29.01.2018.

Place- Hanumangarh Date- 21.12.2020

परियोजना चितेशक/Project Director भारतराया, य.कः ई. इनुमानयत् / NHAT, PIU-Hanamangarh

> परियोजन Project Director भागनाम प्रकार

General Mänäger (Tech) & Project Director National Highway Authority of India

प्रबन्धक (तक.)/Managar (Tech.) भाराराप्रा, प.का.ई. हनुमानगढ़/ NHAI, PIU. Hanumangarh

प्रबन्धक (तक.)/Manager (Tech.)

भाराराया. प.का.ई. "नुमानगढ़/ NHAI, PIU Hanumangarh

> आशुतीप् सीझा ॥ उप वन सरक्षक श्रीर्गगान्मर (सज.) क्षोड नं 189.28



( सड़क परिवहन और राजमार्ग मंत्रालय ) परियोजना कार्यान्वयन इकाई, हनुमानगढ 191, कोर्ट रोड, नजदीक सिटी पुलिस स्टेशन, हनुमानगढ जंक्शन- 335512 दूरभाष / Phone : 01552-260069 ई-मेल/ E-mail : piuhanumangarh@nhai.org piuhanuman@gmail.com



National Highways Authority of India (Ministry of Road Transport & Highways) Project Implementation Unit, Hanumangarh 191, Court Road, Near City Police Sation, Hanumangarh Junction,- 335512



- Sub: Construction of 4/6 lane road from Choutala in Sirsa district in the state of Haryana to Rasiser in Bikaner district in the state of Rajasthan from CH (-0.300) km to 252.500 km. This is a part of Amritsar to Kandla Express Way under Bharatmala Pariyojana. Diversion of 63.6807 ha forest land in favour of National Highways Authority of India PIU Hanumangarh.
- Ref: Stage-I Compliance Report Rajasthan project (FP/RJ/ROAD/37034/2019), RO Ministry file No. 8B/Raj/06/25/2020/FC/854 dated 02.09.2020.

#### UNDERTAKING

dated: 07.05.1992.	mountainous tracts/districts of the Aravalli hills as per notification. (Enclosed Notification Annexure-8)
--------------------	--

Place- Hanumangarh Date- 21.12.2020

परियोजन निरोधक/Project Director भागमध्र याहा ई दनुपालगह NHAL PIU Hanumangarh

पनियोलना मिल्लाम् Froject Director भारतराष्ट्रा य कर्णनाम् न

General Manager (Tech) & Project Director National Highway Authority of India

NHAI, PIU, Hanumangarh प्रबन्धक (तक.)/M ager (Tech.) भारारामा. प.का.इ. दनमानगढ/

प्रवन्धक (तक.)/Manager (Tech.)

भाराराप्रा. प.का.ई. न्यूमानगढ़/

NHAI, PIU. Hanumangarh

आशतोष ओझा ॥5 उप वन संरक्षक श्रीपंगानगर (राज.) कोड नं. 18925



( सड्क परिवहन और राजमार्ग मंत्रालय ) परियोजना कार्यान्वयन इकाई, हनुमानगढ् 191, कोर्ट रोड, नजदीक सिटी पुलिस स्टेशन, हनुमानगढ् जंक्शन- 335512 दूरभाष / Phone : 01552-260069 ई-मेल/ E-mail : piuhanumangarh@nhai.org piuhanuman@gmail.com





National Highways Authority of India (Ministry of Road Transport & Highways) Project Implementation Unit, Hanumangarh 191, Court Road, Near City Police Sation, Hanumangarh Junction,- 335512

- Sub: Construction of 4/6 lane road from Choutala in Sirsa district in the state of Haryana to Rasiser in Bikaner district in the state of Rajasthan from CH (-0.300) km to 252.500 km. This is a part of Amritsar to Kandla Express Way under Bharatmala Pariyojana. Diversion of 63.6807 ha forest land in favour of National Highways Authority of India PIU Hanumangarh.
- Ref: Stage-I Compliance Report Rajasthan project (FP/RJ/ROAD/37034/2019), RO Ministry file No. 8B/Raj/06/25/2020/FC/854 dated 02.09.2020.

#### UNDERTAKING

25	The Project Proponent (NHAI) must allow free	In Compliance as per NHAI
	movement of vehicles of the Forest Department on official duty.	rules and guidelines for Toll collection.

ulturan Project Director

Place- Hanumangarh Date-21.12.2020

भागगधा एक ई उन्मानगढ़/ NHAL PUL Hanumangarh

umangam

प्रबन्धक (तक.)Avlanager (Tech.) भाराराप्रा. प.का.ई. न्नुमानगढ़/ NHAI, PIU. Hanumangarh पायोजना नि:जन मिलुब्रिटt Director General Manager (Tech) & Project Director National Highway Authority of India

प्रबन्धक (तक.)/Manager (Tech.) भाराराजा. प.का.ई. हनुमानगढ़/

NHAI, PIU Hanumangarh

आशुतोष ओझा Irs उप वन संरक्षक श्रीगंगनगर (राज.) कोड नं. 18925



( सड़क परिवहन और राजमार्ग मंत्रालय ) परियोजना कार्यान्वयन इकाई, हनुमानगढ़ 191, कोर्ट रोड, नजदीक सिटी पुलिस स्टेशन, हनुमानगढ़ जंक्शन- 335512 दूरभाष / Phone : 01552-260069 ई-मेल/ E-mail : piuhanumangarh@nhai.org piuhanuman@gmail.com





National Highways Authority of India (Ministry of Road Transport & Highways) Project Implementation Unit, Hanumangarh 191, Court Road, Near City Police Sation, Hanumangarh Junction,- 335512

- Sub: Construction of 4/6 lane road from Choutala in Sirsa district in the state of Haryana to Rasiser in Bikaner district in the state of Rajasthan from CH (-0.300) km to 252.500 km. This is a part of Amritsar to Kandla Express Way under Bharatmala Pariyojana. Diversion of 63.6807 ha forest land in favour of National Highways Authority of India PIU Hanumangarh.
- Ref: Stage-I Compliance Report Rajasthan project (FP/RJ/ROAD/37034/2019), RO Ministry file No. 8B/Raj/06/25/2020/FC/854 dated 02.09.2020.

#### UNDERTAKING

26 Any other condition that the Ministry of Environment, In Compliance Forests & Climate Change may stipulate from time to time in the interest of conservation, protection and development of forests & wildlife.

परियो जना निर्नेणका Project Director भारतराषा पत्काई हनुमानगढ्/ NHAL PILLHanumangarh

Place- Hanumangarh Date- 21.12.2020

प्रबन्धक (तक) Manager (Tech.)

भाराराप्रा, प.का.ई. ल्नुमानगढ़/ NHAI, PIU. Hanumangarh General Manager (Tech) & Project Director National Highway Authority of India

प्रजन्मक (तदी/Manager (Tech.) भाराराज्ञा. प.का.ई. लनुमानगढ़/ NHAI, PIU. Hanumangarh

उप वॅन संरक्षक श्रीगंदापर (राज.) कोइ न. 18925



भारतीय राष्ट्रीय राजमार्ग प्राधिकरण (सडक परिवहन और राजमार्ग मंत्रालय )

परियोजना कार्यान्वयन इकाई, हनुमानगढ 191, कोर्ट रोड, नजदीक सिटी पुलिस स्टेशन, हनमानगढ जंक्शन- 335512

दूरभाष / Phone : 01552-260069 ई-मेल/ E-mail : piuhanumangarh@nhai.org piuhanuman@gmail.com





**National Highways Authority of India** (Ministry of Road Transport & Highways) Project Implementation Unit, Hanumangarh 191, Court Road, Near City Police Sation, Hanumangarh Junction, - 335512

- Sub: Construction of 4/6 lane road from Choutala in Sirsa district in the state of Haryana to Rasiser in Bikaner district in the state of Rajasthan from CH (-0.300) km to 252.500 km. This is a part of Amritsar to Kandla Express Way under Bharatmala Pariyojana. Diversion of 63.6807 ha forest land in favour of National Highways Authority of India PIU Hanumangarh.
- Ref: Stage-I Compliance Report Rajasthan project (FP/RJ/ROAD/37034/2019), RO Ministry file No. 8B/Raj/06/25/2020/FC/854 dated 02.09.2020.

#### UNDERTAKING

Funds deposited in Ad-hoc All the funds received from the user agency 27 under the project shall be transferred/deposited CAMPA account as per the demand letters raised by through e-portal CAMPA fund only to the 3 DCF's and details (https://parivesh.nic.in). provided in Annexure-4

ulai ser Brings reject Director भागतता दत्व नगत्/ NHAL FULL sumanuarh

Place- Hanumangarh Date- 21.12.2020

प्रबन्धक (तक.)7Manager (Tech.) भाराराप्रा. प.का.ई. लनुमानगढ/

NHAI, PIU Hanumangarh

piect Director General Manager (Tech) & Project Director National Highway Authority of India

प्रवन्धक (तक) Manager (Tech.)

भाराराप्रा, प.का.ई. रनुमानगढ़/ NHAI, PILJ. Hanumangarh

ओझा ॥ उप वन सरक्षक श्रीगंध रगर (राज.) कोड नं. 18925



( सड़क परिवहन और राजमार्ग मंत्रालय ) परियोजना कार्यान्वयन इकाई, हनुमानगढ़ 191, कोर्ट रोड, नजदीक सिटी पुलिस स्टेशन, हनुमानगढ़ जंक्शन- 335512 दूरभाष / Phone : 01552-260069 ई-मेल/ E-mail : piuhanumangarh@nhai.org piuhanuman@gmail.com



National Highways Authority of India (Ministry of Road Transport & Highways) Project Implementation Unit, Hanumangarh 191, Court Road, Near City Police Sation, Hanumangarh Junction,- 335512



- Sub: Construction of 4/6 lane road from Choutala in Sirsa district in the state of Haryana to Rasiser in Bikaner district in the state of Rajasthan from CH (-0.300) km to 252.500 km. This is a part of Amritsar to Kandla Express Way under Bharatmala Pariyojana. Diversion of 63.6807 ha forest land in favour of National Highways Authority of India PIU Hanumangarh.
- Ref: Stage-I Compliance Report Rajasthan project (FP/RJ/ROAD/37034/2019), RO Ministry file No. 8B/Raj/06/25/2020/FC/854 dated 02.09.2020.

#### UNDERTAKING

28	The compliance report	t shall	be	uploaded	on	In Compliance The said
	e-portal (https://parives					report is uploaded on
						PARIVESH.

ect Director NEAL RELE Pandath

Place- Hanumangarh Date- 21.12.2020

प्रबन्धक (तर्क Manager (Tech.) भाराराप्रा. प.का.ई. हन्मानगढ/ NHAI, PIU. Hanumangarh

परियो तन निरंशक Project Director General Manager (Tech) & Project Director National Highway Authority of India

प्रलन्धक (तक.)/Manager (Tech.) भाराराष्ट्रा, प.का.ई. इनुमानगढु/ NHAI, PIU. Hanumangarh

ओझा ॥rs उप वन संरक्षक श्रीगंधानगर (राज.) कोड नं. 18925

	भारतीय •			
Rab A	-1.00		Rs. 10 ONE INDRED RUP	
	अल्लार स्टब्स्ट आर	मत्यमेव जयते त्ता INDIA	100100100100	
		ON JUDIO		
राजस्थान RAJAST	HAN	Nodesta X	-Jan 70	894349

This is to Certify that I, Sh. Mohammad Safi, GM Technical and Project Director-PIU Hanumangarh, Rajasthan, NHAI, resident of Uttar Pradesh is the official delegated by National Highway Authority of India, Government of India, to implement the said project in the state of Rajasthan.

And that NHAI agrees to abide by the terms and conditions of the Stage-I compliance document issued by the MoEFCC vide its letter file No. 8B/Raj/06/25/2020/FC/854 dated 02.09.2020.

Stage-I Compliance Report - Rajasthan project (FP/RJ/ROAD/37034/2019)

जस्थान

E COL

S1.	Stage-I points	NHAI/User Agency Compliance
1	Legal Status of the forest land shall remain unchanged.	In Compliance
2 	Compensatory afforestation shall be taken up by the Forest Department over 127.5152 ha degraded forest land	In Compliance as per the approved CA scheme of
QUAL	(Compartment/Khasra No. 1 Village Chak 329.700 RD & 244 RD, Tehsil Lunkaransar, District-Bikaner),	GoR.
10351	(Compartment/Khasra No. 1, Village Sonari Meghsinghpura, Tehsil Nohar, District Hanumangarh), (Compartment/Khasra	1.
OCCASE?	अाइनिविद्योदा। ॥5	परियोजना निदेशक/Project Director
-	प्रबन्धक (तक.) Manager (Tech.) उप यान प्रसं क भारारामा, प.का.ई. ल्यमानगढ/ आंशंगानघर (राज.)	भाराराष्ट्रा, य.का.ई. हन्मानगढ्/

Pg127

NHAI, PIU Hanumangarh

कोड नं. 18925

NHAI, PIU-Hanumangarh

नाग- आभीन खाँ अनुहा पत्र सं.04/02 50-रजिस्टर क. 9.9.6.0. हिन 100 गुत्रांक झेता की नाम कर 21 विता/पति का 90 U Non 1 Gar allo 340 ने हरतावर गुरांक विकेस आजीज़ सं कलेवटर परिसर, इनुमान the 30

	प्रबन्धक (देन भगवितager (Tech.) अगशुतोषे ओझा 178 अग्रसाज प.यत.ई. "तुमानगढ़/ श्रीरांगानगर (राज.) NHAI, PIU Hanumangarh कोन्द्र नं. 18925	परियोजना निदेशक, Project Director भाराराष्ट्रा, प.कई. हन्मानगढ्/ NHAL PIU-Hanumangarh
	As far as possible maximum number of trees shall be translocated according to detailed scheme for translocation of suitable plants prepared in consultation with the State Forest Department and the cost for the same shall be borne by the User Agency.	In Compliance
5	User agency shall restrict the felling of trees to minimum number in the diverted forest land and the trees shall be felled under the strict supervision of the State Forest Department and the cost of felling of trees shall be deposited by the User Agency with the State Forest Department.	In Compliance
5	Additional amount of the NPV of the diverted forest land, if any, becoming due after finalization of the same by the Hon'ble Supreme Court of India on receipt of the report from the Expert Committee, shall be charged by the State Government from the User Agency. The User Agency shall furnish an undertaking to this effect.	Undertaking Furnished Annexure-2
4	The State Government shall charge the Net Present Value (NPV) for the 63.6807 ha. forest area to be diverted under this proposal from the user agency as per the orders of the Hon'ble Supreme Court of India dated: 30/10/2002, 01/08/2003, 28/03/2008, 24/04/2008 and 09/05/2008 in IA No. 566 in WP (C) No. 202/1995 and as per the guidelines issued by the Ministry vide letters No. 5-1/1998-FC (Pt.II) dated: 18.09.2003, as well as letter No. 5-2/2006-FC dated: 03/10/2006 and 5-3/2007-FC dated: 05/02/2009 in this regard.	approved CA scheme and demand notes raised by concerned DCF's. CA, NPV, Pillar fixing cost, etc already deposited by
3	The cost of compensatory afforestation at the prevailing wage rate as per compensatory afforestation scheme and the cost of survey, demarcation and erection of permanent pillars is required on the CA land shall be deposited in advance with the Forest Department by the project authority. The CA will be maintained for 10 years. The scheme may include appropriate provision for anticipated cost increase for works scheduled for subsequent years.	f approved CA scheme and f demand notes raised b n concerned DCF's. CA, NPV, Pillar fixing cost
	No. 3PPN, Village 3PPN, Tehsil Suratgarh, District Sriganganagar) at the cost of the user agency. As far a possible, a mixture of local indigenous species shall be planted and monoculture of any species may be avoided.	s

8	Road side plantation shall be done according to a scheme for Road side plantation as per IRC norms prepared in consultation with the State Forest Department and the cost for the same shall be borne by the user Agency.	
9	The complete compliance of the FRA, 2006 shall be ensured by way of prescribed certificate from the concerned District Collector.	
10	User agency shall raise strip plantation on both sides and central verge of the road as per the IRC norms.	In Compliance
11	Speed regulating signage will be erected along the road at regular intervals in the Protected Areas/Forest Areas.	In Compliance
12	The user agency shall provide suitable under/over pass in Protected Area/Forest Area as per recommendations of CWLW/NBWL/FAC/REC.	In Compliance as per norms if required
13	User Agency shall obtain Environmental Clearance as per the provisions of the Environmental (Protection) Act, 1986, if applicable.	In Compliance, EC received and attached Annexure-3
14	The layout plan of the proposal shall not be changed without prior approval of Central Government.	In Compliance
15	No labour camp shall be established on the forest land.	In Compliance
16	Sufficient firewood, preferably the alternate fuel, shall be provided by the User Agency to the labourer after purchasing the same from the State Forest Department or the Forest Development Corporation or any other legal source or alternate fuel.	In Compliance
17	The boundary of the diverted forest land shall be suitably demarcated on ground at the project cost, as per the directions of the concerned Divisional Forest Officer.	In Compliance
18	No additional or new path will be constructed inside the forest area for transportation of construction materials for execution of the project work.	In Compliance
19	The period of diversion under this approval shall be co- terminus with the period of lease to be granted in favour of the user agency or the project life, whichever is less.	In Compliance
	भाषाण उप वन संरक्षका भाषाण	ना निदेशक/Project Director 1. प.का ई. इनुमानगढ/ PIU-Hanumangarh

	The forest land shall not be used for any purpose other than	In Compliance
0	that specified in the project proposal.	L. Compliance
1	The forest land proposed to be diverted shall under no circumstances be transferred to any other agencies, department or person without prior approval of Govt. of	In Compliance
22	India. DFO should submit a certificate, certifying that no work has been executed in violation of Forest (Conservation) Act, 1980	In Compliance
23	in the said proposal. Violation of any of these conditions will amount to violation of Forest (Conservation) Act, 1980 and action would be taken as per the MoEF&CC Guideline F.No. 11-42/2017-FC dated: 29.01.2018.	line solid
24	Before the sanction of this project, user agency must take approval from State Government as per Aravali Notification dated: 07.05.1992.	In Compliance, the said project road does not pass through any mountainous tracts/districts of the Aravalli hills as per notification. (Enclosed Notification <b>Annexure-8</b> )
25	The Project Proponent (NHAI) must allow free movement or vehicles of the Forest Department on official duty.	the second se
26	Any other condition that the Ministry of Environment, Forest & Climate Change may stipulate from time to time in the interest of conservation, protection and development of forests & wildlife.	of
27	All the funds received from the user agency under the proje shall be transferred/deposited to CAMPA fund only throug a portal (https://parivesh.nic.in).	gh CAMPA accounted as pe details Annexure-4
28	lines report shall be uploaded on e-port	tal In Compliance

#### Other Annexures:

Annexure-5: Advertisements in 2 papers, one Hindi one English newspapers Annexure-6: All undertakings for the Stage-I compliance on NHAI Letter head and Rs.100/- Non-Judicial Stamp paper. B

मरोड नं. 18925

आरातेन ओझा 🕫 उप येन संरक्षक अवन्धक (तल. )Alanager (Tech.) श्रीगंगामगर (राज.) भारतराजा. प.का.ई. "भुमानगढ़/ NHAI, PIU. Hanumangarh

परियोजना निदेशक/Project Director भारागांग्रा. प.का.ई. हनुपानगढ्/ NHAL FIU-Hanumangarh

## DCF HANUMANGARH COMPLIANCE REPORT

कार्यालय उप वन संरक्षक, हनुमानगढु हमांक एफ()उवस/सर्व/2020-21/473 दिनांक : 27/01/2021

श्रोमान् सम्मागीय मुख्य वन संरक्षक होजनेर

- Diversion of 63.6807 Ha of forest land in favoun fo National Highway Authority of India PIU Hanumangarh for Construction. of Aapproach road for Construction of 4/6 Lane road from Choutala in Sirsa District in the State or Haryana to Rasisar in Bikaner in the State of Rajasthan from CH (0.300) km to 252.300 km this is part of Amritsar to Kandla express way under Bhartmala priyojana.
- लंदर्मः भारत सरकार पर्यावरण वन एवं जलवायु परिवर्तन मंत्रालय क्षेत्रीय कार्यालय (मध्य) लखनऊ का पत्रांक 854 दिनांक 02.09.2020
- नहोदय,

उपरोक्त विषयान्तर्गत संदर्भित पत्र के क्रम में निवेदन है कि आलौच्य प्रकरण में जारी रैंडांतिक स्वीकृति की बिन्दुवार पालना रिपोर्ट 4 प्रतियों में निम्नानुसार प्रेषित है :--

SI.	Stage-I points	NHAI/User Agency Compliance
1	Legal Status of the forest land shall remain unchanged.	In Compliance
<u>1</u>	Compensatory afforestation shall be taken up by the Forest Department over 127.5152 ha degraded forest land (Compartment/Khasra No. 1 Village Chak 329.700 RD & 244 RD, Tehsil Lunkaransar, District-Bikaner), (Compartment/Khasra No. 1, Village Sonari Meghsinghpura, Tehsil Nohar, District Hanumangarh), (Compartment/Khasra No. 3PPN, Village 3PPN, Tehsil Suratgarh, District-Sriganganagar) at the cost of the user agency. As far as possible, a mixture of local indigenous species shall be planted and monoculture of any species may be avoided.	
3	The cost of compensatory afforestation at the prevailing wage rate as per compensatory afforestation scheme and the cost of survey, demarcation and erection of permanent pillars if required on the CA land shall be deposited in advance with the Forest Department by the project authority. The CA will be maintained for 10 years. The scheme may include appropriate provision for anticipated cost increase for works scheduled for subsequent years.	approved CA scheme and demand notes raised by concerned DCF's.

Stage-I Compliance Report - Rajasthan project (FP/RJ/ROAD/37034/2019)

A		
4	The State Government shall charge the Net Present Value (NPV) for the 63.6807 ha forest area to be diverted under this proposal from the user agency as per the orders of the Hon'ble Supreme Court of India dated: 30/10/2002, 01/08/2003, 28/03/2008, 24/04/2008 and 09/05/2008 in 1A No. 566 in WP (C) No. 202/1995 and as per the guidelines issued by the Ministry vide letters No. 5-1/1998-FC (Pt.11) dated: 18.09/2003, as well as letter No 5-2/2006-FC dated. 03/10/2006 and 5-3/2007-FC dated. 05/02/2009 in this regard.	In Compliance as per the approved CA scheme and demand notes raised by concerned DCF's. CA, NPV, Pillar fixing cost, etc already deposited by NEFT/DD as per Annexure-1 in CAMPA account and respective DCF offices
5	Additional amount of the NPV of the diverted forest land, if any, becoming due after finalization of the same by the Hon'ble Supreme Court of India on receipt of the report from the Expert Committee, shall be charged by the State Government from the User Agency. The User Agency shall furnish an undertaking to this effect.	Undertaking Furnished Annexure-2
6	User agency shall restrict the felling of trees to minimum number in the diverted forest land and the trees shall be felled under the strict supervision of the State Forest Department and the cost of felling of trees shall be deposited by the User Agency with the State Forest Department.	In Compliance
- <del>7</del> -	As far as possible maximum number of trees shall be translocated according to detailed scheme for translocation of suitable plants prepared in consultation with the State Forest Department and the cost for the same shall be borne by the User Agency.	In Compliance
8	Road side plantation shall be done according to a scheme for Road side plantation as per IRC norms prepared in consultation with the State Forest Department and the cost for the same shall be borne by the user Agency.	In Compliance
9	The complete compliance of the FRA, 2006 shall be ensured by way of prescribed certificate from the concerned District Collector.	In Compliance. All the FRA Certificates of Bikaner, Hanumangarhand Sriganganagar districts are Attached herewith. (Annexure-7)
· 10	User agency shall raise strip plantation on both sides and central verge of the road as per the IRC norms.	In Compliance
11	Speed regulating signage will be crected along the road at regular intervals in the Protected Areas/Forest Areas.	In Compliance
12	The user agency shall provide suitable under/over pass in Protected Area/Forest Area as per recommendations of	In Compliance as per norms if required

1. Forest 2020-21/Serve (Amin) See/General Letter FCA.doe

A.

14.9 B		
	CWLW/NBWL/FAC/REC.	E C
13	User Agency shall obtain Environmental Clearance as	In Compliance, EC received and attached
	per the provisions of the Environmental (Protection) Act, 1986, if applicable.	10001100
14	The layout plan of d	Annexure-3
	The layout plan of the proposal shall not be changed without prior approach of G	In Compliance
15	without prior approval of Central Government.	L. Compliance
16	No labour camp shall be established on the forest land.	In Compliance
	Sufficient firewood, preferably the alternate fuel, shall be provided by the User Agency to the labourer after	In Compliance
	purchasing the same from the State Forest Department or	
	the Forest Development Corporation or any other legal	
	source or alternate fuel	
17	The boundary of the diverted forest land shall be suitably	In Compliance
	demarcated on ground at the project cost, as per the	in compliance
	directions of the concerned Divisional Forest Officer.	
18	No additional or new path will be constructed inside the	In Compliance
	forest area for transportation of construction materials for	in compriance
	execution of the project work.	
19	The period of diversion under this approval shall be co-	In Compliance
	terminus with the period of lease to be granted in favour	-
	of the user agency or the project life, whichever is less.	
20	The forest land shall not be used for any purpose other	In Compliance
	than that specified in the project proposal.	
21	The forest land proposed to be diverted shall under no	In Compliance
	circumstances be transferred to any other agencies, department or person without prior approval of Govt. of	
	India.	
22	DFO should submit a certificate, certifying that no work	Compliance England
	has been executed in violation of Forest (Conservation)	Compliance Enclosed
	Act, 1980 in the said proposal.	
23	Violation of any of these conditions will amount to	In Compliance
	violation of Forest (Conservation) Act, 1980 and action	compliance
	would be taken as per the MoEF&CC Guideline F.No.	
	11-42/2017-FC dated: 29.01.2018.	
24	Before the sanction of this project, user agency must take	In Compliance, the said
	approval from State Government as per Aravali	and build
	Notification dated: 07.05.1992.	pass through any
		mountainous
		tracts/districts of the
		Aravalli hills as per
		notification. (Enclosed
		Notification Annexure-
		8)
25	The Project Proponent (NHAI) must allow free	
	movement of vehicles of the Forest Department on	
	official duty.	0

	Any other condition that the Ministry of Environment, Forests & Climate Change may stipulate from time to time in the interest of conservation, protection and development of forests & wildlife.	
21	All the funds received from the user agency under the project shall be transferred/deposited to CAMPA fund only through e-portal (https://parivesh.nic.in).	CAMPA accounted as
28	The compliance report shall be uploaded on e-portal ( <u>https://parivesh.nic.in</u> ).	per details Annexure-4 In Compliance
	er Annexures:	

Annexure-5: Advertisements in 2 papers, one Hindi one English newspapers Annexure-6: All undertakings for the Stage-I compliance on NHAI Letter head

and Rs 100/- Non-Judicial Stamp paper.

2 (करण सिंह) उप वन संरक्षक हनुमानगढ़ 27/1/2

•	
	-
	-
5	-
2	-
1	
1	-
2	1.1
	<b>.</b>
6	-
	$\circ$
	-
	-
	~
	-
	-
	$\sim$
	-
	-
	$\sim$
	-
	$\sim$
	~
	5
	-
	2
	5
	>
	-
	_
	$\mathbf{C}$
	$\simeq$
	~
	-
	C
	-
	1.5
	-
	0
	5
	-
	~
	1.2
	S
	-
	-
	-
	>
	~
	z
	-
	-
	>
	S
	-
	~
	2
	0
	61
	D
20	-
11	~
0	T
11	-
2	
0	
e.	
1	

RTGS		ty)) (25000 vertices (25000 vertices ve	ment made through cha lan osits deposit MP/Others RTGS/DD/ 1 (Specity	Whether payment made through challan or otherwise. In case of online payment, Online details or challan     Total 17817:       Details or challan     Details of deposits     Online       Type of deposit     Whether by     UTR/ DD No.     Amount     Date of deposited       (NPV/CA/IWMP/Others     RTGS/DD/ NEFT     (Specity)     (Rs.)	(h) Any other charges/levels (Please specify)       Whether payment made through challan o       details or challan       Details of deposits       Type of deposit       Whether by       (NPV/CA/IWMP/Others       (specity)       (Specity)	t Value charges/levels (Please sp ment made through cha lan seposit feposit MP/Others RTGS/DD/ 1	(f) Additional charges for diversion of area filling under notified/protected area         (g) Net Present Value         (h) Any other charges/levels (Please specify)         (h) Any other charges/levels (Please specify)         Whether payment made through challan or otherwise. In case of online padetails or challan         Details of deposits         Type of deposit       Whether by         UTR/ DD No.       Amode the deposit         (NPV/CA/IWMP/Others       RTGS/DD/ NEFT         (specity))       (Specity)	(e) Wildlife Management Plan         (f) Additional charges for diversion of a         (g) Net Present Value         (h) Any other charges/levels (Please sp         (h) Any other charges/levels (Please sp	(d) Catchment Area Treatment         (e) Wildlife Management Plan         (f) Additional charges for diversion of a         (g) Net Present Value         (h) Any other charges/levels (Please sp         (h) Any other chargesp <t< td=""><td>(c) Penal Compensatory Afforestation         (d) Catchment Area Treatment         (e) Wildlife Management Plan         (f) Additional charges for diversion of a         (g) Net Present Value         (h) Any other charges/levels (Please sp         (b) Details of deposits         Type of deposit         (NPV/CA/IWMP/Others         (Specity))</td><td>(b) Additional Compensatory Afforestation         (c) Penal Compensatory Afforestation         (d) Catchment Area Treatment         (e) Wildlife Management Plan         (f) Additional charges for diversion of area         (g) Net Present Value         (g) Net Present Value         (h) Any other charges/levels (Please specified)         Whether payment made through challan         details of deposits         Type of deposits         Mether by (Specity)         (specity)</td><td>(a) Compensatory Afforestation         (b) Additional Compensatory Afforestation         (c) Penal Compensatory Afforestation         (d) Catchment Area Treatment         (e) Wildlife Management Plan         (f) Additional charges for diversion of a         (g) Net Present Value         (h) Any other charges/levels (Please sp         (h) Any other charges/levels (Specity)         Details of deposits         Type of deposit         (NPV/CA/IWMP/Others         (Specity)</td><td>Extent of CAMPA charges, head wise viz         (a) Compensatory Afforestation         (b) Additional Compensatory Afforestation         (c) Penal Compensatory Afforestation         (d) Catchment Area Treatment         (e) Wildlife Management Plan         (f) Additional charges for diversion of an         (g) Net Present Value         (h) Any other charges/levels (Please spe         (h) Any other charges/levels (Please spe         Whether payment made through chall         details or challan         Type of deposits         Type of deposits         (NPV/CA/IWMP/Others         (specity)</td><td>age clearance PA charges, head wise v tory Afforestation Compensatory Afforesta pensatory Afforestation t Area Treatment t Area Treatment charges for diversion of a charges/levels (Please sp charges/levels (Please sp) charges/levels (Please sp) c</td><td>If extension of leas, please clarify if proposal involves additional forest area and if so, Nil specify       Nil specify         Date of 1st Stage clearance       854         Extent of CAMPA charges, head wise viz       720         (a) Compensatory Afforestation       0         (b) Additional Compensatory Afforestation       0         (c) Penal Compensatory Afforestation       0         (d) Catchment Area Treatment       0         (e) Wildlife Management Plan       0         (f) Additional charges for diversion of area filling under notified/protected area       0         (g) Net Present Value       0         (g) Net Present Value       0         (h) Any other charges/levels (Please specify)       Total 178         Whether payment made through challan or otherwise. In case of online payment, Onlidetails of deposits       0         Type of deposits       Amount       0         (Rs.)       (Rs.)       (Rs.)       0</td><td>nal of extension         f leas, please clarify if pr         age clearance         iPA charges, head wise v         iPA charges, head wise v         tory Afforestation         compensatory Afforestation         charges for diversion of a         tharges for diversion of a         tharges/levels (Please sp         charges/levels (Please sp         lan         lan         lan         lan         lan         lan         lan</td><td>st area involved nal of extension f leas, please clarify if pr age clearance PA charges, head wise v tory Afforestation Compensatory Afforesta pensatory Afforestation t Area Treatment t Area Treatment t Area Treatment charges for diversion of a charges/levels (Please sp charges/levels (Please sp) charges/levels (Please sp)</td><td>ber st area involved nal of extension f leas, please clarify if pr age clearance IPA charges, head wise v tory Afforestation Compensatory Afforesta pensatory Afforestation Compensatory Afforestation t Area Treatment anagement Plan charges for diversion of a t Value charges/levels (Please sp charges/levels (Please sp))</td><td>Nature and category of proposal         Proposal number         Latent of forest area involved         Whether original of extension         If extension of leas, please clarify if proposal         Specify         Date of 1st Stage clearance         Extent of CAMPA charges, head wise v         (a) Compensatory Afforestation         (b) Additional Compensatory Afforestation         (c) Penal Compensatory Afforestation         (d) Catchment Area Treatment         (e) Wildlife Management Plan         (f) Additional charges for diversion of a         (g) Net Present Value         (h) Any other charges/levels (Please sp         (h) Any other charges/levels (Please sp         Whether payment made through chardetails or challan         Details of deposits         Type of deposits         (specity)       (Specity)</td><td>Nature and category of proposal Nature and category of proposal Proposal number Extent of forest area involved Whether original of extension If extension of leas, please clarify if propi specify Date of 1st Stage clearance Extent of CAMPA charges, head wise viz (a) Compensatory Afforestation (b) Additional Compensatory Afforestation (c) Penal Compensatory Afforestation (d) Catchment Area Treatment (e) Wildlife Management Plan (f) Additional charges for diversion of area (g) Net Present Value (h) Any other charges/levels (Please speci (b) Net Present Value (c) Net Pr</td><td>Name of ever Agency, nature of proposal Name of ever Agency, nature of proposal Nature and stegery of proposal Propessi number Extent of forest area involved Whether original of extension If extension of leas, please clarify if proposal involves addi specify Date of 1st Stage clearance Extent of CAMPA charges, head wise viz (a) Compensatory Afforestation (b) Additional Compensatory Afforestation (c) Penal Compensatory Afforestation (d) Catchment Area Treatment (e) Wildlife Management Plan (f) Additional charges for diversion of area filling under noti (g) Net Present Value (h) Any other charges/levels (Please specify) betails of deposits Type of deposits (specity) (specity) (specity)</td></t<>	(c) Penal Compensatory Afforestation         (d) Catchment Area Treatment         (e) Wildlife Management Plan         (f) Additional charges for diversion of a         (g) Net Present Value         (h) Any other charges/levels (Please sp         (b) Details of deposits         Type of deposit         (NPV/CA/IWMP/Others         (Specity))	(b) Additional Compensatory Afforestation         (c) Penal Compensatory Afforestation         (d) Catchment Area Treatment         (e) Wildlife Management Plan         (f) Additional charges for diversion of area         (g) Net Present Value         (g) Net Present Value         (h) Any other charges/levels (Please specified)         Whether payment made through challan         details of deposits         Type of deposits         Mether by (Specity)         (specity)	(a) Compensatory Afforestation         (b) Additional Compensatory Afforestation         (c) Penal Compensatory Afforestation         (d) Catchment Area Treatment         (e) Wildlife Management Plan         (f) Additional charges for diversion of a         (g) Net Present Value         (h) Any other charges/levels (Please sp         (h) Any other charges/levels (Specity)         Details of deposits         Type of deposit         (NPV/CA/IWMP/Others         (Specity)	Extent of CAMPA charges, head wise viz         (a) Compensatory Afforestation         (b) Additional Compensatory Afforestation         (c) Penal Compensatory Afforestation         (d) Catchment Area Treatment         (e) Wildlife Management Plan         (f) Additional charges for diversion of an         (g) Net Present Value         (h) Any other charges/levels (Please spe         (h) Any other charges/levels (Please spe         Whether payment made through chall         details or challan         Type of deposits         Type of deposits         (NPV/CA/IWMP/Others         (specity)	age clearance PA charges, head wise v tory Afforestation Compensatory Afforesta pensatory Afforestation t Area Treatment t Area Treatment charges for diversion of a charges/levels (Please sp charges/levels (Please sp) charges/levels (Please sp) c	If extension of leas, please clarify if proposal involves additional forest area and if so, Nil specify       Nil specify         Date of 1st Stage clearance       854         Extent of CAMPA charges, head wise viz       720         (a) Compensatory Afforestation       0         (b) Additional Compensatory Afforestation       0         (c) Penal Compensatory Afforestation       0         (d) Catchment Area Treatment       0         (e) Wildlife Management Plan       0         (f) Additional charges for diversion of area filling under notified/protected area       0         (g) Net Present Value       0         (g) Net Present Value       0         (h) Any other charges/levels (Please specify)       Total 178         Whether payment made through challan or otherwise. In case of online payment, Onlidetails of deposits       0         Type of deposits       Amount       0         (Rs.)       (Rs.)       (Rs.)       0	nal of extension         f leas, please clarify if pr         age clearance         iPA charges, head wise v         iPA charges, head wise v         tory Afforestation         compensatory Afforestation         charges for diversion of a         tharges for diversion of a         tharges/levels (Please sp         charges/levels (Please sp         lan         lan         lan         lan         lan         lan         lan	st area involved nal of extension f leas, please clarify if pr age clearance PA charges, head wise v tory Afforestation Compensatory Afforesta pensatory Afforestation t Area Treatment t Area Treatment t Area Treatment charges for diversion of a charges/levels (Please sp charges/levels (Please sp) charges/levels (Please sp)	ber st area involved nal of extension f leas, please clarify if pr age clearance IPA charges, head wise v tory Afforestation Compensatory Afforesta pensatory Afforestation Compensatory Afforestation t Area Treatment anagement Plan charges for diversion of a t Value charges/levels (Please sp charges/levels (Please sp))	Nature and category of proposal         Proposal number         Latent of forest area involved         Whether original of extension         If extension of leas, please clarify if proposal         Specify         Date of 1st Stage clearance         Extent of CAMPA charges, head wise v         (a) Compensatory Afforestation         (b) Additional Compensatory Afforestation         (c) Penal Compensatory Afforestation         (d) Catchment Area Treatment         (e) Wildlife Management Plan         (f) Additional charges for diversion of a         (g) Net Present Value         (h) Any other charges/levels (Please sp         (h) Any other charges/levels (Please sp         Whether payment made through chardetails or challan         Details of deposits         Type of deposits         (specity)       (Specity)	Nature and category of proposal Nature and category of proposal Proposal number Extent of forest area involved Whether original of extension If extension of leas, please clarify if propi specify Date of 1st Stage clearance Extent of CAMPA charges, head wise viz (a) Compensatory Afforestation (b) Additional Compensatory Afforestation (c) Penal Compensatory Afforestation (d) Catchment Area Treatment (e) Wildlife Management Plan (f) Additional charges for diversion of area (g) Net Present Value (h) Any other charges/levels (Please speci (b) Net Present Value (c) Net Pr	Name of ever Agency, nature of proposal Name of ever Agency, nature of proposal Nature and stegery of proposal Propessi number Extent of forest area involved Whether original of extension If extension of leas, please clarify if proposal involves addi specify Date of 1st Stage clearance Extent of CAMPA charges, head wise viz (a) Compensatory Afforestation (b) Additional Compensatory Afforestation (c) Penal Compensatory Afforestation (d) Catchment Area Treatment (e) Wildlife Management Plan (f) Additional charges for diversion of area filling under noti (g) Net Present Value (h) Any other charges/levels (Please specify) betails of deposits Type of deposits (specity) (specity) (specity)
			hallan or otherwise. I ner by UTR/ D U/ NEFT city)	hallan or otherwise. I ner by UTR/ D J/ NEFT UTR/ D	specify) hallan or otherwise. I ner by UTR/ D J/ NEFT city)	specify) hallan or otherwise. I her by UTR/ D U/ NEFT UTR/ D	specify) specify) hallan or otherwise. I hallan UTR/ D J/ NEFT City)	of area filling under not specify) hallan or otherwise. I hallan UTR/ D / NEFT city)	specify) specify) hallan or otherwise. I hallan UTR/ D J/ NEFT City)	on of area filling under not specify) hallan or otherwise. I hallan UTR/ D J/ NEFT city)	specify) specify) hallan or otherwise. I NEFT S/ NEFT	station on of area filling under not specify) hallan or otherwise. I hallan UTR/ D J/ NEFT City)	e viz station on of area filling under not specify) hallan or otherwise. I hallan or otherwise. I hallan UTR/ D	e viz station on of area filling under not specify) specify) hallan or otherwise. I hallan or otherwise. I N NEFT J/ NEFT	proposal Involves add e viz station on of area filling under not specify) specify) hallan or otherwise. I hallan or otherwise. I hallan UTR/ D	proposal involves add station on on specify) specify) hallan or otherwise. I hallan or otherwise. I b/ NEFT D/ NEFT	proposal involves add e viz station on of area filling under not specify) specify hallan or otherwise. I hallan or otherwise. I hallan UTR/ D	proposal Involves add e viz station on on specify) specify) hallan or otherwise. I hallan or otherwise. I hallan UTR/ D	proposal Involves add e viz e viz on on on specify) specify) hallan or otherwise. I hallan or otherwise. I hallan UTR/ D	proposal proposal Involves add e viz e viz station on of area filling under not specify) specify) under not challan or otherwise. I hallan or otherwise. I hallan UTR/ D	proposal relate proposal Involves add proposal Involves add station on station on specify) hallan or otherwise. I hallan or otherwise. I hallan UTR/ D
P282200000878430 60	$\frac{1}{1}$	UTR/ DD No. Ar	7/ DD No. Ar	re. In case of online	re. In case of online	a/ DD No.	notified/protected ar	notified/protected ar	notified/protected ar	notified/protected ar	notified/protected ar	notified/protected ar	notified/protected ar	notified/protected ar	additional forest area	additional forest area	additional forest area	additional forest area	additional forest area	additional forest area	additional forest area
684140 25.06 1061231		Amount Date of d deposited (Rs.)	Amount Date of d (Rs.)	Total 1781731 line payment, Online Amount Date of d deposited (Rs.)	Ine payment, Online Amount Date of d (Rs.)	Total yment, yment, sited	Total yment, yment, sited	Total yment, sited	Total Total yment, yment, sited	Total yment, sited	Total yment, sited	Total Total yment, sited	Total yment, sited	Total yment, sited	area and if so, Nil 854 Date 854 Date 0 0 0 0 0 0 0 0 0 0 0 0 0 0 0 0 0 0 0	area and if so, Nil 854 Date 854 Date 0 0 0 1061231 0 1061231 1061231 1061231 0 1061231 0 0 Amount (Rs.)	area and if so, Nil area and if so, Nil 854 Date 854 Date 0 0 0 0 0 0 0 0 0 0 0 0 0 0 0 0 0 0 0	rP/RJ/RC 2.4229 Original area and if so, Nil area and if so, Nil 854 Date 0 0 0 0 0 0 0 0 0 0 0 0 0 0 0 0 0 0 0	Road FP/RJ/R0 PP/RJ/R0 PP/RJ/R0 Original Original R54 Date R54 Date R51 Date of d R5.)	NHAI, 0 Road PP/RJ/R0 PP/RJ/R0 Original area and if so, Nil area and if so, Nil 854 Date 0 0 0 1061231 0 0 1061231 0 0 1061231 0 0 1061231 0 0 0 0 1061231 0 0 0 0 0 0 0 0 0 0 0 0 0 0 0 0 0 0 0	Rajastha Rajastha Road FP/RJ/RC Original area and if so, Nil area and if so, Nil 854 Date 0 0 0 0 1061231 0 0 1061231 1061231 0 0 0 0 0 0 0 0 0 0 0 0 0 0 0 0 0 0 0
25.06.20 Canara		Date of deposit Name of Ba which ar transferred t	f deposit	31 If deposit	31 If deposit	f deposit	31 If deposit	31 I deposit	f deposit	f deposit	if deposit	f deposit	f deposit	1 0 02.09.0	1 31 31 31 31 31 31 31 31 31 31 31 31 31	al a	al a	9 9 31 31 5 5 5 5 5 5 5 5 5 5 5 5 5 5 5 5 5	/ROAD/37/ al al 31 31 31	PROAD/37	Online Online al al al al al al al al al al al al al
Canara Bank Carporation Bank Lodhi		Name of Bank from to which amount m transferred to account w of CAF																			
0																		Bank Account of CAF which fund deposited			

Dy. Conservator of Forest (KARAN SINGH)

.... 1000 111 10 10 10 10 10 10 10 Do

# कार्यालय उप वन संरक्षक, हनुमानगढ़

कमांक : एफ() उवरा / सर्वे / 2020-21/



शर्त संख्या 22

दिनांक :

Full title of the Project - Diversion of 63.6807 Ha. of forest land in favoun fo National Highway Authority of India PIU Hanumangarh for Construction of Aapproach road for Construction of 4/6 Lane road from Choutala in Sirsa District in the State or Haryana to Rasisar in Bikaner in the State of Rajasthan from CH (0.300) km to 252.300 km this is part of Amritsar to Kandla express way under Bhartmala priyojana

File No: Proposol No. FP/RJ/ROAD/37034/2019 Date of Proposal. **19-01-2019** 

#### प्रमाण–पत्र

सैद्धान्तिक स्वीकृति की शर्त संख्या 22 की पूर्ति में यह प्रमाणित किया जाता है कि भारतीय राष्ट्रीय राजमार्ग प्राधिकरण कार्यान्वयन इकाई, हनुमानगढ़ द्वारा जिला हनुमानगढ (राज0) में प्रत्यावर्तित 2.4229 हैक्टेयर वन भूमि पर सडक निर्माण में वन संरक्षण अधिनियम, 1980 के तहत् कोई उल्लंघन नहीं किया गया है।

> ्रेट्ट (करण सिंह) उप वन संरक्षक हनुमानगढ

> > 0

### FORM -1 (For Liner Projects) Government of Rajasthan

#### Office Of The District Collector and District Magistrate Hanumangarh (Rajasthan)

No F 21()() NOC/Jud /2021/64/

Date 18/0/ /2021

#### TO WHOMSOEVER IT MAY CONCERN

In compliance of the Ministry of Environment and Forests (MoEF), Government of India's letter No. 11-9/98-FC(pt.) dated 3<sup>rd</sup> August 2009 wherein the MoEF issued guidelines on submission of evidences for having initiated and completed the process of settlement of rights under the Scheduled Tribes and other Traditional Forest Dwellers (Recognition of Forest Rights) Act, 2006 ('FRA', for short) on the forest land proposed to be deverted for non-forest purposed read with MoEF's letter dated 5<sup>th</sup> February 2013 wherein MoEF issued certain relaxation in respect of linear projects, it is certified that 2 4229 hectares of forest land proposed to be diverted in favour of <u>PD- PIU</u> Hanumangarh, National Highways Authority of India for (Construction of 4/6 Lane Expressway From Chautala in Sirsa District in the State of Haryana to Rasiser in Bikaner District in the State of Rajasthan Under Bharatmala Pariyojana (LOT-4, PKG-5) It is further certified that :-

- (a) The complete process for identification and settlement of rights under the FRA has been carried out for the entire Sub Divisions: Hanumangarh- 1.5711 Ha. Sangaria- 0.1401 Ha. & Pilibanga- 0.7117 Ha.(Roundof 0.712) Total 2.4229 Hectares of forest area proposed for diversion. A copy of records of all consultations and meetings of the Forest Rights Committee (s), Gram Sabha (s), Sub Division Level Committee (s) and the District Level Committee are enclosed as annexure A, B & C
- (b) The diversion of forest land for facilities managed by the government as required under section 3(2) of the FRA have been completed and the Gram Sabhas have given their consent to it.
- (c) The proposal does not involve recognised rights of Primitive Tribal Groups and Pre-agricultural communities

Encl. As above

Collector & D Hanuman 18/01/2020

No F 21(H) NOC/Jud /2020/ 642 - 643

- 1. I.M. F. Hanumangarh
  - PD PIU Hanumangarh, National Highways Authority of India.







( सड़क परिवहन और राजमार्ग मंत्रालय ) परियोजना कार्यान्वयन इकाई, हनुमानगढ् 191, कोर्ट रोड, नजदीक सिटी पुलिस स्टेशन, हनुमानगढ् जंक्शन- 335512

दरभाष / Phone : 01552-260069 ई-मेल/ E-mail : piuhanumangarh@nhai.org piuhanuman@gmail.com

**National Highways Authority of India** (Ministry of Road Transport & Highways) Project Implementation Unit, Hanumangarh 191, Court Road, Near City Police Sation, Hanumangarh Junction,- 335512



#### Stage-I Compliance Report - Rajasthan project (FP/RJ/ROAD/37034/2019)

SI.	Stage-I points	NHAI / User Agency Compliance
1	Legal Status of the forest land shall remain unchanged.	In Compliance
2	Compensatory afforestation shall be taken up by the Forest Department over 127.5152 ha degraded forest land (Compartment/Khasra No. 1 Village Chak 329.700 RD & 244 RD, Tehsil Lunkaransar, District-Bikaner), (Compartment/Khasra No. 1, Village Sonari Meghsinghpura, Tehsil Nohar, District Hanumangarh), (Compartment/Khasra No. 3PPN, Village 3PPN, Tehsil Suratgarh, District- Sriganganagar) at the cost of the user agency. As far as possible, a mixture of local indigenous species shall be planted and monoculture of any species may be avoided.	approved CA scheme o GoR.
3	The cost of compensatory afforestation at the prevailing wage rate as per compensatory afforestation scheme and the cost of survey, demarcation and erection of permanent pillars if required on the CA land shall be deposited in advance with the Forest Department by the project authority. The CA will be maintained for 10 years. The scheme may include appropriate provision for anticipated cost increase for works scheduled for subsequent years.	In Compliance as per the approved CA scheme and demand notes raised by concerned DCF's. CA, NPV, Pillar fixing cost, etc already deposited by NEFT/DD as per Annexure-1 in CAMPA account and respective DCF offices
	The State Government shall charge the Net Present Value (NPV) for the 63.6807 ha. forest area to be diverted under this proposal from the user agency as per the orders of the Hon'ble Supreme Court of India dated: 30/10/2002, 01/08/2003, 28/03/2008, 24/04/2008 and 09/05/2008 in IA No. 566 in WP (C) No. 202/1995 and as per the guidelines issued by the Ministry vide letters No. 5-1/1998-FC (Pt.IJ) dated: 18.09.2003, as well as letter No. 5-2/2006-FC dated: 03/10/2006 and 5-3/2007-FC dated: 05/02/2009 in this regard.	In Compliance as per the approved CA scheme and demand notes raised by concerned DCF's. CA, NPV, Pillar fixing cost, etc already deposited by NEFT/DD as per Annexure-1 in CAMPA account and respective DCF offices
	any, becoming due after finalization of the same by the Hon'ble Supreme Court of India on receipt of the report from	Undertaking Furnished Annexure-2

191, Court Road, Near City Police Sation,       raft at use a         1       Hanumagni function, 23532       In Compliance         6       User agency shall restrict the felling of trees to minimum number in the diverted forest land and the trees shall be felled under the strict supervision of the State Forest Department and the cost of felling of trees shall be deposited by the User Agency with the State Forest Department.       In Compliance         7       As far as possible maximum number of trees shall be in Compliance translocated according to detailed scheme for translocation of suitable plants prepared in consultation with the State Forest Department and the cost for the same shall be borne by the User Agency.       In Compliance         8       Road side plantation shall be done according to a scheme for Road side plantation as per IRC norms prepared in consultation with the State Forest Department and the cost for the same shall be borne by the user Agency.       In Compliance         9       The complete compliance of the FRA, 2006 shall be ensured by way of prescribed certificate from the concerned District Collector.       In Compliance         10       User agency shall raise strip plantation on both sides and central verge of the road as per the IRC norms.       In Compliance         11       Speed regulating signage will be erected along the road at regular intervals in the Protected Areas/Forest Areas.       In Compliance         12       The user agency shall provide suitable under/over pass in Protected Area/Forest Area as per recommendations of CWLW/NBWL/FAC/REC.       In Compliance as norms if required Ar	111	परियोजना कार्यान्वयन इकाई, हनुमानगढ् 191, कोर्ट रोड, नजदीक सिटी पुलिस स्टेशन, हनुमानगढ् जंक्शन- 335512	
Project Implementation Unit, Hammangarh 191, Court Road, Near City Police Sation,       Print at were with a set of the set o			
191. Court Road, Near City Police Sation,       with a weak         6       User againey Stall restrict the felling of trees to minimum number in the diverted forest land and the trees shall be felled under the strict supervision of the State Forest Department and the cost of felling of trees shall be deposited by the User Agency with the State Forest Department.       In Compliance         7       As far as possible maximum number of trees shall be translocation of suitable plants prepared in consultation with the State Forest Department and the cost for the same shall be borne by the User Agency.       In Compliance         8       Road side plantation as per IRC norms prepared in consultation with the State Forest Department and the cost for the same shall be borne by the user Agency.       In Compliance         9       The complete compliance of the FRA, 2006 shall be ensured by way of prescribed certificate from the concerned District Collector.       In Compliance.         10       User agency shall raise strip plantation on both sides and central verge of the road as per the IRC norms.       In Compliance         11       Speed regulating signage will be erected along the road at regular intervals in the Protected Areas/Forest Areas.       In Compliance as norms if required         12       The user agency shall provide suitable under/over pass in Protected Area/Forest Area as per recommendations of CWLW/NBWL/FAC/REC.       In Compliance as norms if required         13       User Agency shall obtain Environmental (Protection) Act, 1986, if applicable.       In Compliance         14       <	み~		
6         User agency shall restrict the felling of trees to minimum number in the diverted forest land and the trees shall be felled under the strict supervision of the State Forest Department and the cost of felling of trees shall be deposited by the User Agency with the State Forest Department.         In Compliance           7         As far as possible maximum number of trees shall be translocated according to detailed scheme for translocation of suitable plants prepared in consultation with the State Forest Department and the cost for the same shall be borne by the User Agency.         In Compliance           8         Road side plantation shall be done according to a scheme for Road side plantation as per IRC norms prepared in consultation with the State Forest Department and the cost for the same shall be borne by the user Agency.         In Compliance           9         The complete compliance of the FRA, 2006 shall be ensured by way of prescribed certificate from the concerned District Collector.         In Compliance.           10         User agency shall raise strip plantation on both sides and central verge of the road as per the IRC norms.         In Compliance           11         Speed regulating signage will be erected along the road at regular intervals in the Protected Areas/Forest Areas.         In Compliance as norms if required           13         User Agency shall provide suitable under/over pass in Protected Area/Forest Area as per recommendations of CWLW/NBWL/FAC/REC.         In Compliance as norms if required           14         The layout plan of the proposal shall not be changed without prior approval of Central Government.         In Co	भारत	191, Court Road, Near City Police Sation,	<b>भार तमाला</b> प्रगति के पथ पर अग्रसर
translocated according to detailed scheme for translocation of suitable plants prepared in consultation with the State Forest Department and the cost for the same shall be borne by the User Agency.In Compliance8Road side plantation shall be done according to a scheme for Road side plantation as per IRC norms prepared in consultation with the State Forest Department and the cost for the same shall be borne by the user Agency.In Compliance9The complete compliance of the FRA, 2006 shall be ensured by way of prescribed certificate from the concerned District Collector.In Compliance. All the FRA Certific District District10User agency shall raise strip plantation on both sides and central verge of the road as per the IRC norms.In Compliance11Speed regulating signage will be erected along the road at regular intervals in the Protected Areas/Forest Areas.In Compliance as norms if required12The user agency shall provide suitable under/over pass in Protected Area/Forest Area as per recommendations of CWLW/NBWL/FAC/REC.In Compliance as norms if required13User Agency shall obtain Environmental Clearance as per the provisions of the Environmental (Protection) Act, 1986, if applicable.In Compliance norms if required14The layout plan of the proposal shall not be changed without prior approval of Central Government.In Compliance15No labour camp shall be established on the forest land.In Compliance16Sufficient firewood, preferably the alternate fuel, shall be provided by the User Agency to the labourer after purchasingIn Compliance	an era onte	number in the diverted forest land and the trees shall be felled under the strict supervision of the State Forest Department and the cost of felling of trees shall be deposited by the User	
Road side plantation as per IRC norms prepared in consultation with the State Forest Department and the cost for the same shall be borne by the user Agency.In Compliance.9The complete compliance of the FRA, 2006 shall be ensured by way of prescribed certificate from the concerned District Collector.In Compliance. All the FRA Certific Bikaner, Hanuma and Sriganga districts are att herewith. (Annexure10User agency shall raise strip plantation on both sides and central verge of the road as per the IRC norms.In Compliance11Speed regulating signage will be erected along the road at regular intervals in the Protected Areas/Forest Areas.In Compliance12The user agency shall provide suitable under/over pass in Protected Area/Forest Area as per recommendations of 	7	translocated according to detailed scheme for translocation of suitable plants prepared in consultation with the State Forest Department and the cost for the same shall be borne by the	-
<ul> <li>way of prescribed certificate from the concerned District Oligonal Construction of the the term of the concerned District All the FRA Certification is the concerned District Sikaner, Hanuma and Sriganga districts are at the herewith. (Annexuree 10) User agency shall raise strip plantation on both sides and central verge of the road as per the IRC norms.</li> <li>11 Speed regulating signage will be erected along the road at regular intervals in the Protected Areas/Forest Areas.</li> <li>12 The user agency shall provide suitable under/over pass in Protected Area/Forest Area as per recommendations of CWLW/NBWL/FAC/REC.</li> <li>13 User Agency shall obtain Environmental Clearance as per the provisions of the Environmental (Protection) Act, 1986, if applicable.</li> <li>14 The layout plan of the proposal shall not be changed without prior approval of Central Government.</li> <li>15 No labour camp shall be established on the forest land.</li> <li>16 Sufficient firewood, preferably the alternate fuel, shall be provided by the User Agency to the labourer after purchasing</li> </ul>	8	Road side plantation as per IRC norms prepared in consultation with the State Forest Department and the cost for	In Compliance
central verge of the road as per the IRC norms.In Compliance11Speed regulating signage will be erected along the road at regular intervals in the Protected Areas/Forest Areas.In Compliance12The user agency shall provide suitable under/over pass in Protected Area/Forest Area as per recommendations of CWLW/NBWL/FAC/REC.In Compliance as norms if required13User Agency shall obtain Environmental Clearance as per the provisions of the Environmental (Protection) Act, 1986, if applicable.In Compliance, 	9	way of prescribed certificate from the concerned District	All the FRA Certificates of Bikaner, Hanumangar and Sriganganaga
regular intervals in the Protected Areas/Forest Areas.12The user agency shall provide suitable under/over pass in Protected Area/Forest Area as per recommendations of CWLW/NBWL/FAC/REC.In Compliance as norms if required13User Agency shall obtain Environmental Clearance as per the provisions of the Environmental (Protection) Act, 1986, if applicable.In Compliance, received and atta 	10		In Compliance
Protected Area/Forest Area as per recommendations of CWLW/NBWL/FAC/REC.norms if required13User Agency shall obtain Environmental Clearance as per the provisions of the Environmental (Protection) Act, 1986, if applicable.In Compliance, received and atta Annexure-314The layout plan of the proposal shall not be changed without prior approval of Central Government.In Compliance15No labour camp shall be established on the forest land.In Compliance16Sufficient firewood, preferably the alternate fuel, shall be provided by the User Agency to the labourer after purchasingIn Compliance	11		In Compliance
provisions of the Environmental (Protection) Act, 1986, if applicable.received and Annexure-314The layout plan of the proposal shall not be changed without prior approval of Central Government.In Compliance15No labour camp shall be established on the forest land.In Compliance16Sufficient firewood, preferably the alternate fuel, shall be provided by the User Agency to the labourer after purchasingIn Compliance	12	Protected Area/Forest Area as per recommendations of	In Compliance as per norms if required
prior approval of Central Government.In Compliance15No labour camp shall be established on the forest land.In Compliance16Sufficient firewood, preferably the alternate fuel, shall be provided by the User Agency to the labourer after purchasingIn Compliance	13	provisions of the Environmental (Protection) Act, 1986, if	received and attached
16       Sufficient firewood, preferably the alternate fuel, shall be provided by the User Agency to the labourer after purchasing       In Compliance	14		In Compliance
provided by the User Agency to the labourer after purchasing	15	No labour camp shall be established on the forest land.	In Compliance
Development Corporation or any other legal source or alternate fuel.	16	provided by the User Agency to the labourer after purchasing the same from the State Forest Department or the Forest Development Corporation or any other legal source or	In Compliance
17 The boundary of the diverted forest land shall be suitably In Compliance demarcated on ground at the project cost, as per the directions of the concerned Divisional Forest Officer.	17	demarcated on ground at the project cost, as per the directions	In Compliance

THE AL		भारतीय राष्ट्रीय राजमार्ग प्राधिकरण (सडक परिवहन और राजमार्ग मंत्रालय) परियोजना कार्यान्वयन इकाई, हनुमानगढ 191, कोर्ट रोड, नजदीक सिटी पुलिस स्टेशन, हनुमानगढ जंक्शन- 335512	दूरभाष / Phone : 01552-26 र/ E-mail : piuhanumangarh@nha piuhanuman@gmail
व्य पारत प्रारतका की ओर		National Highways Authority of India (Ministry of Road Transport & Highways) Project Implementation Unit, Hanumangarh 191, Court Road, Near City Police Sation,	भारतमाला प्रगति के पथ पर अग्रसर
	18	Hanumangarh Junction, 335512 No additional or new path will be constructed inside the forest area for transportation of construction materials for execution of the project work.	
	19	The period of diversion under this approval shall be co- terminus with the period of lease to be granted in favour of the user agency or the project life, whichever is less.	
	20	The forest land shall not be used for any purpose other than that specified in the project proposal.	In Compliance
	21	The forest land proposed to be diverted shall under no circumstances be transferred to any other agencies, department or person without prior approval of Govt. of India.	In Compliance
	22	DFO should submit a certificate, certifying that no work has been executed in violation of Forest (Conservation) Act, 1980 in the said proposal.	In Compliance
	23	Violation of any of these conditions will amount to violation of Forest (Conservation) Act, 1980 and action would be taken as per the MoEF&CC Guideline F.No. 11-42/2017-FC dated: 29.01.2018.	In Compliance
	24	Before the sanction of this project, user agency must take approval from State Government as per Aravali Notification dated: 07.05.1992.	In Compliance, the said project road does not pass through any mountainous tracts/districts of the Aravalli hills as per notification. (Enclosed Notification Annexure-8)
	25	The Project Proponent (NHAI) must allow free movement of vehicles of the Forest Department on official duty.	In Compliance as per NHAI guidelines
		Any other condition that the Ministry of Environment, Forests & Climate Change may stipulate from time to time in the interest of conservation, protection and development of forests & wildlife.	In Compliance
	18		Funds deposited in CAMPA accounted as per details Annexure-4
3	28	The compliance report shall be uploaded on e-portal (https://parivesh.nic.in).	In Compliance

Annexure-5: Advertisements in 2 papers, one Hindi one English newspapers

Annexure-6: All undertakings for the Stage-I compliance on NHAI Letter head and

उप वन संरक्षक

परियोजना निदेशक Project Director

Rs.100/- Non-Judicial Stamp paper. C.S.

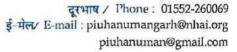
प्रवन्धक (तक)/Menager (Tech.)

भारारात्रा. प.का.ई. न्युनातगढ्मुख्यालय : जी-5 एवं 6, सेक्टर- 10, द्वारका, नई दिल्ली - 110075 : Web: www.nhaiki#g/ PIU-Hanumangarh NHAI, FIU Hanuman Gamporate Office: G-5 & 6, Sector-10, Dwarka, New Delhi-110075 :



भारतीय राष्ट्रीय राजमार्ग प्राधिकरण (सड़क परिवहन और राजमार्ग मंत्रालय) परियोजना कार्यांन्वयन इकाई, हनुमानगढ 191, कोर्ट रोड, नजदीक सिटी पुलिस स्टेशन, हनुमानगढ जंबशन- 335512

National Highways Authority of India (Ministry of Road Transport & Highways) Project Implementation Unit, Hanumangarh 191, Court Road, Near City Police Sation, Hanumangarh Junction,- 335512





#### UNDERTAKING (NPV)

We/I General Manager (Tech) & Project Director National Highway Authority of India PIU Hanumangarh are/am willing to pay the Net Present Value (NPV) for the 63.6807 ha. of Forest Land to be diverted for the said non forestry purpose as per the Hon. Supreme Court's order.

The Revision of rate of NPV is under consideration of the expert committee appointed by the Hon. Supreme Court. Therefore the user agency mentioned above also undertakes to pay difference if any in case of upward revision of the NPV.

Place-Hanumangarh Date-03.11.2020

General Managor (Tech) & Project Director National Highway Authority of India

परियोजना निर्देशक Project Director भागराप्रा. प.का . हन्मानगढ्/ NHAI, PIU-Hanumangarh

प्रबन्धक (तक.)/Manager (Tech.) भाराराप्रा. प.का.ई. गनुमानगढ़/ NHAI, PIU. Hanumangarh

प्रयन्धक (तक.) (Hanager (Tech.) भाराराझा. प.चा.ई. जानगढ/ NHAI, PIU Hanumangarh

मुख्यालय : जी-5 एवं 6, सेक्टर- 10, द्वारका, नई दिल्ली - 110075 : Corporate Office: G-5 & 6, Sector-10, Dwarka, New Delhi-110075 :



-

# भारतीय राष्ट्रीय राजमार्ग प्राधिकरण

( सड़क परिवहन और राजमार्ग मंत्रालय ) परियोजना कार्यान्वयन इकाई, हनुमानगढ़ 191, कोर्ट रोड, नजदीक सिटी पुलिस स्टेशन, हनुमानगढ़ जंक्शन- 335512 दूरभाष / Phone : 01552-260069 ई-मेल/ E-mail : piuhanumangarh@nhai.org piuhanuman@gmail.com





National Highways Authority of India (Ministry of Road Transport & Highways) Project Implementation Unit, Hanumangarh 191, Court Road, Near City Police Sation, Hanumangarh Junction,- 335512

- Sub: Construction of 4/6 lane road from Choutala in Sirsa district in the state of Haryana to Rasiser in Bikaner district in the state of Rajasthan from CH (-0.300) km to 252.500 km. This is a part of Amritsar to Kandla Express Way under Bharatmala Pariyojana. Diversion of 63.6807 ha forest land in favour of National Highways Authority of India PIU Hanumangarh.
- Ref: Stage-I Compliance Report Rajasthan project (FP/RJ/ROAD/37034/2019), RO Ministry file No. 8B/Raj/06/25/2020/FC/854 dated 02.09.2020.

#### UNDERTAKING

SI.	Stage-I points	NHAI Compliance
1	Legal Status of the forest land shall remain unchanged.	In Compliance, Legal status will remain unchanged

Place- Hanumangarh Date- 21.12.2020

चरियो तना निदेशक/Aroject Director परियोजना निदेशक/Project Director भारतगणा. प.का के भाराराप्रा. प.का.ई. हनमानगढ/ NHAI PIU-Hanumangarh NHAI, PIU-Hanumangarh

General Manager (Tech) & Project Director National Highway Authority of India

प्रवन्धक (तक.) Manager (Tech.) भारारावा. प.का.ई. ? रुमानगढ़/ NHAI, PIU. Hanumangarh

प्रावनपम (== भारताः ानगह्तं/ NHAI, Pitt Hanumangarh

1719 19



?

# भारतीय राष्ट्रीय राजमार्ग प्राधिकरण

( सड़क परिवहन और राजमार्ग मंत्रालय ) परियोजना कार्यान्वयन इकाई, हनुमानगढ़ 191, कोर्ट रोड, नजदीक सिटी पुलिस स्टेशन, हनुमानगढ़ जंक्शन- 335512 दूरभाष / Phone : 01552-260069 ई-मेल/ E-mail : piuhanumangarh@nhai.org piuhanuman@gmail.com



National Highways Authority of India (Ministry of Road Transport & Highways) Project Implementation Unit, Hanumangarh 191, Court Road, Near City Police Sation, Hanumangarh Junction,- 335512



- Sub: Construction of 4/6 lane road from Choutala in Sirsa district in the state of Haryana to Rasiser in Bikaner district in the state of Rajasthan from CH (-0.300) km to 252.500 km. This is a part of Amritsar to Kandla Express Way under Bharatmala Pariyojana. Diversion of 63.6807 ha forest land in favour of National Highways Authority of India PIU Hanumangarh.
- Ref: Stage-I Compliance Report Rajasthan project (FP/RJ/ROAD/37034/2019), RO Ministry file No. 8B/Raj/06/25/2020/FC/854 dated 02.09.2020.

#### UNDERTAKING

Compensatory afforestation shall be taken up by the Compliance as In 2 Forest Department over 127.5152 ha degraded forest per the approved CA scheme of GoR. land (Compartment/Khasra No. 1 Village Chak 329.700 RD & 244 RD, Tehsil Lunkaransar, District-Bikaner), (Compartment/Khasra No. 1, Village Sonari Meghsinghpura, Tehsil Nohar, District Hanumangarh), (Compartment/Khasra No. 3PPN, Village 3PPN, Tehsil Suratgarh, District-Sriganganagar) at the cost of the user agency. As far as possible, a mixture of local indigenous species shall be planted and monoculture of any species may be avoided.

> Place- Hanumangarh Date- 21,12.2020

परियोजना निदेशक/Project Director भाराराप्रा. प.का.ई. हन्मानगढ्/ NHAI, PIU-Hanumangarh

परियो जना जिनेहार् oject Director आगगाम प सा ह

General Manager (Tech) & Foject Director National Highway Authority of India

সুৰুহাত (-nager (Tech.) 2417.5 ानगढ/ N., - Hallumangarh

प्रबन्धक (तर्क.)/М mager (Tech.) भाराराप्रा. प.का.ई. तनुमानगढ़/ NHAI, PIU, Hanumangarh



( सड़क परिवहन और राजमार्ग मंत्रालय ) परियोजना कार्यान्वयन इकाई, हनुमानगढ़ 191, कोर्ट रोड, नजदीक सिटी पुलिस स्टेशन, हनुमानगढ़ जंक्शन- 335512 दूरभाष / Phone : 01552-260069 -मेल/ E-mail : piuhanumangarh@nhai.org piuhanuman@gmail.com



National Highways Authority of India (Ministry of Road Transport & Highways) Project Implementation Unit, Hanumangarh 191, Court Road, Near City Police Sation, Hanumangarh Junction,- 335512



- Sub: Construction of 4/6 lane road from Choutala in Sirsa district in the state of Haryana to Rasiser in Bikaner district in the state of Rajasthan from CH (-0.300) km to 252.500 km. This is a part of Amritsar to Kandla Express Way under Bharatmala Pariyojana. Diversion of 63.6807 ha forest land in favour of National Highways Authority of India PIU Hanumangarh.
- Ref: Stage-I Compliance Report Rajasthan project (FP/RJ/ROAD/37034/2019), RO Ministry file No. 8B/Raj/06/25/2020/FC/854 dated 02.09.2020.

### UNDERTAKING

The cost of compensatory afforestation at In Compliance as per the 3 approved CA scheme and per prevailing wage rate as the by notes raised demand compensatory afforestation scheme and the concerned DCF's. cost of survey, demarcation and erection of permanent pillars if required on the CA land CA, NPV, Pillar fixing cost, etc shall be deposited in advance with the Forest deposited Department by the project authority. The CA by already will be maintained for 10 years. The scheme NEFT/DD as per Annex-1 in and CAMPA account may include appropriate provision for anticipated cost increase for works scheduled respective DCF offices for subsequent years.

Place- Hanumangarh Date- 21.12.2020

परियोजना निदेशक Project Director भाराराष्ट्रा. प.का.ई. हनुमानगढ्/ NHAI, PIU-Hanumangarh

-

हन्मानगढ्

वन सरक्षक

परियोजना 🖥

प्रबन्धक (तक.)/Manager (Tech.) भाराराम्रा. प.का.ई. गन्मानगढ़/

प्रवन्धक (तक.)/Manager (Tech.) NHAI, PIU. Hanumangarh भाराराप्रा. प.का.ई. हनुमानगढ़/ NHAI, PIU. Hanumangarh General Manager (Tech) & Project Director National Highway Authority of India

Project Director

मुख्यालय : जी-5 एवं 6, सेक्टर- 10, द्वारका, नई दिल्ली - 110075 : Web: www.nhai.org. Corporate Office: G-5 & 6, Sector-10, Dwarka, New Delhi-110075 :



( सडक परिवहन और राजमार्ग मंत्रालय ) परियोजना कार्यान्वयन इकाई, हनुमानगढ् 191, कोर्ट सेड, नजदीक सिटी पुलिस स्टेशन, हनुमानगढ़ जंबशन- 335512

दरभाष / Phone: 01552-260069 -मेल/ E-mail : piuhanumangarh@nhai.org piuhanuman@gmail.com



National Highways Authority of India (Ministry of Road Transport & Highways) Project Implementation Unit, Hanumangarh 191, Court Road, Near City Police Sation, Hanumangarh Junction,- 335512



- Sub: Construction of 4/6 lane road from Choutala in Sirsa district in the state of Haryana to Rasiser in Bikaner district in the state of Rajasthan from CH (-0.300) km to 252.500 km. This is a part of Amritsar to Kandla Express Way under Bharatmala Pariyojana. Diversion of 63.6807 ha forest land in favour of National Highways Authority of India PIU Hanumangarh.
- Ref: Stage-I Compliance Report Rajasthan project (FP/RJ/ROAD/37034/2019), RO Ministry file No. 8B/Raj/06/25/2020/FC/854 dated 02.09.2020.

#### UNDERTAKING

The State Government shall charge the Net In Compliance as per the 4 Present Value (NPV) for the 63.6807 ha. forest approved CA scheme and demand notes raised by area to be diverted under this proposal from the user agency as per the orders of the Hon'ble concerned DCF's. Supreme Court of India dated: 30/10/2002, 28/03/2008, 24/04/2008 CA, NPV, Pillar fixing cost, 01/08/2003, and etc already deposited by 09/05/2008 in IA No. 566 in WP (C) No. 202/1995 and as per the guidelines issued by the Ministry NEFT/DD as per Annex-1 in CAMPA account and vide letters No. 5-1/1998-FC (Pt.II) dated: respective DCF offices 18.09.2003, as well as letter No. 5-2/2006-FC dated: 03/10/2006 and 5-3/2007-FC dated: 05/02/2009 in this regard.

परियोजना निदेशक/Project Director

भारागामा. प.का.ई. हनुमानगढ्/

Place- Hanumangarh Date- 21.12.2020

प्रबन्धक (तक.)/Manager (Tech.) भारारापा. प.का.ई. हेनुमानगढ़/ NHAI, PIU. Hanumangarh

anager (Tech.) प्रयन्धक (तक.) भारारामा. प.का.ई. न्नुमानगढ़/ NHAI, PIU. Hanumangarh

NHAI, PIU-Hanumangarh Project Director परियो जना त्रमानगत् -MILLER U E General Manager (Tech) & Project Director c·s· National Highway Authority of India

मुख्यालय : जी-5 एवं 6, सेक्टर- 10, द्वारका, नई दिल्ली - 110075 : Web: www.nhai.org. Corporate Office: G-5 & 6, Sector-10, Dwarka, New Delhi-110075 :

 $\sim$ 

वन सरक्षक हनगानगढ



( सङ्क परिवहन और राजमार्ग मंत्रालय ) परियोजना कार्यान्वयन इकाई, हनुमानगढ 191, कोर्ट रोड, नजदी<mark>क</mark> सिटी पुलिस स्टेशन, हनुमानगढ़ जंक्शन- 335512 दूरभाष / Phone : 01552-260069 ई-मेल/ E-mail : piuhanumangarh@nhai.org piuhanuman@gmail.com





National Highways Authority of India (Ministry of Road Transport & Highways) Project Implementation Unit, Hanumangarh 191, Court Road, Near City Police Sation, Hanumangarh Junction,- 335512

- Sub: Construction of 4/6 lane road from Choutala in Sirsa district in the state of Haryana to Rasiser in Bikaner district in the state of Rajasthan from CH (-0.300) km to 252.500 km. This is a part of Amritsar to Kandla Express Way under Bharatmala Pariyojana. Diversion of 63.6807 ha forest land in favour of National Highways Authority of India PIU Hanumangarh.
- Ref: Stage-I Compliance Report Rajasthan project (FP/RJ/ROAD/37034/2019), RO Ministry file No. 8B/Raj/06/25/2020/FC/854 dated 02.09.2020.

#### UNDERTAKING

5	Additional amount of the NPV of the diverted forest land, if any, becoming due after finalization of the	1000 M 100 M
	same by the Hon'ble Supreme Court of India on	rumined
	receipt of the report from the Expert Committee, shall be charged by the State Government from the User	Annexure-2
	Agency. The User Agency shall furnish an undertaking to this effect.	

Place- Hanumangarh Date-21,12.2020

परियोजना निदेशक/Project Director भाराराष्ट्रा. प.का ई. इनुसानगढ़/ NHAI. PIU-Hanumangarh

सरका

177

प्रबन्धक (तक.**ाम्राचनव**ger (Tech.) भाराराप्रा. प.का.ई. गनुमानगढ़/ NHAI, PIU. Hanumangarh

परिवोदन निरंशस्त्र Project Director General Manager (Tech) & Project Director National Highway Authority of India

प्रबन्धक (तर्क.)/Manager (Tech.) भाराराप्रा. प.का.ई. हनुमानगढ़/ NHAI, PIU. Hanumangarh

मुख्यालय : जी-5 एवं 6, सेक्टर- 10, द्वारका, नई दिल्ली - 110075 : Corporate Office: G-5 & 6, Sector-10, Dwarka, New Delhi-110075 :

2.51



( सड़क परिवहन और राजमार्ग मंत्रालय ) परियोजना कार्यान्वयन इकाई, हनुमानगढ 191, कोर्ट रोड, नजदीक सिटी पुलिस स्टेशन, हनुमानगढ़ जंक्शन- 335512 दूरभाष / Phone : 01552-260069 ई-मेल/ E-mail : piuhanumangarh@nhai.org piuhanuman@gmail.com



National Highways Authority of India (Ministry of Road Transport & Highways) Project Implementation Unit, Hanumangarh 191, Court Road, Near City Police Sation, Hanumangarh Junction,- 335512



- Sub: Construction of 4/6 lane road from Choutala in Sirsa district in the state of Haryana to Rasiser in Bikaner district in the state of Rajasthan from CH (-0.300) km to 252.500 km. This is a part of Amritsar to Kandla Express Way under Bharatmala Pariyojana. Diversion of 63.6807 ha forest land in favour of National Highways Authority of India PIU Hanumangarh.
- Ref: Stage-I Compliance Report Rajasthan project (FP/RJ/ROAD/37034/2019), RO Ministry file No. 8B/Raj/06/25/2020/FC/854 dated 02.09.2020.

#### UNDERTAKING

6 User agency shall restrict the felling of trees to minimum In Compliance number in the diverted forest land and the trees shall be felled under the strict supervision of the State Forest Department and the cost of felling of trees shall be deposited by the User Agency with the State Forest Department.

Place- Hanumangarh Date- 21.12.2020

परियोजना निदेशक / Project Director भारागप्रा. प.का.ई. हनुमानगढ् / NHAI, PIU-Hanumangarh

ufigian faister Project Director

General Managen (Tech) & Project Director National Highway Authority of India

प्रयन्धक (तक.)/Menager (Tech.) भारारायाः प-का.इ. " गिनगढ/ NHAI, PIU, Hanumangarh

प्रवन्धक (तक.)/Manager (Tech.) भाराराप्रा. प.का.ई. हनुमानगढ़/ NHAI, PIU. Hanumangarh

> मुख्यालय : जी-5 एवं 6, सेक्टर- 10, द्वारका, नई दिल्ली - 110075 : Corporate Office: G-5 & 6, Sector-10, Dwarka, New Delhi-110075 :

- 5



भारतीय राष्ट्रीय राजमार्ग प्राधिकरण (सडक परिवहन और राजमार्ग मंत्रालय)

( सङ्क पारवहन आर राजमाग मत्रात्वय ) परियोजना कार्यान्वयन इकाई, हनुमानगढ 191, कोर्ट रोड, नजदीक सिटी पुलिस स्टेशन, हनुमानगढ जंक्शन- 335512 दूरभाष / Phone : 01552-260069 ई-मेल/ E-mail : piuhanumangarh@nhai.org piuhanuman@gmail.com





National Highways Authority of India (Ministry of Road Transport & Highways) Project Implementation Unit, Hanumangarh 191, Court Road, Near City Police Sation, Hanumangarh Junction,- 335512

- Sub: Construction of 4/6 lane road from Choutala in Sirsa district in the state of Haryana to Rasiser in Bikaner district in the state of Rajasthan from CH (-0.300) km to 252.500 km. This is a part of Amritsar to Kandla Express Way under Bharatmala Pariyojana. Diversion of 63.6807 ha forest land in favour of National Highways Authority of India PIU Hanumangarh.
- Ref: Stage-I Compliance Report Rajasthan project (FP/RJ/ROAD/37034/2019), RO Ministry file No. 8B/Raj/06/25/2020/FC/854 dated 02.09.2020.

### UNDERTAKING

7	As far as possible maximum number of trees shall be	In Compliance
	translocated according to detailed scheme for translocation of suitable plants prepared in consultation with the State Forest Department and the cost for the	
	same shall be borne by the User Agency.	

Place- Hanumangarh Date- 21.12.2020

परियोजना निदेशक/Project Director भागराप्रा. प.का ई. हन्मानगढ्/ NHAI. PIU-Hanumangarh

> परियो न- सिर्फाक Project Director भारारण्डा य हा निर्माणनगढ

General Manager (Tech) & Project Director National Highway Authority of India

प्रबन्धक (तक.)/Menager (Tech.) भाराराप्रा. प.का.ई. तन्मानगढ़/ NHAI, PIU, Hanumangarh

प्रबन्धक (तक.)/Manager (Tech.) भाराराप्रा. प.का.ई. हनुमानगढ़/ NHAI, PIU. Hanumangarh

. 5. उप वल सरक्षक रान्मनमंद



( सड़क परिवहन और राजमार्ग मंत्रालय ) परियोजना कार्यान्वयन इकाई, हनुमानगढ़ 191, कोर्ट रोड, नजदीक सिटी पुलिस स्टेशन, हनुमानगढ़ जंक्शन- 335512 दूरभाष / Phone : 01552-260069 ई-मेल/ E-mail : piuhanumangarh@nhai.org piuhanuman@gmail.com





National Highways Authority of India (Ministry of Road Transport & Highways) Project Implementation Unit, Hanumangarh 191, Court Road, Near City Police Sation, Hanumangarh Junction,- 335512

- Sub: Construction of 4/6 lane road from Choutala in Sirsa district in the state of Haryana to Rasiser in Bikaner district in the state of Rajasthan from CH (-0.300) km to 252.500 km. This is a part of Amritsar to Kandla Express Way under Bharatmala Pariyojana. Diversion of 63.6807 ha forest land in favour of National Highways Authority of India PIU Hanumangarh.
- Ref: Stage-I Compliance Report Rajasthan project (FP/RJ/ROAD/37034/2019), RO Ministry file No. 8B/Raj/06/25/2020/FC/854 dated 02.09.2020.

### UNDERTAKING

8 Road side plantation shall be done according to a scheme In Compliance for Road side plantation as per IRC norms prepared in consultation with the State Forest Department and the cost for the same shall be borne by the user Agency.

Place- Hanumangarh Date-21.12.2020

परियोजना निदेशक /Project Director भागराष्ट्रा य.का र्ड. हनुमानगढ़/ NHAt. PIU-Hanumangath

ingarh

Project Director व्यागत !

General Manager (Tech) & Project Director National Highway Authority of India

प्रबन्धक (तक.)Manager (Tech.) भाराराप्रा. प.का.ई. हनुमानगढ़/ NHAI, PIU. Hanumangarh

प्रबन्धक (तक.)/Marager (Tech.)

भाराराष्ट्रा. प.का.ई. न्नुमानगढ़/

NHAI, PIU, Hanumangarh

वल सरक्षक 11 1 15



( सड्क परिवहन और राजमार्ग मंत्रालय ) परियोजना कार्यान्वयन इकाई, हनुमानगढ़ 191, कोर्ट रोड, नजदीक सिटी पुलिस स्टेशन, हनुमानगढ़ जंक्शन- 335512 दूरभाष / Phone : 01552-260069 ई-मेल/ E-mail : piuhanumangarh@nhai.org piuhanuman@gmail.com





National Highways Authority of India (Ministry of Road Transport & Highways) Project Implementation Unit, Hanumangarh 191, Court Road, Near City Police Sation, Hanumangarh Junction,- 335512

- Sub: Construction of 4/6 lane road from Choutala in Sirsa district in the state of Haryana to Rasiser in Bikaner district in the state of Rajasthan from CH (-0.300) km to 252.500 km. This is a part of Amritsar to Kandla Express Way under Bharatmala Pariyojana. Diversion of 63.6807 ha forest land in favour of National Highways Authority of India PIU Hanumangarh.
- Ref: Stage-I Compliance Report Rajasthan project (FP/RJ/ROAD/37034/2019), RO Ministry file No. 8B/Raj/06/25/2020/FC/854 dated 02.09.2020.

### UNDERTAKING

9	The complete compliance of the	FRA certificate for District Bikaner
	FRA, 2006 shall be ensured by way	(39.9826 Hactare) is herewith
	of prescribed certificate from the	submitted and Hanumangarh and
concerned District Collector.	Sriganganagar will be submitted at the earliest when received from respective	
ŕ		DC/DM offices. (Annuxure-7)

Place- Hanumangarh Date- 21.12.2020

परियोजना निदेशक/Project Director भारासाप्रा, प.क' ई. हनुपानसद/ NHAI, PIU-Hanumangarh

Project Director परियोजना निल्युत fraing -MILLING A PL General Manager (Tech) & Project Director National Highway Authority of India

प्रबन्धक (तक.) गि<del>क्तेब्रुटा</del> (Tech.) भाराराप्रा. प.का.ई. त्नुमानगढ़/ NHAI, PIU, Hanumangarh

प्रयन्धक (तक.)/Manager (Tech.) भाराराग्ना. प.क्त.ई. ग्'नुमानगढ़/ NHAI, PIU. Hanumangarh





भारतीय राष्ट्रीय राजमार्ग प्राधिकरण (सडक परिवहन और राजमार्ग मंत्रालय) दूरभाष / Phone : 01552-260069 ई-मेल/ E-mail : piuhanumangarh@nhai.org piuhanuman@gmail.com





National Highways Authority of India (Ministry of Road Transport & Highways) Project Implementation Unit, Hanumangarh 191, Court Road, Near City Police Sation, Hanumangarh Junction,- 335512

परियोजना कार्यान्वयन इकाई, हनुमानगढ़ 191, कोर्ट रोड, नजदीक सिटी पुलिस स्टेशन, हनुमानगढ़ जंक्शन- 335512

- Sub: Construction of 4/6 lane road from Choutala in Sirsa district in the state of Haryana to Rasiser in Bikaner district in the state of Rajasthan from CH (-0.300) km to 252.500 km. This is a part of Amritsar to Kandla Express Way under Bharatmala Pariyojana. Diversion of 63.6807 ha forest land in favour of National Highways Authority of India PIU Hanumangarh.
- Ref: Stage-I Compliance Report Rajasthan project (FP/RJ/ROAD/37034/2019), RO Ministry file No. 8B/Raj/06/25/2020/FC/854 dated 02.09.2020.

## **UNDERTAKING**

9.	The complete complian shall be ensured by		
	200a)	concerned District	이 사람이 있다. 이 가지 아이지 아이지 않는 것 같아요.

Place- Hanumangarh Date- 25.01.2021

General Manager (Tech) & Project Director National Highway Authority of India NHAI, PIU Hanumangarh प्रवन्धक (तक.)/Manager (Tech.) भाराराम्रा. प.का.ई. ल्यूमानगढ्/ NHAI, PIU. Hanumannarh

THO 6 6'H 1'19



( सड़क परिवहन और राजमार्ग मंत्रालय ) परियोजना कार्यान्वयन इकाई, हनुमानगढ़ 191, कोर्ट रोड, नजदीक सिटी पुलिस स्टेशन, हनुमानगढ़ जंक्शन- 335512 दूरभाष / Phone : 01552-260069 ई-मेल/ E-mail : piuhanumangarh@nhai.org piuhanuman@gmail.com





National Highways Authority of India (Ministry of Road Transport & Highways) Project Implementation Unit, Hanumangarh 191, Court Road, Near City Police Sation, Hanumangarh Junction,- 335512

- Sub: Construction of 4/6 lane road from Choutala in Sirsa district in the state of Haryana to Rasiser in Bikaner district in the state of Rajasthan from CH (-0.300) km to 252.500 km. This is a part of Amritsar to Kandla Express Way under Bharatmala Pariyojana. Diversion of 63.6807 ha forest land in favour of National Highways Authority of India PIU Hanumangarh.
- Ref: Stage-I Compliance Report Rajasthan project (FP/RJ/ROAD/37034/2019), RO Ministry file No. 8B/Raj/06/25/2020/FC/854 dated 02.09.2020.

### UNDERTAKING

10 User agency shall raise strip plantation on both sides and In Compliance central verge of the road as per the IRC norms.


Place- Hanumangarh Date- 21.12.2020

परियोजना निरेशक/Project Director भारागप्रा प.का.इं. हन्मानगढ्/ NHAI, PIU-Hanumangarh

General Manager (Tech) & Project Director National Highway Authority of India

प्रबन्धक (तर्ती)/Wanager (Tech.) भाराराप्रा. प.का.ई. रनुमानगढ़/ NHAI, PIU, Hanumangarh

प्रबन्धक (तक.)/Manager (Tech.) भाराराज्ञा. प.का.ई. न्युमानगढ़/ NHAI, PIU Hanumangarh





भारतीय राष्ट्रीय राजमार्ग प्राधिकरण (सड़क परिवहन और राजमार्ग मंत्रालय)

परियोजना कार्यान्वयन इकाई, हनुमानगढ् 191, कोर्ट रोड, नजदीक सिटी पुलिस स्टेशन, हनुमानगढ् जंक्शन- 335512 दूरभाष / Phone : 01552-260069 ई-मेल/ E-mail : piuhanumangarh@nhai.org piuhanuman@gmail.com





National Highways Authority of India (Ministry of Road Transport & Highways) Project Implementation Unit, Hanumangarh 191, Court Road, Near City Police Sation, Hanumangarh Junction,- 335512

- Sub: Construction of 4/6 lane road from Choutala in Sirsa district in the state of Haryana to Rasiser in Bikaner district in the state of Rajasthan from CH (-0.300) km to 252.500 km. This is a part of Amritsar to Kandla Express Way under Bharatmala Pariyojana. Diversion of 63.6807 ha forest land in favour of National Highways Authority of India PIU Hanumangarh.
- Ref: Stage-I Compliance Report Rajasthan project (FP/RJ/ROAD/37034/2019), RO Ministry file No. 8B/Raj/06/25/2020/FC/854 dated 02.09.2020.

### UNDERTAKING

11	Speed regulating signage will be erected along the road at	In Compliance
	regular intervals in the Protected Areas/Forest Areas.	

Place- Hanumangarh Date- 21.12.2020

परियोजना निदेशक/Project Director भाराराग्ना. प.का.ई. हनमानगढ/ NHAI, PIU-Hanumangarh Project Director

General Manager (Tech) & Project Director National Highway Authority of India

प्रबन्धक (तक.)/Manager (Tech.) भाराराप्रा. प.का.ई. गनुमानगढ़/ NHAI, PIU. Hanumangarh

प्रवासक (Annager (Tech.) भारतमेक वित्तमढू/ Nation of Setunangarh

C-5. A 12-21 CA िन्तितत



( सड़क परिवहन और राजमार्ग मंत्रालय ) परियोजना कार्यान्वयन इकाई, हनुमानगढ़ 191, कोर्ट रोड, नजदीक सिटी पुलिस स्टेशन, हनुमानगढ़ जंक्शन- 335512 दूरभाष / Phone : 01552-260069 ई-मेल/ E-mail : piuhanumangarh@nhai.org piuhanuman@gmail.com





National Highways Authority of India (Ministry of Road Transport & Highways) Project Implementation Unit, Hanumangarh 191, Court Road, Near City Police Sation, Hanumangarh Junction,- 335512

- Sub: Construction of 4/6 lane road from Choutala in Sirsa district in the state of Haryana to Rasiser in Bikaner district in the state of Rajasthan from CH (-0.300) km to 252.500 km. This is a part of Amritsar to Kandla Express Way under Bharatmala Pariyojana. Diversion of 63.6807 ha forest land in favour of National Highways Authority of India PIU Hanumangarh.
- Ref: Stage-I Compliance Report Rajasthan project (FP/RJ/ROAD/37034/2019), RO Ministry file No. 8B/Raj/06/25/2020/FC/854 dated 02.09.2020.

### UNDERTAKING

12The user agency shall provide suitable under/over pass<br/>in Protected Area/Forest Area as per recommendations<br/>of CWLW/NBWL/FAC/REC.In Compliance as<br/>per norms if<br/>required

Place- Hanumangarh Date-21.12.2020

परियोजना निदेशक/Rubject Director भाराराप्रा. प.का.ई. हन्मानगढ्/ NHAI, PIU-Hanumangarh

mangarh परियोजना निर्देशिय Project Director भारतमाज य हो इ तरमारगढ

General Manager (Tern) & Project Director National Highway Authority of India

प्रवन्धक (तक JMenager (Tech.) भाराराष्ट्रा. प.का.ई. ग्नुमानगढ़/ NHAI, FIU. Hanumangarh

प्रबन्धक (तक.)/Manager (Tech.) भाराराष्ट्रा. प.का.ई. हनुमानगढ़/ NHAI, PIU. Hanumangarh



( सड़क परिवहन और राजमार्ग मंत्रालय ) परियोजना कार्यान्वयन इकाई, हनुमानगढ 191, कोर्ट रोड, नजदीक सिटी पुलिस स्टेशन, हनुमानगढ जंक्शन- 335512

दरभाष / Phone: 01552-260069 ई-मेल/ E-mail : piuhanumangarh@nhai.org piuhanuman@gmail.com





**National Highways Authority of India** (Ministry of Road Transport & Highways) Project Implementation Unit, Hanumangarh 191, Court Road, Near City Police Sation, Hanumangarh Junction,- 335512

- Sub: Construction of 4/6 lane road from Choutala in Sirsa district in the state of Haryana to Rasiser in Bikaner district in the state of Rajasthan from CH (-0.300) km to 252.500 km. This is a part of Amritsar to Kandla Express Way under Bharatmala Pariyojana. Diversion of 63.6807 ha forest land in favour of National Highways Authority of India PIU Hanumangarh.
- Ref: Stage-I Compliance Report – Rajasthan project (FP/RJ/ROAD/37034/2019), RO Ministry file No. 8B/Raj/06/25/2020/FC/854 dated 02.09.2020.

### UNDERTAKING

13 User Agency shall obtain Environmental Clearance In Compliance, EC for the as per the provisions of the Environmental project is received and is (Protection) Act, 1986, if applicable. attached as Annexure-3

Place- Hanumangarh Date- 21.12.2020

परियोजना निरेशक/Project Director भागगणा. प.का.ई. हनमानगढ/ NHAI, PIU-Hanumangarh

परियोजना निमेशक/Project Director इन्द्रसनगढ / STITLES D General Manager (Tech) & Project Director National Highway Authority of India

प्रवन्धक (तक.) Manager (Tech.) भाराराप्रा. प.का.ई. लनुमानगढ़/ NHAI, PIU, Hanumangarh

प्रबन्धक (तक.)/Manager (Tech.) भाराराप्रा. प.का.ई. हनुमानगढ/

NHAI, PIU. Hanumangarh

C.S.



( सड़क परिवहन और राजमार्ग मंत्रालय ) परियोजना कार्यान्वयन इकाई, हनुमानगढ 191, कोर्ट रोड, नजदीक सिटी पुलिस स्टेशन, हनुमानगढ जंक्शन- 335512 दूरभाष ∕ Phone : 01552-260069 ई-मेल∕ E-mail : piuhanumangarh@nhai.org piuhanuman@gmail.com



National Highways Authority of India (Ministry of Road Transport & Highways) Project Implementation Unit, Hanumangarh 191, Court Road, Near City Police Sation, Hanumangarh Junction,- 335512



- Sub: Construction of 4/6 lane road from Choutala in Sirsa district in the state of Haryana to Rasiser in Bikaner district in the state of Rajasthan from CH (-0.300) km to 252.500 km. This is a part of Amritsar to Kandla Express Way under Bharatmala Pariyojana. Diversion of 63.6807 ha forest land in favour of National Highways Authority of India PIU Hanumangarh.
- Ref: Stage-I Compliance Report Rajasthan project (FP/RJ/ROAD/37034/2019), RO Ministry file No. 8B/Raj/06/25/2020/FC/854 dated 02.09.2020.

#### UNDERTAKING

14	The layout plan of the proposal shall not be changed	In Compliance
	without prior approval of Central Government.	

Place- Hanumangarh Date- 21.12.2020

परियोजना निदेशक/Project Director

परियोजना निदेशक/Poject Directo भाराराग्रा. प.का.ई. हनुमानगढ्/ NHAI, PIU-Hanumangarh

A Project Director परियो जना 😽 र मामगत / STOTING THE THE

General Manager (Tech) & Project Director National Highway Authority of India

प्रबन्धक (तक.) **Ale**nager (Tech.) भाराराष्ठा. प.का.ई. रनुमानगढ़/ NHAI, PIU Hanumangarh

प्रबन्धक (तक.)/Manager (Tech.) भाराराप्रा. प.का.ई. लनुमानगढ़/ NHAI, PIU. Hanumangarh



( सड़क परिवहन और राजमार्ग मंत्रालय ) परियोजना कार्यान्वयन इकाई, हनुमानगढ 191, कोर्ट रोड, नजदीक सिटी पुलिस स्टेशन, हनुमानगढ जंक्शन- 335512 दूरभाष / Phone : 01552-260069 ई-मेल/ E-mail : piuhanumangarh@nhai.org piuhanuman@gmail.com





National Highways Authority of India (Ministry of Road Transport & Highways) Project Implementation Unit, Hanumangarh 191, Court Road, Near City Police Sation, Hanumangarh Junction,- 335512

- Sub: Construction of 4/6 lane road from Choutala in Sirsa district in the state of Haryana to Rasiser in Bikaner district in the state of Rajasthan from CH (-0.300) km to 252.500 km. This is a part of Amritsar to Kandla Express Way under Bharatmala Pariyojana. Diversion of 63.6807 ha forest land in favour of National Highways Authority of India PIU Hanumangarh.
- Ref: Stage-I Compliance Report Rajasthan project (FP/RJ/ROAD/37034/2019), RO Ministry file No. 8B/Raj/06/25/2020/FC/854 dated 02.09.2020.

### UNDERTAKING

15 No labour camp shall be established on the forest land. In Compliance

Place- Hanumangarh Date- 21.12.2020

प्रबन्धक (तक.)/Manager (Tech.) भाराराप्रा. प.का.ई. लनुमानगढ/

NHAI, PIU Hanumangarh

भाराराजा. प.का.ई. हनुमानगढ्/ NHAI, PIU-Hanumangarh Project Director General Manager (Tech) & Project Director National Highway Authority of India

परियोजना निदेशक/Project Director

प्रबन्धक (तक.)/Manager (Tech.) भाराराप्रा. प.का.ई. हनुमानगढ़/ NHAI, PIU. Hanumangarh





( सड़क परिवहन और राजमार्ग मंत्रालय ) परियोजना कार्यान्वयन इकाई, हनुमानगढ़ 191, कोर्ट रोड, नजदीक सिटी पुलिस स्टेशन, हनुमानगढ़ जंक्शन- 335512 दूरभाष / Phone : 01552-260069 ई-मेल/ E-mail : piuhanumangarh@nhai.org piuhanuman@gmail.com



National Highways Authority of India (Ministry of Road Transport & Highways) Project Implementation Unit, Hanumangarh 191, Court Road, Near City Police Sation, Hanumangarh Junction,- 335512



- Sub: Construction of 4/6 lane road from Choutala in Sirsa district in the state of Haryana to Rasiser in Bikaner district in the state of Rajasthan from CH (-0.300) km to 252.500 km. This is a part of Amritsar to Kandla Express Way under Bharatmala Pariyojana. Diversion of 63.6807 ha forest land in favour of National Highways Authority of India PIU Hanumangarh.
- Ref: Stage-I Compliance Report Rajasthan project (FP/RJ/ROAD/37034/2019), RO Ministry file No. 8B/Raj/06/25/2020/FC/854 dated 02.09.2020.

#### UNDERTAKING

16 Sufficient firewood, preferably the alternate fuel, shall be provided by the User Agency to the labourer after purchasing the same from the State Forest Department or the Forest Development Corporation or any other legal source or alternate fuel.

Place- Hanumangarh Date- 21.12.2020

परियोजना निदेशक/Project Director भागराप्रा. प.का.ई. हनुमानगढ्/ NHAI, PIU-Hanumangarh

प्रबन्धक (तक.)/Manager (Tech.) भाषराप्रा. प.का.ई. लनुमानगढ़/ NHAI, PIU. Hanumangarh

परियोजना निर्णस्ते Project Director भागगपा प.का ई हनुप्रागह General Manageri(Fech) & Project Director National Highway Authority of India

प्रबन्धक (तक.)/Manager (Tech.) भाराराप्रा. प.का.ई. हनुमानगढ़/ NHAI, PIU. Hanumangarh

c. S. उत वल सरक्षक 67. .....



( सड़क परिवहन और राजमार्ग मंत्रालय ) परियोजना कार्यान्वयन इकाई, हनुमानगढ़ 191, कोर्ट रोड, नजदीक सिटी पुलिस स्टेशन, हनुमानगढ़ जंक्शन- 335512 दूरभाष / Phone : 01552-260069 ई-मेल/ E-mail : piuhanumangarh@nhai.org piuhanuman@gmail.com





National Highways Authority of India (Ministry of Road Transport & Highways) Project Implementation Unit, Hanumangarh 191, Court Road, Near City Police Sation, Hanumangarh Junction,- 335512

- Sub: Construction of 4/6 lane road from Choutala in Sirsa district in the state of Haryana to Rasiser in Bikaner district in the state of Rajasthan from CH (-0.300) km to 252.500 km. This is a part of Amritsar to Kandla Express Way under Bharatmala Pariyojana. Diversion of 63.6807 ha forest land in favour of National Highways Authority of India PIU Hanumangarh.
- Ref: Stage-I Compliance Report Rajasthan project (FP/RJ/ROAD/37034/2019), RO Ministry file No. 8B/Raj/06/25/2020/FC/854 dated 02.09.2020.

### UNDERTAKING

17 The boundary of the diverted forest land shall be suitably In Compliance demarcated on ground at the project cost, as per the directions of the concerned Divisional Forest Officer.

Place- Hanumangarh

परियोजना निदेशक/Project Director

A /Project Director परियोजन fortana.

General Manager (Tech) & Project Director National Highway Authority of India

भाराराष्ट्रा. प.का.ई. हनुमानगढ्/ NHAI. PIU-Hanumangarh

प्रबन्धक (त्रित्र.)(Manager (Tech.) भाराराया. प.का.ई. लनुमानगढ़/ NHAI, PIU. Hanumangarh

प्रबन्धक (तम् Manager (Tech.) भाराराप्रा. प.का.ई. इनुमानगढ़/ NHAI, PIU. Hanumangarh

हनुमानगढ़



( सड<mark>़क परिवहन और राजमार्ग मंत्रालय )</mark> परियोजना कार्यान्वयन इकाई, हनुमानगढ़ 191, कोर्ट रोड, नजदीक सिटी पुलिस स्टेशन, हनुमानगढ़ जंक्शन- 335512 दूरभाष / Phone : 01552-260069 ई-मेल/ E-mail : piuhanumangarh@nhai.org piuhanuman@gmail.com



National Highways Authority of India (Ministry of Road Transport & Highways) Project Implementation Unit, Hanumangarh 191, Court Road, Near City Police Sation, Hanumangarh Junction,- 335512



- Sub: Construction of 4/6 lane road from Choutala in Sirsa district in the state of Haryana to Rasiser in Bikaner district in the state of Rajasthan from CH (-0.300) km to 252.500 km. This is a part of Amritsar to Kandla Express Way under Bharatmala Pariyojana. Diversion of 63.6807 ha forest land in favour of National Highways Authority of India PIU Hanumangarh.
- Ref: Stage-I Compliance Report Rajasthan project (FP/RJ/ROAD/37034/2019), RO Ministry file No. 8B/Raj/06/25/2020/FC/854 dated 02.09.2020.

#### UNDERTAKING

No additional or new path will be constructed inside the	
forest area for transportation of construction materials for execution of the project work.	
To execution of the project work.	

Place- Hanumangarh Date- 21.12.2020

परियोजना निदेशक/Project Director भागराप्रा, प.का.ई. हनुमानगढ/ NHAI, PiU-Hanumangarh

/Project Director नात

General Manager (Tech) & Project Director National Highway Authority of India

भाराराप्रा, प.का.ई. ग्'नुमानगढ़/ NHAI, PIU, Hanumangarh

प्रबन्धक (तक्र) Wanager (Tech.)

प्रबन्धक (तक.)मार्ग्रात्र्व्यक्र (तक.) भाराराप्रा. प.का.ई. इन्नुमानगढ़/ NHAI, PIU. Hanumangarh

- 5. लग्र शक Eg IIIi:



( सड़क परिवहन और राजमार्ग मंत्रालय ) परियोजना कार्यान्वयन इकाई, हनुमानगढ 191, कोर्ट रोड, नजदीक सिटी पुलिस स्टेशन, हनुमानगढ जंक्शन- 335512 दूरभाष / Phone : 01552-260069 ई-मेल/ E-mail : piuhanumangarh@nhai.org piuhanuman@gmail.com





National Highways Authority of India (Ministry of Road Transport & Highways) Project Implementation Unit, Hanumangarh 191, Court Road, Near City Police Sation, Hanumangarh Junction,- 335512

- Sub: Construction of 4/6 lane road from Choutala in Sirsa district in the state of Haryana to Rasiser in Bikaner district in the state of Rajasthan from CH (-0.300) km to 252.500 km. This is a part of Amritsar to Kandla Express Way under Bharatmala Pariyojana. Diversion of 63.6807 ha forest land in favour of National Highways Authority of India PIU Hanumangarh.
- Ref: Stage-I Compliance Report Rajasthan project (FP/RJ/ROAD/37034/2019), RO Ministry file No. 8B/Raj/06/25/2020/FC/854 dated 02.09.2020.

### UNDERTAKING

**19** The period of diversion under this approval shall be coterminus with the period of lease to be granted in favour of the user agency or the project life, whichever is less.

Place- Hanumangarh Date- 21.12.2020

परियोजना निदेशक/Project Director भारागप्रा. प.का.ई. हर्नुमानगढ्/ NHAI. PIU-Hanumangarh

प्रबन्धक (तर्क.)/Manager (Tech.) भाराराप्रा. प.का.ई. एनमानगढ/ NHAI, PIU. Hanumangarh

General Manager (Teoh) & Project Director National Highway Authority of India

प्रबन्धक (तक.)/Manager (Tech.) भाराराप्रा. प.का.ई. ह'नुमानगढ़/ NHAI, PIU. Hanumangarh

उप वन सरक्षक 6741716

. 5



( सड़क परिवहन और राजमार्ग मंत्रालय ) परियोजना कार्यान्वयन इकाई, हनुमानगढ़ 191, कोर्ट रोड, नजदीक सिटी पुलिस स्टेशन, हनुमानगढ़ जंक्शन- 335512 दूरभाष / Phone : 01552-260069 ई-मेल∕ E-mail : piuhanumangarh@nhai.org piuhanuman@gmail.com





National Highways Authority of India (Ministry of Road Transport & Highways) Project Implementation Unit, Hanumangarh 191, Court Road, Near City Police Sation, Hanumangarh Junction,- 335512

- Sub: Construction of 4/6 lane road from Choutala in Sirsa district in the state of Haryana to Rasiser in Bikaner district in the state of Rajasthan from CH (-0.300) km to 252.500 km. This is a part of Amritsar to Kandla Express Way under Bharatmala Pariyojana. Diversion of 63.6807 ha forest land in favour of National Highways Authority of India PIU Hanumangarh.
- Ref: Stage-I Compliance Report Rajasthan project (FP/RJ/ROAD/37034/2019), RO Ministry file No. 8B/Raj/06/25/2020/FC/854 dated 02.09.2020.

### UNDERTAKING


20	The forest land shall not be used for any purpose other	In Compliance
	than that specified in the project proposal.	

Place- Hanumangarh Date- 21,12.2020

परियोजना निदेशक/Project Director धररणप्राप्रा. प.का.ई. हन्मानगढ्/ NHAL PIU-Hanumangarh परियोजना निरंभूक/Project Director नगत annar General Manager (Tech) & Project Director National Highway Authority of India

प्रबन्धक (तक.) Manager (Tech.) भाराराप्रा. प.का.ई. तनुमानगढ़/ NHAI, PIU. Hanumangarh

प्रबन्धक (तक.)/Manager (Tech.) भाराराप्रा. प.का.ई. न्नुमानगढ़/ NHAI, PIU. Hanumangarh





( सडक परिवहन और राजमार्ग मंत्रालय ) परियोजना कार्यान्वयन इकाई, हनुमानगढ़ 191, कोर्ट रोड, नजदीक सिटी पुलिस स्टेशन, हनुमानगढ जंक्शन- 335512

दरभाष / Phone : 01552-260069 ई-मेल/ E-mail : piuhanumangarh@nhai.org piuhanuman@gmail.com





National Highways Authority of India (Ministry of Road Transport & Highways) Project Implementation Unit, Hanumangarh 191, Court Road, Near City Police Sation, Hanumangarh Junction,- 335512

प्रबन्धक (तने.) Avianager (Tech.)

भाराराप्रा. प.का.ई. गन्मानगढ/ NHAI, PIU. Hanumangarh

- Sub: Construction of 4/6 lane road from Choutala in Sirsa district in the state of Haryana to Rasiser in Bikaner district in the state of Rajasthan from CH (-0.300) km to 252.500 km. This is a part of Amritsar to Kandla Express Way under Bharatmala Pariyojana. Diversion of 63.6807 ha forest land in favour of National Highways Authority of India PIU Hanumangarh.
- Ref: Stage-I Compliance Report Rajasthan project (FP/RJ/ROAD/37034/2019), RO Ministry file No. 8B/Raj/06/25/2020/FC/854 dated 02.09.2020.

#### UNDERTAKING

The forest land proposed to be diverted shall under no In Compliance 21 circumstances be transferred to any other agencies, department or person without prior approval of Govt. of India.

Place- Hanumangarh Date-21.12.2020

परियोजना निदेशक Project Director भागराप्रा. प.का.ई. हनमानगढ/ NHAI, PIU-Hanumangarh

Project Director परियोजना निरंशव भाराराजा प क THI WA

NHAL DI General Manager (Tech) & Project Director National Highway Authority of India

प्रबन्धक (तक.)/Manager (Tech.)

भाराराप्रा. प.का.ई. हेनुमानगढ/ NHAI, PIU, Hanumangarh





( सड्क परिवहन और राजमार्ग मंत्रालय ) परियोजना कार्यान्वयन इकाई, हनुमानगढ 191, कोर्ट रोड, नजदीक सिटी पुलिस स्टेशन, हनुमानगढ जंक्शन- 335512 दूरभाष ∕ Phone : 01552-260069 ई-मेल∕ E-mail : piuhanumangarh@nhai.org piuhanuman@gmail.com





National Highways Authority of India (Ministry of Road Transport & Highways) Project Implementation Unit, Hanumangarh 191, Court Road, Near City Police Sation, Hanumangarh Junction,- 335512

- Sub: Construction of 4/6 lane road from Choutala in Sirsa district in the state of Haryana to Rasiser in Bikaner district in the state of Rajasthan from CH (-0.300) km to 252.500 km. This is a part of Amritsar to Kandla Express Way under Bharatmala Pariyojana. Diversion of 63.6807 ha forest land in favour of National Highways Authority of India PIU Hanumangarh.
- Ref: Stage-I Compliance Report Rajasthan project (FP/RJ/ROAD/37034/2019), RO Ministry file No. 8B/Raj/06/25/2020/FC/854 dated 02.09.2020.

### UNDERTAKING

-	DFO should submit a certificate, certifying that no work has	In Compliance
22		
	been executed in violation of Forest (Conservation) Act,	
	1980 in the said proposal.	
	1980 III the salu proposal.	

Place- Hanumangarh Date- 21.12.2020

परियोजना निदेशक/Project Director भाराराप्रा. प.का.ई. हनुमानगढ्/ NHAI, PIU-Hanumangarh

परियोजन किस्ति Project Director भारतपुत्र येक प्रत्यानगढ General Mamager (Tech) & Project Director National Highway Authority of India

प्रबन्धक (तक.)/Manager (Tech.) भाराराप्रा. प.का.ई. र'नुमानगढ़/ NHAI, PIU, Hanumangarh

प्रबन्धक (तक.)TManager (Tech.) भाराराप्रा. प.का.ई. न्'नुमानगढ़/ NHAI, PIU. Hanumangarh



( सड़क परिवहन और राजमार्ग मंत्रालय ) परियोजना कार्यान्वयन इकाई, हनुमानगढ़ 191, कोर्ट रोड, नजदीक सिटी पुलिस स्टेशन, हनुमानगढ़ जंक्शन- 335512 दूरभाष / Phone : 01552-260069 ई-मेल/ E-mail : piuhanumangarh@nhai.org piuhanuman@gmail.com





National Highways Authority of India (Ministry of Road Transport & Highways) Project Implementation Unit, Hanumangarh 191, Court Road, Near City Police Sation, Hanumangarh Junction,- 335512

- Sub: Construction of 4/6 lane road from Choutala in Sirsa district in the state of Haryana to Rasiser in Bikaner district in the state of Rajasthan from CH (-0.300) km to 252.500 km. This is a part of Amritsar to Kandla Express Way under Bharatmala Pariyojana. Diversion of 63.6807 ha forest land in favour of National Highways Authority of India PIU Hanumangarh.
- Ref: Stage-I Compliance Report Rajasthan project (FP/RJ/ROAD/37034/2019), RO Ministry file No. 8B/Raj/06/25/2020/FC/854 dated 02.09.2020.

### UNDERTAKING

23	Violation of any of these conditions will amount to	In Compliance
	violation of Forest (Conservation) Act, 1980 and action would be taken as per the MoEF&CC Guideline F.No. 11-	
	42/2017-FC dated: 29.01.2018.	


Place- Hanumangarh Date- 21.12.2020

परियोजना निदेशक/Project Director भाराराप्रा. प.का.ई. हनुमानगढ्/ NHAI, PIU-Hanumanganियोजन, स्टिशक /Project Director भाराराण् यके हे उपनगढ

General Manager (Tech) & Project Director National Highway Authority of India

प्रबन्धक (तक.)/Manager (Tech.) भाराराप्रा. प.का.ई. ग्'नुमानगढ़/ NHAI, PIU. Hanumangarh

प्रवन्धक (तक.)/Manager (Tech.) भाराराप्रा. प.का.ई. ह'नुमानगढ़/ NHAI, PIU. Hanumangarh





( सड्क परिवहन और राजमार्ग मंत्रालय ) परियोजना कार्यान्वयन इकाई, हनुमानगढ़ 191, कोर्ट रोड, नजदोक सिटी पुलिस स्टेशन, हनुमानगढ़ जंक्शन- 335512 दूरभाष / Phone : 01552-260069 ई-मेल/ E-mail : piuhanumangarh@nhai.org piuhanuman@gmail.com



National Highways Authority of India (Ministry of Road Transport & Highways) Project Implementation Unit, Hanumangarh 191, Court Road, Near City Police Sation, Hanumangarh Junction,- 335512



- Sub: Construction of 4/6 lane road from Choutala in Sirsa district in the state of Haryana to Rasiser in Bikaner district in the state of Rajasthan from CH (-0.300) km to 252.500 km. This is a part of Amritsar to Kandla Express Way under Bharatmala Pariyojana. Diversion of 63.6807 ha forest land in favour of National Highways Authority of India PIU Hanumangarh.
- Ref: Stage-I Compliance Report Rajasthan project (FP/RJ/ROAD/37034/2019), RO Ministry file No. 8B/Raj/06/25/2020/FC/854 dated 02.09.2020.

#### UNDERTAKING

24	Before the sanction of this project, user agency must take approval from State	road does not pass through any
	Government as per Aravali Notification	mountainous tracts/districts of the
	dated: 07.05.1992.	Aravalli hills as per notification.
		(Enclosed Notification Annexure-8)

Place- Hanumangarh Date- 21.12.2020

परियोजना निदेशक/Project Director

भागगणा. च.का ई. हन्मानगढ/

परियोज्न निर्दे The Project Director भागगणा प मा नगानगतु :

प्रबन्धक (तक.)/Manager (Tech.) भाराराप्रा. प.का.ई. न्नुमानगढ़/ NHAI, PIU. Hanumangarh

NHAI, PIU-Hanumangarh كالترتية المناطعة (Tech) & Project Director General Manager (Tech) & Project Director المالية (National Highway Authority of India

प्रबन्धक (तिर्म)/Manager (Tech.) भाराराप्रा. प.का.ई. हॅनुमानगढ़/ NHAI, PIU. Hanumangarh

उप वन संरक्षक हनुमानगढ़

- 5 .



भारतीय राष्ट्रीय राजमार्ग प्राधिकरण (सडक परिवहन और राजमार्ग मंत्रालय)

परियोजना कार्यान्वयन इकाई, हनुमानगढ 191, कोर्ट रोड, नजदीक सिटी पुलिस स्टेशन, हनुमानगढ़ जंक्शन- 335512 दूरभाष / Phone : 01552-260069 ई-मेल/ E-mail : piuhanumangarh@nhai.org piuhanuman@gmail.com





National Highways Authority of India (Ministry of Road Transport & Highways) Project Implementation Unit, Hanumangarh 191, Court Road, Near City Police Sation, Hanumangarh Junction,- 335512

- Sub: Construction of 4/6 lane road from Choutala in Sirsa district in the state of Haryana to Rasiser in Bikaner district in the state of Rajasthan from CH (-0.300) km to 252.500 km. This is a part of Amritsar to Kandla Express Way under Bharatmala Pariyojana. Diversion of 63.6807 ha forest land in favour of National Highways Authority of India PIU Hanumangarh.
- Ref: Stage-I Compliance Report Rajasthan project (FP/RJ/ROAD/37034/2019), RO Ministry file No. 8B/Raj/06/25/2020/FC/854 dated 02.09.2020.

### UNDERTAKING

25	The Project Proponent (NHAI) must allow free	In Compliance as per NHAI
	movement of vehicles of the Forest Department	rules and guidelines for
	on official duty.	Toll collection.

Place- Hanumangarh Date- 21.12.2020

परियोजना निदेशक/Project Director

भारयाजना 'नदशक/Project Direct भाराराप्रा. प.का.ई. हनुमानगढ्/ NHAI, PIU-Hanumangarh

परियोजना निरंगक Project Director General Manager (Tech) & roject Director National Highway Authonity of India

प्रबन्धक (तक.)/Manager (Tech.) भाराराप्रा. प.का.ई. ह'नुमानगढ़/ NHAI, PIU. Hanumangarh

C - 5. 

मुख्यालय : जी-5 एवं 6, सेक्टर- 10, द्वारका, नई दिल्ली - 110075 : Corporate Office: G-5 & 6, Sector-10, Dwarka, New Delhi-110075 :

प्रबन्धक (तक.) Hylanager (Tech.)

भाराराष्ट्रा. प.का.ई. ननुमानगढ़/ NHAI, PIU, Hanumangarh



भारतीय राष्ट्रीय राजमार्ग प्राधिकरण ( सड्क परिवहन और राजमार्ग मंत्रालय )

परियोजना कार्यान्वयन इकाई, हनुमानगढ 191, कोर्ट रोड, नजदीक सिटी पुलिस स्टेशन, हनुमानगढ़ जंक्शन- 335512

दरभाष / Phone : 01552-260069 ई-मेल/ E-mail : piuhanumangarh@nhai.org piuhanuman@gmail.com





**National Highways Authority of India** (Ministry of Road Transport & Highways) Project Implementation Unit, Hanumangarh 191, Court Road, Near City Police Sation, Hanumangarh Junction,- 335512

- Sub: Construction of 4/6 lane road from Choutala in Sirsa district in the state of Haryana to Rasiser in Bikaner district in the state of Rajasthan from CH (-0.300) km to 252.500 km. This is a part of Amritsar to Kandla Express Way under Bharatmala Pariyojana. Diversion of 63.6807 ha forest land in favour of National Highways Authority of India PIU Hanumangarh.
- Ref: Stage-I Compliance Report Rajasthan project (FP/RJ/ROAD/37034/2019), RO Ministry file No. 8B/Raj/06/25/2020/FC/854 dated 02.09.2020.

### UNDERTAKING

	Any other condition that the Ministry of Environment, Forests & Climate Change may stipulate from time to time	In Compliance
	in the interest of conservation, protection and	
	development of forests & wildlife.	

Place- Hanumangarh Date-21.12.2020

परियोजना निदेशक/Project Director भाराराधाः प.का ई. हन्मानगढ्/ NHAI, PIU-Hanumangarh

(Project Director परियोजना निर् General Manager (Tech) & Project Director

. <

भाराराम्रा. प.का.ई. हर्नुमानगढ/ NHAI, PIU, Hanumangarh

प्रबन्धक (तवर)Manager (Tech.)

National Highway Authority of India

प्रवन्धक (तक.)/Manager (Tech.) भाराराम्रा. प.का.ई. हनुमानगढ/ NHAI, PIU. Hanumangarh



भारतीय राष्ट्रीय राजमार्ग प्राधिकरण ( सडक परिवहन और राजमार्ग मंत्रालय ) परियोजना कार्यान्वयन इकाई, हनुमानगढ 191, कोर्ट रोड, नजदीक सिटी पुलिस स्टेशन, हनुमानगढ जंक्शन- 335512

द्रभाष / Phone : 01552-260069 ई-मेल/ E-mail : piuhanumangarh@nhai.org piuhanuman@gmail.com





National Highways Authority of India (Ministry of Road Transport & Highways) Project Implementation Unit, Hanumangarh 191, Court Road, Near City Police Sation, Hanumangarh Junction,- 335512

- Sub: Construction of 4/6 lane road from Choutala in Sirsa district in the state of Haryana to Rasiser in Bikaner district in the state of Rajasthan from CH (-0.300) km to 252.500 km. This is a part of Amritsar to Kandla Express Way under Bharatmala Pariyojana. Diversion of 63.6807 ha forest land in favour of National Highways Authority of India PIU Hanumangarh.
- Ref: Stage-I Compliance Report Rajasthan project (FP/RJ/ROAD/37034/2019), RO Ministry file No. 8B/Raj/06/25/2020/FC/854 dated 02.09.2020.

### UNDERTAKING

27	All the funds received from the user agency	Funds deposited in Ad-hoc
	under the project shall be transferred/deposited	CAMPA account as per the
	to CAMPA fund only through e-portal	demand letters raised by
	(https://parivesh.nic.in).	the 3 DCF's and details
		provided in Annexure-4

Place- Hanumangarh Date- 21.12.2020

परियोजना निरंशक/Project Director भाराराप्ना. च.का ई. हन्मानगढ़/ NHAI, PIU-Hanumangarh

प्रियो न

प्रबन्धक (तक. Manager (Tech.)

भाराराप्रा. प.का.ई. ननुमानगढ़/ NHAI, PIU. Hanumangarh

TA Project Director General Manager (Techy & Project Director National Highway Authority of India

प्रबन्धक (तक.)/Manager (Tech.) भाराराप्रा. प.का.ई. ह'नुमानगढ़/ NHAI, PIU. Hanumangarh





ξ'n

#### भारतीय राष्ट्रीय राजमार्ग प्राधिकरण (सडक परिवहन और राजमार्ग मंत्रालय)

( सङ्क पारवहन आर राजमाग मत्रालय ) परियोजना कार्यान्वयन इकाई, हनुमानगढ 191, कोर्ट रोड, नजदीक सिटी पुलिस स्टेशन, हनुमानगढ़ जंबशन- 335512 दूरभाष / Phone : 01552-260069 ई-मेल/ E-mail : piuhanumangarh@nhai.org piuhanuman@gmail.com





National Highways Authority of India (Ministry of Road Transport & Highways) Project Implementation Unit, Hanumangarh 191, Court Road, Near City Police Sation, Hanumangarh Junction,- 335512

- Sub: Construction of 4/6 lane road from Choutala in Sirsa district in the state of Haryana to Rasiser in Bikaner district in the state of Rajasthan from CH (-0.300) km to 252.500 km. This is a part of Amritsar to Kandla Express Way under Bharatmala Pariyojana. Diversion of 63.6807 ha forest land in favour of National Highways Authority of India PIU Hanumangarh.
- Ref: Stage-I Compliance Report Rajasthan project (FP/RJ/ROAD/37034/2019), RO Ministry file No. 8B/Raj/06/25/2020/FC/854 dated 02.09.2020.

### UNDERTAKING

The compliance report shall be uploaded In Compliance The said on 28 report is uploaded on e-portal (https://parivesh.nic.in). PARIVESH. Place- Hanumangarh Date- 21.12.2020 परियोजना निदेशक/Project Director भाराराण्रा. प.का.ई. हनुमानगढ्/ NHAI, PIU-Hanumangarh परियोजना निरंशक foject Director General Manager (Tech) & Project Director प्रबन्धक (तर्क. manager (Tech.) भाराराषा. प.का.ई. हनमानगढ/ National Highway Authority of India NHAI, PIU. Hanumangarh प्रवन्धक (तक.)/Manager (Tech.) भाराराप्रा. प.का.ई. ह'नुमानगढ़/ NHAI, PIU, Hanumangarh c · S 34 12 Ch UTAPIC

एक सौ रुपये	alles	Rs. 1	
₹.100		ONE HUNDRED RU	
	सन्यपेव जयते रिता	DIA:89189189189	
जस्थान RAJASTHAN	NON J		BC 894349

**PIU Hanumangarh, Rajasthan, NHAI,** resident of Uttar Pradesh is the official delegated by National Highway Authority of India, Government of India, to implement the said project in the state of Rajasthan.

The Cal

And that NHAI agrees to abide by the terms and conditions of the Stage-I compliance document issued by the MoEFCC vide its letter file No. 8B/Raj/06/25/2020/FC/854 dated 02.09.2020.

Stage-I Compliance Report - Rajasthan project (FP/RJ/ROAD/37034/2019)

राजस्थान सरका

Charles and

हनुमानगढ़

S1.	Stage-I points	NHAI/User Agency Compliance
1-man	Legal Status of the forest land shall remain unchanged.	In Compliance
2,200 900 200	Compensatory afforestation shall be taken up by the Forest Department over 127.5152 ha degraded forest land (Compartment/Khasra No. 1 Village Chak 329.700 RD & 244 RD, Tehsil Lunkaransar, District-Bikaner), (Compartment/Khasra No. 1, Village Sonari Meghsinghpura, Tehsil Nohar, District Hanumangarh), (Compartment/Khasra	In Compliance as per the approved CA scheme of GoR.
1970 1970 2000	भारतमाक (तर्ज Aranager (Tech.) भाराराजा. प.का.इं. न्युनानगढ़/ NHAI, PIU Hanumangarh Egineric	परियोजना निदेशक Project Director भारासप्रा प.का ई हनुपानगढ़ / NHAI, PIU-Hanumangarh

	No. 3PPN, Village 3PPN, Tehsil Suratgarh, District- Sriganganagar) at the cost of the user agency. As far as possible, a mixture of local indigenous species shall be planted and monoculture of any species may be avoided.	
3	The cost of compensatory afforestation at the prevailing wage rate as per compensatory afforestation scheme and the cost of survey, demarcation and erection of permanent pillars if required on the CA land shall be deposited in advance with the Forest Department by the project authority. The CA will be maintained for 10 years. The scheme may include appropriate provision for anticipated cost increase for works scheduled for subsequent years.	In Compliance as per the approved CA scheme and demand notes raised by concerned DCF's. CA, NPV, Pillar fixing cost etc already deposited by NEFT/DD as per Annexure-1 in CAMPA account and respective DCI offices
4	The State Government shall charge the Net Present Value (NPV) for the 63.6807 ha. forest area to be diverted under this proposal from the user agency as per the orders of the Hon'ble Supreme Court of India dated: 30/10/2002, 01/08/2003, 28/03/2008, 24/04/2008 and 09/05/2008 in IA No. 566 in WP (C) No. 202/1995 and as per the guidelines issued by the Ministry vide letters No. 5-1/1998-FC (Pt.II) dated: 18.09.2003, as well as letter No. 5-2/2006-FC dated: 03/10/2006 and 5-3/2007-FC dated: 05/02/2009 in this regard.	In Compliance as per the approved CA scheme and demand notes raised by concerned DCF's. CA, NPV, Pillar fixing cost etc already deposited by NEFT/DD as pe Annexure-1 in CAMPA account and respective DCH offices
5	Additional amount of the NPV of the diverted forest land, if any, becoming due after finalization of the same by the Hon'ble Supreme Court of India on receipt of the report from the Expert Committee, shall be charged by the State Government from the User Agency. The User Agency shall furnish an undertaking to this effect.	Undertaking Furnished Annexure-2
6	User agency shall restrict the felling of trees to minimum number in the diverted forest land and the trees shall be felled under the strict supervision of the State Forest Department and the cost of felling of trees shall be deposited by the User Agency with the State Forest Department.	In Compliance
7	As far as possible maximum number of trees shall be translocated according to detailed scheme for translocation of suitable plants prepared in consultation with the State Forest Department and the cost for the same shall be borne by the User Agency.	In Compliance

Pg174

8	Road side plantation shall be done according to a scheme for Road side plantation as per IRC norms prepared in consultation with the State Forest Department and the cost for the same shall be borne by the user Agency.	·
9	The complete compliance of the FRA, 2006 shall be ensured by way of prescribed certificate from the concerned District Collector.	In Compliance. All the FRA Certificates of Bikaner, Hanumangarh and Sriganganagar districts are Attached herewith. (Annexure-7)
10	User agency shall raise strip plantation on both sides and central verge of the road as per the IRC norms.	In Compliance
11	Speed regulating signage will be erected along the road at regular intervals in the Protected Areas/Forest Areas.	In Compliance
12	The user agency shall provide suitable under/over pass in Protected Area/Forest Area as per recommendations of CWLW/NBWL/FAC/REC.	In Compliance as per norms if required
13	User Agency shall obtain Environmental Clearance as per the provisions of the Environmental (Protection) Act, 1986, if applicable.	In Compliance, EC received and attached Annexure-3
14	The layout plan of the proposal shall not be changed without prior approval of Central Government.	In Compliance
15	No labour camp shall be established on the forest land.	In Compliance
16	Sufficient firewood, preferably the alternate fuel, shall be provided by the User Agency to the labourer after purchasing the same from the State Forest Department or the Forest Development Corporation or any other legal source or alternate fuel.	In Compliance
17	The boundary of the diverted forest land shall be suitably demarcated on ground at the project cost, as per the directions of the concerned Divisional Forest Officer.	In Compliance
18	No additional or new path will be constructed inside the forest area for transportation of construction materials for execution of the project work.	In Compliance
9	The period of diversion under this approval shall be co- terminus with the period of lease to be granted in favour of the user agency or the project life, whichever is less.	In Compliance
	NHAL PULL Har अगरगण प	तदेशक/Project Director काई, इनुसानगढ़ / Hanumangarh

....

20	The forest land shall not be used for any purpose other than that specified in the project proposal.	In Compliance
21	The forest land proposed to be diverted shall under no circumstances be transferred to any other agencies, department or person without prior approval of Govt. of India.	\$
22	DFO should submit a certificate, certifying that no work has been executed in violation of Forest (Conservation) Act, 1980 in the said proposal.	In Compliance
23	Violation of any of these conditions will amount to violation of Forest (Conservation) Act, 1980 and action would be taken as per the MoEF&CC Guideline F.No. 11-42/2017-FC dated: 29.01.2018.	In Compliance
24	Before the sanction of this project, user agency must take approval from State Government as per Aravali Notification dated: 07.05.1992.	In Compliance, the said project road does not pass through any mountainous tracts/districts of the Aravalli hills as per notification. (Enclosed Notification Annexure-8)
25	The Project Proponent (NHAI) must allow free movement of vehicles of the Forest Department on official duty.	In Compliance as per NHAI guidelines
26	Any other condition that the Ministry of Environment, Forests & Climate Change may stipulate from time to time in the interest of conservation, protection and development of forests & wildlife.	In Compliance
27	All the funds received from the user agency under the project shall be transferred/deposited to CAMPA fund only through e-portal (https://parivesh.nic.in).	Funds deposited in CAMPA accounted as per details Annexure-4
28	The compliance report shall be uploaded on e-portal (https://parivesh.nic.in).	In Compliance

#### Other Annexures:

Annexure-5: Advertisements in 2 papers, one Hindi one English newspapers Annexure-6: All undertakings for the Stage-I compliance on NHAI Letter head and Rs.100/- Non-Judicial Stamp paper.

E.S. उप वन सरक्षक हनुमानगढ़

प्रवन्धक (तर्दे Ziancger (Tech.)

भारतसाः ए.का.ई. राषुन्तमगढ/ NHAI, PIU Hanumangarh

परियोजना निदेशक/Project Director भागगणा, य.काई, हन्मानगढ़ / NHAL PILL Hanumanitarh

ALL ANNEXURES TO THE STAGE-I COMPLIANCE REPORT.

# LIST OF ANNEXURES

SL.	ANNEXURE	DETAILS		
1	Annexure-1	CA, NPV, Pillar fixing cost, fees, etc already deposited		
		by NEFT/DD as per demand notes of each DCF in Ad-		
		hoc CAMPA account and respective DCF offices.		
		Also detailed in each DCFs report.		
2	Annexure-2	Undertaking Furnished for Additional amount of the		
		NPV of the diverted forest land, if any, becoming due		
		after finalization of the same by the Hon'ble Supreme		
		Court of India on receipt of the report from the Expert		
		Committee, shall be charged by the State Government		
		from the User Agency. The User Agency shall furnish		
		an undertaking to this effect.		
		Attached in respective DCF's compliance report		
3	Annexure-3	User Agency shall obtain Environmental Clearance as		
		per the provisions of the Environmental (Protection)		
		Act, 1986, if applicable.		
		EC for the project received and attached		
4	Annexure-4	Funds deposited in CAMPA accounted as per details.		
		All the funds received from the user agency under the		
		project shall be transferred/deposited to CAMPA fund		
		only through e-portal ( <u>https://parivesh.nic.in</u> ). Attached PARIVESH portal confirmation of fees		
		deposited.		
5	A			
5	Annexure-5	Advertisements in 2 papers, one Hindi one English		
(	A.m	newspapers, Attached		
6	Annexure-6	All undertakings for the Stage-I compliance on NHAI Letter head and Rs.100/- Non-Judicial Stamp paper.		
7	Annexure-7	Attached In respective DCF's compliance reports.		
/	Annexure-/	The complete compliance of the FRA, 2006 shall be ensured by way of prescribed certificate from the		
		concerned District Collector.		
		All the FRA Certificates of Bikaner, Hanumangarh and		
		Sriganganagar districts are Attached herewith.		
		Also attached In respective DCF's compliance report		
8	Annexure-8	Aravalli hills as per notification. (Enclosed Notification)		
0	Annexure-o	Aravani nins as per nouncation. (Enclosed nouncation)		



सडक परिवहन और राजमार्ग मंत्रालय, भारत सरकार ) परियोजना कार्यान्वयन इकाई, हनुमानगढ 191, कोर्ट रोड, नजदीक सिटी पुलिस स्टेशन, हनुमानगढ जंक्शन- 335512

National Highways Authority of India

(Ministry of Road Transport & Highways, Govt, Of India) Project Implementation Unit, Hanumangarh 191, Court Road, Near City Police Sation, Hanumangarh Junction,- 335512 NHAI/15021/1/2018/Forest/AJ-SR/1398

दूरभाष / Phone: 01552-260069 ई-मेल/ E-mail : piuhanumangarh@nhai.org piuhanuman@gmail.com





The Secretary (Forest) Secretariat Building **Rajasthan Government** Jaipur (Raj.)

- Sub: Diversion of 63.6807 Ha. of forest land in favour of National Highway Authority of India PIU Hanumangarh for construction of Approach road for Construction of 6 lane road from Choutala in Sirsa District in the State of Haryana to Rasisar in Bikaner in the state of Rajasthan from Ch (0.300) Km to 252.500 Km this is part of Amritsar to Kandla express way under Bharatmala priyojana [Proposal No. FP/RJ/ROAD/37034/2018]: Submission of Stage-I compliance report.
- Ref: REC MoEFCC, Lucknow Stage-I clearance letter No. 8B/Raj/06/25/2020/SF/854 Dated 02.09.2020

Sir,

With reference to the above mentioned subject and Stage-I clearance received for the said forest diversion proposal. Please find enclosed our compliance report for further and necessary action.

In compliance of conditions of stage-I clearance document, we have already deposited funds in CAMPA Account for Rs. 4,53,40,043/- and other statuary fees in the three DCF accounts (Bikaner, SriGanganagar & Hanumangarh District) as detailed in the compliance report.

Therefore, you are requested to kindly issue Stage-II clearance and provide working permission, that the project work may proceed immediately considering the importance of the project of national importance & strategic location.

Thanking you.

Yours faithfully,

#### Copy to the following for information please:-

Project Director oject Director ALL STATES हनपानगत to-Hanumangarh

- [1] APCCF, (FCA) Rajasthan, Aaranya Bhawan, Jaipur
- [2] CCF, Bikaner
- [3] DFO Bikaner/Hanumangarh/Sriganganagar: For information & necessary action please.
- M/s Chaitanya Projects Pvt. Ltd.: to co-ordinate & expedite. [4]

प्रवृत्धम्वक (तक)/! and (Tentch.) भाषारायाः म.का.इ. ामानगढ/ NNHAI, P(U) #tanomangarh

adorth /Project Director भाराराष्ट्र, ये.का.ई. हन्मानगढ/ NHAI, PIU Hanumangarh



भारत सरकार पर्यावरण, वन एवं जलवायु परिवर्तन मंत्रालय क्षेत्रीय कार्यालय (मध्य) Ministry of Environment, Forest & Climate Change



Regional Office (Central Region) केन्द्रीय भवन, प्रथम तल, सेक्टर एव, अलीमज, लखनऊ 220024

Kendriya Bhawan, 5<sup>th</sup> Floor, Sector H, Aliganj, Lucknow-226024, Telefax-2326696 Email: rocz.lko-mcf@gov.in, m\_env@rediffmail.com

पत्र सं0 8बी/राज0/06/25/2020/एफ.सी.

दिनांक: 02.09.2020

सेवा में,

शासन सचिव(वन), सिविल सचिवालय, राजस्थान शासन, जयपुर, राजस्थान।

# (Online Proposal No: FP/RJ/Road/37034/2019)

विषय: Diversion of 63.6807 ha. of forest land in favour of National Highways Authority of India PIU Hanumangarh for construction of approach road for construction of 4/6 lane road from Choutala in Sirsa district in the state of Haryana to Rasiser in Bikaner district in the state of Rajasthan from CH(0.300) km to 252.500 km. this is a part of Amritsar to Kandla express way under Bharatmala Pariyojna.

सन्दर्भः—आपका पत्रांक प.1(40)वन/2020 पार्ट—I दिनांक 10.08.2020

महोदय,

उपरोक्त विषयक शासन सचिव, वन विभाग, जयपुर के पत्रांक प.1(40)वन / 2020 दिनांक 01.07.2020 का आशय ग्रहण करने का कष्ट करें जिसके द्वारा विषयांकित प्रकरण में वन (संरक्षण) अधिनियम, 1980 की धारा (2) के अन्तर्गत भारत सरकार की स्वीकृति मॉगी थी।

प्रकरण को दिनांक 25.08.2020 को आहूत की गयी क्षेत्रीय संशक्त समिति (REC) की बैठक में (REC Agenda item 49.3-RAJ) शामिल किया गया था, बैठक में प्रकरण को स्वीकृति प्रदान की गयी है। क्षेत्रीय संशक्त समिति की स्वीकृति उपरान्त मुझे आपको यह सूचित करने का निर्देश हुआ है कि केन्द्र सरकार उपरोक्त विषयांकित परियोजना हेतु 63.6807 हे0 वनभूमि के प्रत्यावर्तन एवं 9096 वृक्षों के पातन की सैद्धान्तिक स्वीकृति निम्नलिखित शर्तों पर प्रदान करती है:–

- 1. Legal status of the forest land shall remain unchanged.
- 2. Compensatory afforestation shall be taken up by the Forest Department over 127.5152 ha degraded forest land (Compartment/ Khasra No.1, Village Chak 329.700 RD & 244 RD, Tehsil Lunkaransar, District-Bikaner), (Compartment/ Khasra No.1, Village Sonari Meghsinghpura, Tehsil Nohar, District Hanumangarh), (Compartment/ Khasra No.3PPN, Village 3PPN, Tehsil Suratgarh, District Sriganganagar) at the cost of the user agency. As far as possible, a mixture of local indigenous species shall be planted and monoculture of any species may be avoided.
- 3. The cost of compensatory afforestation at the prevailing wage rates as per compensatory afforestation scheme and the cost of survey, demarcation and erection of permanent pillars if required on the CA land shall be deposited in advance with the Forest Department by the project authority. The CA will be maintained for 10 years. The scheme may include appropriate provision for anticipated cost increase for works scheduled for subsequent years.
- 4. The State Government shall charge the Net Present Value (NPV) for the 63.6807 ha, forest area to be diverted under this proposal from the user agency as per the orders of the Hon'ble Supreme Court of India dated 30/10/2002, 01/08/2003, 28/03/2008, 24/04/2008 and 09/05/2008 in IA No. 566 in WP (C) No. 202/1995 and as per the guidelines issued by the Ministry vide letters No. 5-1/1998-FC (Pt.II) dated 18/09/2003, as well as letter No. 5-2/2006-FC dated 03/10/2006 and 5-3/2007-FC dated 05/02/2009 in this regard.

সৰন্ধক ( = ger (Tech.) भारारायाः प का इ. ुमानगढ़/ NHAI, PIU, Hanumangarh

परियोजना निहे 雨/Project Director भाराराणा, प.का.व. हनुमानगढ/ NHAI, PIU-Hanumangarh

5. Additional amount of the NPV of the diverted forest land, if any, becoming due after finalization of the same by the Hon'ble Supreme Court of India on receipt of the report from the Expert Committee, shall be charged by the State Government from the User Agency. The User Agency shall furnish an undertaking to

And in case of

- 6. User agency shall restrict the felling of trees to minimum number in the diverted forest land and the trees shall be felled under the strict supervision of the State Forest Department and the cost of felling of trees shall be deposited by the User Agency with the State Forest Department.
- 7. As far as possible maximum number of trees shall be translocated according to detailed scheme for translocation of suitable plants prepared in consultation with the State Forest Department and the cost for
- 8. Road side plantation shall be done according to a scheme for Road side plantation as per IRC norms prepared in consultation with the State Forest Department and the cost for the same shall be borne by the
- 9. The complete compliance of the FRA, 2006 shall be ensured by way of prescribed certificate from the
- 10. User agency shall raise strip plantation on both sides and central verge of the road as per the IRC norms.
- 11. Speed regulating signage will be erected along the road at regular intervals in the Protected Areas/ Forest
- 12. The user agency shall provide suitable under/over pass in Protected Area/Forest Area as per recommendations of CWLW / NBWL / FAC / REC.
- 13. User Agency shall obtain Environmental Clearance as per the provisions of the Environmental (Protection)
- 14. The layout plan of the proposal shall not be changed without prior approval of Central Government.
- 15. No labour camp shall be established on the forest land.
- 16. Sufficient firewood, preferably the alternate fuel, shall be provided by the User Agency to the labourer after purchasing the same from the State Forest Department or the Forest Development Corporation or any
- 17. The boundary of the diverted forest land shall be suitably demarcated on ground at the project cost, as per the directions of the concerned Divisional Forest Officer.
- 18. No additional or new path will be constructed inside the forest area for transportation of construction
- 19. The period of diversion under this approval shall be co-terminus with the period of lease to be granted in favour of the user agency or the project life, whichever is less.
- 20. The forest land shall not be used for any purpose other than that specified in the project proposal.
- 21. The forest land proposed to be diverted shall under no circumstances be transferred to any other agencies. department or person without prior approval of Govt. of India.
- 22. DFO should submit a certificate, certifying that no work has been executed in violation of Forest (Conservation) Act, 1980 in the said proposal.
- 23. Violation of any of these conditions will amount to violation of Forest (Conservation) Act, 1980 and action would be taken as per the MoEF&CC Guideline F. No. 11-42/2017-FC di 29/01/2018.
- 24. Before the sanction of this project, user agency must take approval from State Government as per Aravali Notification dated 07.05.1992.
- 25. The Project Proponent (NHAI) must allow free movement of vehicles of the Forest Department on official

प्रबन्धक (तक 0 Hoger (Tech.) भाराराप्ता. प.का.ई. चतुमानगढ़/ NHAI, PIU, Hanumangarh

परियोजन म Project Director भाराराप्रा, प्रेक्ते.इ. हन्म्यानगढ्/ NHA), PIU-Hanumangarh Pg181

- 26. Any other condition that the Ministry of Environment, Forests & Climate Change may stipulate from time to time in the interest of conservation, protection and development of forests & wildlife.
- All the funds received from the user agency under the project shall be transferred/ deposited to CAMPA fund only through *e-portal (https://parivesh.nic.in/)*.
- 28. The compliance report shall be uploaded on e-portal (https://parivesh.nic.in/).

After receipt of the compliance report from the State Government on fulfillment of the conditions mentioned above, final/stage-II approval of the Central Government, in accordance with Section-2 of the Forest (Conservation) Act, 1980, will be accorded.

भवदीया,

(प्राची गंगवार) उप वन महानिरीक्षक (केन्द्रीय)

# प्रतिलिपि सूचनार्थ एवं आवश्यक कार्यवाही हेतु प्रेषितः—

- अति0 प्रधान मुख्य वन संरक्षक(वन संरक्षण) एवं नोडल अधिकारी, वन विभाग, अरण्य भवन, झालाना इंस्टिट्यूशनल एरिया, जयपुर, राजस्थान।
- उप वन संरक्षक, बीकानेर, हनुमानगढ़, श्रीगंगानगर, राजस्थान।
- राष्ट्रीय राजमार्ग प्राधिकरण, 191, कोर्ट रोड नियर सिटी पोलिस स्टेशन, हनुमानगढ जंक्शन, हनुमानगढ, राजस्थान।
- 🔸 पर्यावरण, वन एव जलवायु परिवर्तन मंत्रालय, लखनऊ को वेबसाइट पर अपलोडिंग हेतु/आदेश पत्रावली।

उप वन महानिरीक्षक (केन्द्रीय)

प्रबन्धक (तक. ger (Tech.) भाराराजा. घ.का.ई. ('तुमानगढ़/ NHAI, PIU, Hanumangarh

परियोजना निर्देशक roject Director

भारतराजा मन्द्रशांक Project Director भारतराजा, य.का.ई. इनुसानगढ़ NHAI, PIU-Hanumangarh

and fees payed by DD's

IF

विनांक :- 25/9/2020

कार्यालय उप वन संरक्षक, बीकानेर क्रि. न-21512-5449:1

6968

इनम क : एफ ( ) सर्वे / 2019–20 / निमित्त

> परियोजना निदेशक, डायरेक्टर कम जी.एम. (टी), भारतीय राष्ट्रीय राजमार्ग प्राधिकरण, वार्यान्वयन ईकाई, 191 कॉर्ट रोड, हनुमानगढ।

Para:- Diversion of 63.6807 Ha. of forest land in favour of National High way Authority of India PIU Hanumangarh for Construction of Aapproach road for Construction of 4/6 Lane road from Choutala in Sirsa District in the State of Haryana to Rasisar in Bikaner in the state of Rajasthan from CH (0.300) km to 252.500 km this is part of Amritsar to Kandla express way under Bhartmala priyojana [Proposol No. FP/RJ/ROAD/37034/2019].

संदर्भः— भारत सरकार पर्यावरण वन एवं जलवायु परिवर्तन मन्नालय क्षेत्रीय कार्शलय (मध्य) ङ धनउ का पत्रांक 854 दिनांक 02.09.2020

महोदच,

उपरोक्त विषयान्तर्गत निवेदन है कि भारत सरकार पर्यावरण वन एट जलवायु परिवर्तन नन्नालय क्षेत्रीय कार्यालय (मध्य) लखनउ का पत्रांक 854 दिनांक 02.09.2020 द्वारा उक्त वन भूनि प्रत्यावर्तन प्रकरण Diversion of 63.6807 Ha. of forest land in favour of National Highway Authority of India PIU Hanumangarh for Construction of Aapproach road for Construction of 4/6 Lane road from Choutala in Sirsa District in the State of Haryana to Rasisar in Bikaner in the state of Rajasthan from CH (0.300) km to 252.500 km this is part of Amritsar to Kand a express way under Bhartmala priyojana [Proposol No. FP/R]/ROAD/37034/2019] में वन भूमि के प्रत्यावर्तन हेतु सशर्त सैद्वान्तिक स्वीकृति प्रवान की है अतः शर्तो अनुसार इस वन मण्डल की निम्न बिन्दुओ की ाशि जमा करवाकर तैद्वात्तिक स्वीकृति की पालना रिपोर्ट भिजवाना सुनिश्चित करावे:–

बिन्दु संख्या 3– प्रयोक्ता अभिकरण द्वारा वन विभाग के पक्ष में क्षतिपूर्ति वृक्षारोपण एव 10 वर्षों तक ्खरखाव हेतु आवश्यक धनराशि रूपये 10941638/– (अखरे रूपये एक करोड़ नो लाख इकतालिस हजार छः सी अड़तीस नात्र) कैन्या नई दिल्ली मे जमा करावे।

विन्दु संख्या 4– प्रयोक्ता अभिकरण शुद्ध वर्तमान मूल्य (एनपीवी) राशि = 39.9826 हैं। X 438000 रूपये = 17512379/– (अखरे रूपये एक करोड पिचेंतर लाख बारह हजार तीन साँ उनासी मात्र) रूपये कैम्प नद नई दिल्ली में जमा करावे। बिन्दु संख्या 6– परियोजना के निर्माण में आने वाले पेड़ों के पातन की राशि 632280 (अखरे रूपये छ: लाख बत्तीस हजार दो राँ। अस्ती मात्र) का चैक/डी.डी. उप वन संरक्षक, बीकानेर के नाम से बनाकर कार्यालय ने जलग से जमा करावे।

बिन्दु संख्या 17-- वन खण्ड चक 329.700 आर.डी एण्ड 244 आर.डी. में डीएफएल पोजना के अन्तर्गत करवाये जाने वाले क्षतिपूर्ति कृक्षारोपण क्षेत्र के बाउण्डरी पिल्लर की राशि = 30 पिल्लर X 2500 रूपये (प्रति जिल्लर) = 75000/-(अखरे रूपये पिचेतर हजार रूपये मात्र) का चैक/डी.डी. उप वन संरक्षक, बीकानेर के नाम ते बनाकर कार्यालय में अलग से जमा करावें।

उक्त के अलावा सैद्वोग्तिक स्वीकृति के शेष बिन्दुओं के बिन्दु संख्या 1 से 2.5. 7 से 16 एवं 18 से 28 की बिन्दुवार पालना सैद्वान्तिक स्वीकृति अनुसार भिजवाना सुनिश्चित करावे। प्रकरण में जमा की जाने वाली राजि ई—चालान से ऑन लाइन जमा करवाकर प्राप्ति रसीद भिजवावें।

भारत सरकार पर्यावरण, वन एवं जलवायु परिवर्तन मत्रांलय नई विल्ली के पत्रांक 7-23/2012 - एफ.सी. दिनाक 24. 07.2013 से माननीय राष्ट्रीय हरित अधिकरण(एन.जी.टी) के निर्णय दिनांक 07.11.2012 की पालना ने भारत लरकार द्वारा जारी सैद्धान्तिक स्वीकृति की प्रति 2 वैनिक समाचार पत्रों (हिन्दी एवं अंग्रेजी) में प्रकाशित करवाकर समाधार पत्रों की प्रति पालना के साथ इस कार्यालय में भिज्जवायें।

दिनांक:-

प्रतिलिपि निम्नलिखित को सूचनार्थ एवं आवश्यक कार्य हेतु प्रेषित है:--

अतिरिक्त प्रधान मुख्य वन संरक्षक, प्रोटेक्शन एवं नोडल अधिकारी एफ.सी.ए. राजस्थान जयपुर।

कमांक / सम /

धप वन संरक्षक

बीकानेर

(अमीला) राप वन सरक्षक बीकानेर

K.My Doc/Survey/Survey 20121 part ii doex प्रबन्धक (तक.)/Manager (Tech.) भाराराप्रा. प.का.इ. इनुमानगढ़/ NHAI, PIU, Hanumangarh

लंभागीय मुख्य वन संरक्षक बीकानेर।

# कार्यालय उप वन संरक्षक, हनुमानगढ़

दिनांक :30/9/2020

क्रमांक : एफ( )उवस / सर्वे / 2020–21 / 13957

परियोजना निदेशक भारतीय राष्ट्रीय राजमार्ग प्राधिकरण 191, कोर्ट रोड, नियर सिटी पोलिस स्टेशन हनुमानगढ़

विषय :- Diversion of 63.6807 Ha. of forest land in favour of National Highways Authority of India PIU Hanumangarh for construction of approach road for construction of 4/6 lane road from Choutala in Sirsa district in state of Haryana to Rasisar in Bikaner district in the state of Rajasthan from CH(0.300) km to 252.500 km. this a part of Amritsar to Kandla express way under Bharatmala Pariyojna **Proposal** No. FP/RJ/ROAD/37034/2019

प्रसंग :– श्रीमान उप वन महानिरीक्षक (केन्द्रीय), क्षेत्रीय कार्यालय (मध्य), लखनऊ का पत्रांक 854 दिनांक 02.09.2020

महोदय,

उपरोक्त विषयान्तर्गत निवेदन है कि प्रासंगिक पत्र के संलग्न प्राप्त उप वन महानिरीक्षक (केन्द्रीय) पर्यायवरण, वन एवं जलवायु परिवर्तन मंत्रालय, लखनऊ के पत्र की छायाप्रति संलग्न कर भारत सरकार द्वारा जारी सैद्धांतिक स्वीकृति में वर्णित शर्तों की बिन्दुवार अन्डरटैकिंग/पालना प्रस्तुत करें। :–

बिन्दु संख्या 3 – प्रयोक्ता अभिकरण द्वारा वन विभाग के पक्ष में क्षतिपूर्ति वृक्षारोपण एवं 10 वर्षों तक रख रखाव हेतु आवश्यक धनराशि 684140 रू. (छः लाख चौरासी हजार एक सौ चालीस)। बिन्दु संख्या 3 की पालना में सर्वे, डिमार्केशेन व स्थायी 4 पीलर निर्माण हेतु राशि @ 2500 प्रति पीलर = 10000 (दस हजार)।

बिन्दु संख्या 4 के अनुसार एनपीवी की राशि 1061231 (दस लाख इकसठ हजार दो सौ इकतीस)। प्रकरण में बिन्दु संख्या 3 पीलर निर्माण की राशि कार्यालय उप वन संरक्षक, हनुमानगढ़ में चैक/डी.डी. से जमा करावे व बिन्दु संख्या 3 की शेष राशि व बिन्दु संख्या 4 की राशि ई—चालान से ऑनलाईन जमा करायी जावे।

बिन्दु संख्या 6 – परियोजना के निर्माण में आने वाले पेड़ों के पातन की राशि 431636 (चार लाख इकतीस हजार छः सौ छतीस) का चैक/डी.डी. उप वन संरक्षक, विभागीय कार्य मण्डल सूरतगढ़ कार्यालय में अलग से जगा करावे।

बिन्दु संख्या 8 – इसकी अनुपालना हेतु परियोजना के अन्तर्गत सडक के दोनों ओर वृक्षारोपण हेतु उपलब्ध भूमि (ROW के अनुसार) का चिन्हीकरण कर IRC नोर्मस के अनुरूप (वन विभाग में प्रचलित मॉडल कॉस्ट नोर्मस को मार्गदर्शक के रूप में रखते हुए) वृक्षारोपण की विस्तृत योजना बढती महंगाई दर को मध्यनजर रखते हुए तैयार करवाई जावे तथा वृक्षारोपण की योजना पर व्यय होने वाली राशि का परियोजना में प्रावधान रखा जावे। इस विभाग के पूर्व अनुभव के अनुसार सडक निर्माण/चौडाईकरण के प्रकरणों में रिडकोर, आरएसआरडीसी लि.,

E:\Forest 2020-21\Serve (Amin) Sec\General Letter doc प्रवन्धक (तक.)/Manager (Tech.) भाराराप्रा. प.का.इ. हन्मानगढ/ NHAI. PiU-Hangmangarh

NHAI, PIU. Hanumangarh

68

पीडब्लुडी आदि द्वारा कराये गये वृक्षारोपण के परिणाम उत्साहजनक अच्छे नहीं रहे है। वन विभाग वृक्षारोपण कराने तथा उनकी देखरेख हेतु विशेषज्ञ है। अतः सडक निर्माण कार्य के साथ साथ परियोजना में रखे गये प्रावधानानुसार पर्यावरण सरंक्षण एवं वृक्षारोपण हेतु रखी गई राशि से वृक्षारोपण व उनके रख रखाव को वन विभाग के माध्यम से करवाना राज्यहित में होगा। इसकी अन्डरटैकिंग प्रस्तुत करें सैद्धांतिक स्वीकृति के विन्दुओं की विन्दु संख्या 1 से 2 व 5, 7 से 21 व 23 से 28 की बिन्दुवार अंडरटेकिंग/पालना रिपोर्ट भिजवाना सुनिष्टिचत करावे। प्रकरण में जमा की जाने वाली राशि ई–चालान से ऑनलाइन जमा कराकर प्राप्ति रसीद भिजवाये।

इसके अलावा भारत सरकार, पर्यायवरण, वन एवं जलवायु परिवर्तन मंत्रालय, नई दिल्ली के पत्रांक 7–23/2012–एफसी दिनांक 24.01.2013 से माननीय राष्ट्रीय हरित प्राधिकरण (NGT) के निर्णय दिनांक 07.11.2012 की पालना में भारत सरकार द्वारा जारी सैद्धांतिक स्वीकृति की प्रति दो दैनिक समाचार पत्रों (हिन्दी एवं अंग्रेजी) में प्रकाशित करा समाचार पत्रों की प्रति पालना के साथ इस कार्यालय में प्रस्तुत करें। साथ ही आलौच्य प्रकरण में जब तक विधिवत स्वीकृति प्राप्त नहीं हो जाती है, तब तक किसी भी प्रकार का गैर वानिकी कार्य किसी भी सूरत में नहीं कराया जावें। संलग्न :– प्रासंगिक पत्र

भवदीय

(करण सिंह) उप वन संरक्षक हनुमानगढ़

क्रमांक/सम/ प्रतिलिपि क्षेत्रीय वन अधिकारी, टिब्बी/हनुमानगढ़/पीलीबंगा को पालनार्थ प्रेषित है।

प्रबन्धक (तबा.) Manager (Tech.) भाराराप्रा. प.का.ई. हनुमानगढ़/ NHAI, PIU, Hanumangarh

परियोजना निदेशक Project Director भाराराणा. प.का ई. हनुमानगढ्/ NHAI PILLHanumangarh

उप वन संरक्षक हनुमानगढ़



वन विभाग

# कार्यालय उप वन संरक्षक, श्रीगंगानगर

(Email ID dcf.gan.forest@rajasthan.gov.in & dcf.raj.sgnr@gmail.com Phone & Fax No. 0154-2472339) क्रमांक :- एफ()उवसं/सर्व/2020-21/ 8040 दिनांक :- 23 03 2000

निमित्त,

प्रोजेक्ट डायरेक्टर कम जीएम(टी) नेशनल हाईवे ऑथेरिटी ऑफ इण्डिया 191, कोर्ट रोड नजदीक पुलिस स्टेशन हनुमानगढ।

- विषय :- Diversion of 63.6807 ha. Of forest land in favour of National Highways Authority of India, PIU Hanumangarh for construction of approach road for construction of 4/6 lane road from Choutala in Sirsa District in the the state of Haryana to Rasiserin Bikaner District in the state of Rajasthan from CH(-0.300) km to 252.500 km this is a part of Amritsar to Kandla Express way under Bharatmala Pariyojana Proposal No. (FP/RJ/ROAD/37034/2018)
- संदर्भ :-- भारत सरकार पर्यावरण वन एंव जलवायु परिवर्तन मंत्रालय क्षेत्रीय कार्यालय, लखनऊ के पत्रांक 8बी/राज0/06/25/2020/एफ.सी./ 854 दिनांक 02. 09.2020

महोदय,

उपरोक्त विषयान्तर्गत संदर्भित पत्र के क्रम में लेख है कि भारत सरकार पर्यावरण वन एंव जलवायु परिवर्तन मंत्रालय क्षेत्रीय कार्यालय, लखनऊ के पत्रांक 8बी/राज0/06/25/2020/एफ.सी./ 854 दिनांक 02.09.2020 द्वारा जारी सैद्धान्तिक स्वीकृति निम्नाकित शर्तो पर दी गई है। प्रति संलग्न है। सैद्धान्तिक स्वीकृति में अंकित समस्त बिन्दूओं की पालना की जानी है।

सैद्धान्तिक स्वीकृति के बिन्दू संo 3 में प्रयोक्ता अभिकरण द्वारा वन विभाग के पक्ष में वनक्षेत्र के संतुल्य गैर वनभूमि अर्थात 21.2752 है0 का दोगुणा क्षेत्रफल 42.55 है0 पर क्षतिपूर्ति वृक्षारोपण एवं 10 वर्षो तक रखरखाव हेतु आवश्यक धनराशि संशोधित दर 136830/-प्रति है0 से राशि रू. 58.22,117/- वेबपोर्टल OSMFWP (Online Submission & Monitoring of Forest & Wildlife Clearence Portal) द्वारा सृजित ई-चालान द्वारा जमा की जायेगी। बिन्दू संख्या 3 की पालना में सर्वे डिमार्केशन व स्थायी 107 पीलर निर्माण हेतु राशि @ 2500 प्रति पीलर 2,67,500/- रू.

बिन्दू संख्या 4 में प्रयोक्ता अधिकारी अभिकरण द्वारा माननीय उच्चतम न्यायालय के रिट पिटीशन (सिविल) 202/1995 के अन्तर्गत आई.ए. संख्या 566 एवं भारत सरकार के पत्र संख्या 5–3/2007–एफ.सी. दिनांक 05.02.2009 तथा 12–2/2010– CAMPA दिनांक 09. 06.2016 में दिये गए आदेशानुसार शुद्ध वर्तमान मूल्य (एन.पी.वी.) की निर्धारित राशि 4.38 लाख प्रति है0 की दर से राशि रू. 93,18,538/– जमा करावे। इस प्रकार से कुल डिमाण्ड राशि निम्नानुसार है :–

क्र. सं.	मद का विवरण	दर	राशि
1	क्षतिपूर्ति वृक्षारोपण एवं 12 वर्षे तक रखरखाव हेतु (CA DFL)	136830 / – प्रति हैक्टर	5822117/-
2	एन.पी.वी (NPV)	438000 / - प्रति हैक्टर	9318538/-
	कुल योग	N	15140655/-

C:\Users\acer\Downloads\Demand Note.doc No. 8 प्रबन्धक (तल्क)ग्राह्मबहुहा (Tech.)

भाराराम्रा. प.का.ई. ह'नुमानगढ़/ NHAI, PIU. Hanumangarh परियोजना निदेशके Project Director भारारीया. प.का.ई. हनुमानगढ्/ NHAI, PIU-Hanumangarh

Scanned with CamScanner

बिन्दु संख्या 8 – इसकी अनुपालना हेतु परियोजना के अन्तर्गत सड़क के दोनों ओर वृक्षारोपण हेतु उपलब्ध भूमि (ROW के अनुसार) का चिन्हीकरण कर IRC नोर्मस के अनुरूप (वन विभाग में प्रचलित मॉडल कॉस्ट नोर्मस को मार्गदर्शक के रूप में रखते हुए) वृक्षारोपण की विस्तृत योजना बढती महंगाई दर को मध्यनजर रखते हुए तैयार करवाई जावे तथा वृक्षारोपण की योजना पर व्यय होने वाही राशि का परियोजना में प्रावधान रखा जावे। इस विभाग के पूर्व अनुभव के अनुसार सड़क निर्माण/चौड़ाईकरण के प्रकरणों में रिडकोर, आरएसआरडीसी लि. ,पीडब्लुडी आदि द्वारा कराये गये वृक्षारोपण के परिणाम उत्साहजनक अच्छे नही रहे है। वन विभाग वृक्षारोपण कराने तथा उनकी देखरेख हेतु विशेषज्ञ है। अतः सड़क निर्माण कार्य के साथ–साथ परियोजना में रखे गये प्रावधानानुसार पर्यावरण संरक्षण एवं वृक्षारोपण हेतु रखी गई राशि से वृक्षारोपण व उनके रख रखाव को वन विभाग के माध्यम से करवाना राज्यहित में होगा।

उप वन सरंक्षक, विभागीय कार्य मण्डल, सूरतगढ के पत्रांक 1074 दिनांक 28.09.2020 द्वारा 212 बाधित पेडों को कटवाने का विभागीय मूल्य **293639 /** –रू. है। प्रकरण में बिन्दू संख्या 3 पीलर निर्माण की राशि 2,67,500 / –रू. कुल राशि 5,61,139 / –रू. इस कार्यालय उप वन संरक्षक. श्रीगंगानगर के नाम से जमा करावे ताकि आगामी कार्यवाही की जा सके।

उपरोक्त कुल राशि रू. 15140655+293639+267500 = 1,57,01,794/-रू. मदवार आनलाईन पोर्टल के माध्यम से जमा करावे तथा आनलाईन ई–चालान की छाया प्रतियो प्रस्तुत करे ताकि अग्रिम कार्यवाही की जा सके। संलग्न :– उक्तानुसार।

> भवदीय (आशुतोष ओझा)IFS उप वन संरक्षक श्रीगंगानगर दिनांक :--

क्रमांक :- सम/

प्रतिलिपि निम्नलिखित को सूचनार्थ एवं आवश्यक कार्यवाही हेतु प्रेषित है :--

- श्रीमान् अति. प्रधान मुख्य वन संरक्षक, वन सुरक्षा एवं नोडल अधिकारी, एफ.सी.ए. राजस्थान जयपुर।
- 2. श्रीमान् संभागीय मुख्य वन संरक्षक, बीकानेर।
- जिला कलक्टर, श्रीगंगानगर।

प्रबन्धक (तकी)/Manager (Tech.) भाराराप्रा. प.का.ई. हनुमानगढ/ NHAI, PIU, Hanumangarh

परियोजना निदेशक/Project-Director भारासप्रा. च.का.ई. हनुपानस्ति/ NHAI, PIU-Hanumangarh / उप वन संरक्षक, श्रीगंगानगर

Scanned with CamScanner

C:\Users\acer\Downloads\Demand Note.doc No. 9

# भारतीय राष्ट्रीय राजमार्ग प्राधिकरण

(सड्क परिवहन और राजमार्ग मंत्रालय, भारत सरकार) परियोजना कार्यान्वयन इकाई, हनुमानगढ 191, कोर्ट रोड, नजदीक सिटी पुलिस स्टेशन, हनुमानगढ जंक्शन- 335512

National Highways Authority of India

(Ministry of Road Transport & Highways, Govt. Of India) Project Implementation Unit, Hanumangarh 191, Court Road, Near City Police Sation, दूरभाष / Phone : 01552-260069 ई-मेल/ E-mail : piuhanumangarh@nhai.org piuhanuman@gmail.com



दिनांक: 09.10.2020

भाराराप्रा/15021/1/2018/Forest(AJ/SR)/1335

Hanumangarh Junction,- 335512

उप वन संरक्षक, बीकानेर।

# उप वन संरक्षक हनुमानगढ।

उप वन संरक्षक श्रीगंगानगर

विषयः भारतमाला परियोजना (लौट–4/पैकेज–5) के अन्तर्गत इकॉनोमिक कॉरिडोर अमृतसर–कांडला परियोजना के राष्ट्रीय राजमार्ग संख्या 754K के संगरिया (जिला हनुमानगढ़) से रासिसर (जिला बीकानेर) खण्ड तक छः लेन का बनाने आदि कार्य के अन्तर्गतः कैमपा राशि (Ad-HOC-CAMPA) जमा करवाने के संबंध में (Forest Proposal No. FP/RJ/ROAD/37034/2019)।

- संदर्भः [1] कार्यालय उप वन संरक्षक बीकानेर का पत्र क्रमांक 6968 दिनांक 25.09.2020।
  - [2] कार्यालय उप वन संरक्षक हनुमानगढ का पत्र क्रमांक 13957 दिनांक 30.09.2020।
    - [3] कार्यालय उप नव संरक्षक श्रीगंगानगर का पत्र क्रमांक 8040 दिनांक 29.09.2020।
    - [4] भारत सरकार पर्यावरण एवं जलवायु परिवर्तन मंत्रालय, क्षेत्रीय कार्यालय लखनऊ का पत्र क्रमांक 854 दिनांक 02.09.2020 ।

महोदय,

उपरोक्त विषयान्तर्गत कार्यालय उप वन संरक्षक बीकानेर, हनुमानगढ व श्रीगंगानगर (संदर्भ–01 से 03) द्वारा निम्न राशि कैमपा में जमा करवाने बाबत् निवेदन किया गया था। निम्न विवरण अनुसार आप द्वारा चाही गई धनराशि कैमपा (Ad-HOC-CAMPA) फंड के सुसंगत खाते में जमा करवा दी गई है। अतः आपसे अनुरोध है कि कृपया शीघ्र कार्य करने की अनुगति जारी करने का कष्ट करें।

क्र.स.	उप वन संरक्षक	डिमाण्ड राशि विवरण	भाराराप्रा द्वारा जमा करवाई राशि का विवरण
4	बीकानेर	1,09,41,638.00	
3	बाकागर	1,75,12,379.00	CAMPA Account No: 150856137034433 Amount: 4,53,40,043/-
2	हनूमानगढ	6,84,140.00	UTR No: P28220000878430
2	6.3.11.1.0	10,61,231.00	BANK: CANARA BANK
3	श्रीगंगानगर	58,22,117.00	Application No: 6137034433
3	SUMMER	93,18,538.00	MoEF/SG File No: 8B/RAJ/06/25/2020
	कुल राशि	4,53,00,43.00	

उपरोक्त के अतिरिक्त उप वन संरक्षक बीकानेर के पत्र में वर्णित धनराशि (6,32,280 / - + 75,000 / -) उनके कार्यालय में डिमाण्ड ड्राफ्ट जरिये इस कार्यालय के पत्र क्रमांक 1325 दिनांक 07.10.2020 तथा उप वन संरक्षक श्रीगंगानगर के पत्र में वर्णित धनराशि (2,93,639 / - + 2,67,500 / -) उनके कार्यालय में डिमाण्ड ड्राफ्ट जरिये इस कार्यालय के पत्र क्रमांक 1334 दिनांक 09.10.2020 द्वारा जमा करवा दी गई है।

उप वन संरक्षक हनुमानगढ (4,31,636/− + 10,000/−) द्वारा चाही गई शेष राशि शीघ्र ही उनके कार्याल्य में जमा करवा दी जावेगी।

Uffulture fairly Project Director

उपरोक्त सूचनार्थ व आगामी आवश्यक कार्यवाही हेतु प्रेषित है।

ਸਰਫੀਧ ला निदेशक परियोज

संलग्नः उपरोक्तानुसार।

प्रतिलिपि निम्न को सूचनार्थ प्रेषित है:–

प्रवन्धक (तर्फ)/manager <sup>[1]</sup> भाराराप्रा. प.का.ई. त्'नुमानगढ़<sup>[2]</sup> NHAI, PIU, Hanumangarh<sup>3]</sup> [4]

मुख्य महाप्रबन्धक (तक) एवं क्षेत्रीय अधिकारी, भाराराप्रा क्षेत्रीय कार्यालय जयपुर। अति. प्रधान गुख्य वन संरक्षक, वन सुरक्षा एवं नोडल अधिकारी, एफ.सी.ए. राजस्थान जयपुर। संभागीय मुख्य वन संरक्षक, बीकानेर।

M/s. Chaitanya Projects Consultancy Pvt. Ltd. : For necessary co-ordination.



भारतीय राष्ट्रीय राजमार्ग प्राधिकरण ( सड़क परिवहन और राजमार्ग मंत्रालय, भारत सरकार ) परियोजना कार्यान्वयन इकाई, हनुमानगढ 191, कोर्ट रोड, नजदीक सिटी पुलिस स्टेशन, हनुमानगढ जंबशन- <sup>335512</sup> National Highways Authority of India (Ministry of Road Transport & Highways, Govt. Of India) Project Implementation Unit, Hanumangarh 191, Court Road, Near City Police Sation, Hanumangarh Junction,- 335512 भाराराप्रा/15021/1/2018/Forest(AJ/SR)/1325

दूरभाष / Phone : 01552-260069 ई-मेल/ E-mail : piuhanumangarh@nhai.org piuhanuman@gmail.com



भारतमाला प्रगति के पद्य पर अग्रसर

दिनांक:07.10.2020

उप वन संरक्षक, वीकानेर।

विषयः भारतमाला परियोजना (लौट-4/पैकेज-5) के अन्तर्गत इकॉनोमिक कॉरिडोर अमृतसर-कांडला परियोजना के राष्ट्रीय राजमार्ग संख्या 754K के संगरिया (जिला हनुमानगढ़) से रासिसर (जिला बीकानेर) खण्ड तक छः लेन का बनाने आदि कार्य के अन्तर्गतः राशि जमा करवाने के संबंध में (Forest Proposal No. FP/RJ/ROAD/37034/2019)

संदर्भः आपका पत्र क्रमांक 6968 दिनांक 25.09.2020।

महोदय.

उपरोक्त विषयान्तर्गत संदर्गित पत्र के क्रम में बिन्दु संख्या 06 के अन्तर्गत परियोजना के निर्माण में आने वाले पेड़ो के पातन की राशि रुपये 6,32,280/– जरिये Punjab National Bank, Demand Draft No 327966 दिनांक 06.10.2020 इस पत्र के साथ संलग्न है।

बिन्दु संख्या 17 के अन्तर्गत क्षतिपूर्ति वृक्षारोपण क्षेत्र के बाउण्डरी पिल्लर की राशि रुपये 75,000/— जरिये Punjab National Bank, Demand Draft No 327965 दिनांक 06.10.2020 इस पत्र के साथ संलग्न है।

सूचनार्थ व आवश्यक कार्यवाही हेतु प्रेषित है।

Helin: 2 Nos Original DD.


परियोजना निदेशक/Routet Director भारासाधाः प.का १. हन्। NHAL PIU-Hanuman Carn

भवदीय

पण्परियोजनाके अधेयस्पर Director भागगणा. प.का.ई. हेन्मानगढ् / NHAI, PIU-Hanumangarh

प्रतिलिपि निम्न को सूचनार्थ प्रेषित है:--

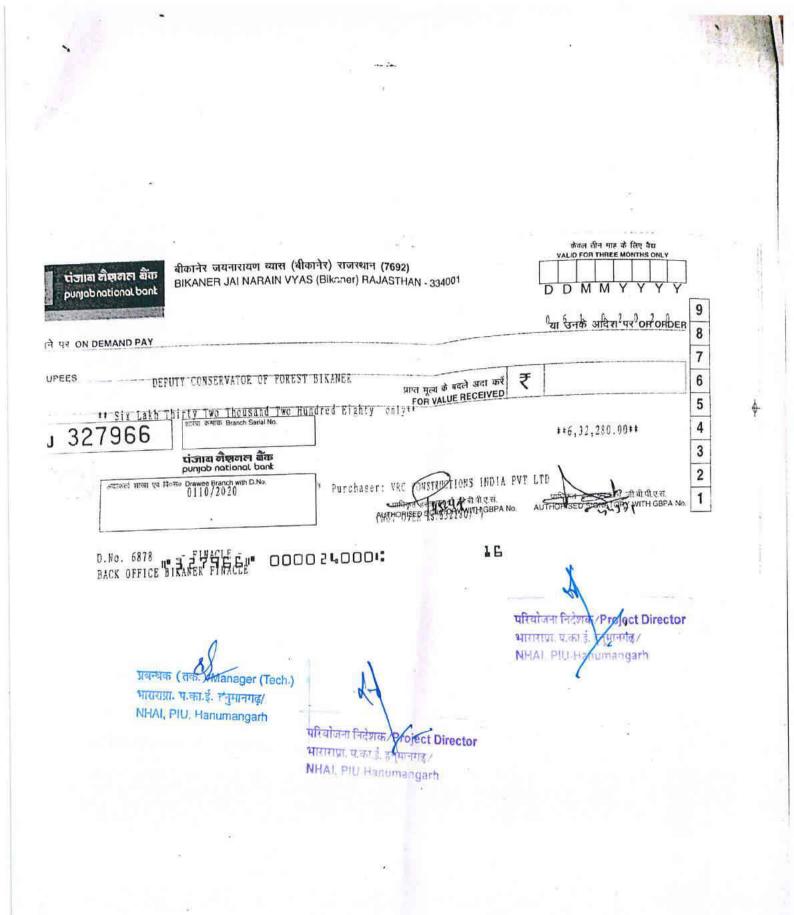
- मुख्य महाप्रबन्धक (तक) एवं क्षेत्रीय अधिकारी, भाराराप्रा क्षेत्रीय कार्यालय जयपुर । [1]
- संभागीय मुख्य वन संरक्षक, बीकानेर। [2]




प्रबन्धक (तद anager (Tech.) भारारामा. प.का.ई. हतुमानगढ़/ NHAI, PIU. Hanumangarh

मुख्यालय : जी-5 एवं 6, सेक्टर- 10, द्वारका, नई दिल्ली - 110075 : मुख्यालय : जा-5 एव 0, Corporate Office: G-5 & 6, Sector-10, Dwarka, New Delhi-110075 : Web: www.nhai.org.

Scanned with CamScanner



Scanned with CamScanner



प्रबन्धक (तक.)/Manager (Tech.) भाराराज्ञा. प.का.ई. ह'नुमानगढ़/ NHAI, PIU, Hanumangarh

Scanned with CamScanner



भारतीय राष्ट्रीय राजमार्ग प्राधिकरण

( **सड्क परिवहन और राजमार्ग मंत्रालय, भारत सरकार** ) परिवोजना कार्यान्वयन इकाई, हनुमानगढ़ 191, कोर्ट रोड, नजदीक सिटी पुलिस स्टेशन, हनुमानगढ़ जंक्शन- 335512

National Highways Authority of India

(Ministry of Road Transport & Highways, Govt. Of India) Project Implementation Unit, Hanumangarh 191, Court Road, Near City Police Sation, Hanumangarh Junction,- 335512 케戌I닷IJI/15021/1/2018/Forest(AJ/SR)/1347 दूरभाष / Phone : 01552-260069 ई-मेल/ E-mail : piuhanumangarh@nhai.org piuhanuman@gmail.com



दिनांक: 15.10.2020

भवदीय

उप वन संरक्षक, हनुमानगढ।

विषयः भारतमाला परियोजना (लौट–4/पैकेज–5) के अन्तर्गत इकॉनोमिक कॉरिडोर अमृतसर–कांडला परियोजना के राष्ट्रीय राजमार्ग संख्या 754K के संगरिया (जिला हनुमानगढ़) से रासिसर (जिला बीकानेर) खण्ड तक छः लेन का बनाने आदि कार्य के अन्तर्गतः डिमाण्ड राशि जमा करवाने के संबंध में (Forest Proposal No. FP/RJ/ROAD/37034/2019)।

संदर्भः आपका पत्र क्रमांक 13957 दिनांक 30.09.2020।

महोदय,

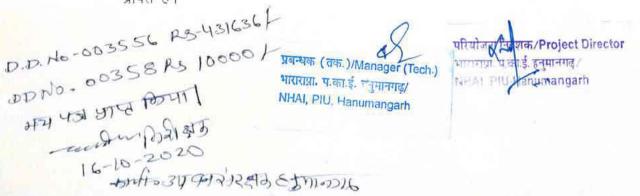
उपरोक्त विषयान्तर्गत संदर्भित पत्र के क्रम में सर्वे डिमोर्केशन व स्थायी 4 पीलर निर्माण हेतु राशि रु 10,000 / – जरिये HDFC\Bank, Demand Draft No 003558 दिनांक 15.10.2020 (Deputy conservator of forest, Hanumangarh) तथा पेड़ों के पातन की राशि रुपये 4,31,636 / – जरिये HDFC Bank, Demand Draft No 003556 दिनांक 14.10.2020 (Deputy conservator of forest DOD Suratgarh) इस पत्र के साथ संलग्न है।

सूचनार्थ व आवश्यक कार्यवाही हेतु प्रेषित है।

संलग्नः 2 Nos Original DD.

# प्रतिलिपि निम्न को सूचनार्थ प्रेषित है:--

- [1] मुख्य महाप्रबन्धक (तक) एवं क्षेत्रीय अधिकारी, भाराराप्रा क्षेत्रीय कार्यालय जयपुर 1
- [2] अति. प्रधान गुख्य वन संरक्षक, वन सुरक्षा एवं नोडल अधिकारी, एफ.सी.ए. राजस्थान जयपुर।
- [3] संभागीय गुख्य वन संरक्षक, बीकानेर।
- [4] उप वन संरक्षक, विभागीय कार्य मण्डल सूरतगढ को सूचनार्थ व आवश्यक कार्यवही हेतु प्रेषित है।



मुख्यालय : जी-5 एवं 6, सेक्टर- 10, द्वारका, नई दिल्ली - 110075 : Corporate Office: G-5 & 6, Sector-10, Dwarka, New Delhi-110075 - Web: www.nhai.com

भारतीय राष्ट्रीय राजमार्ग प्राधिकरण ( सङ्गळ परिवहुन और राजमार्ग मंत्रालय, भारत मारकार )

National Highways Authority of India Ministry of Road Transport & Highwaye, Govt. Of India) ver, add the, weithe flich gifter tilter, granting ofterne. And the Segret Implementation Unit, Hammangath PL, Chart Road, Near City Police Sation, Internationfurth American, 203512 Menthesis acceleration proof, and the

Trum / Phone : 01552-260369 \$-they E-must plubacumangarided at org pluhanuman@pnall.com



भारतमाला public of the second 2-11 ar 09, 10, 2020

> तुव वन संरक्षत. Shipipites |

(तक.)/Manager (Tech.)

भाराराप्रा. प.का.ई. ह'नुमानगढ़/

NHAI, PIU, Hanumangarh

MCCU21/18021/1/2018/Foront(AI/SR)/1334

प्रबन्धक

क्षेत्वानेए) खपड हावा छः लेन का बनाने आदि कार्य के अन्तर्गतः दिगाण्ड राशि जमा करवाने के परियोजना के राष्ट्रीय संख्यागर्ग संख्या 754K के संगरिया (जिला हनुगानगढ़) से रासिसर (जिला भारतमासा परियोजना (लौट-4/पेकेज-5) के अन्तर्गत इकॉनोमिक कॉरिकेर अम्ततसर-कांडला Hau H (Forest Proposal No. FP/RJ/ROAD/37034/2019) Buzz

आपका पत्र क्रमांक 8040 दिनांक 29.09.2020 teres.

महोदय

उपरोक्त विषयान्तर्गत संदर्गित पत्र के क्रम में 212 बाधित पेझे को कटवाने का दिमागीय मूल्य सांहे रूपये 2,93,639/- जरिये HDFC Bank, Demand Draft No 013428 दिनांक 09.10.2020 तथा पीलर निम्मेण साथि रूपये 2,67,500/-जरिये HDFC Bank, Demand Draft No 013427 दिनॉफ 09.10.2020 इस यत्र के साथ संलग्न 81

सूचनार्थ व आवश्यक कार्यवाही हेतु प्रेषित है।

HERE 2 Nos Original DD.

परियोजुली निदेशक

# प्रतितिति निम्न को सूचनार्थ प्रेषित हैं--

- मुख्य महाप्रबनाक (तक) एव क्षेत्रीय अधिकारी, भाराराप्रा क्षेत्रीय कार्यालय जयपुर
- अति. प्रधान मुख्य वन संरक्षक, वन सुरक्षा एवं नोडल अधिकारी, एफ.सी.ए. राजस्थान EZ
  - जायमुर ।
- मुख्या वन संरक्षक, वीकानेर। Riverstra 3

01. 11/11/15 mg trikitt is his historia - R.H. ) THERE . supplied apply

quanting and a up of statest - 10, attent, we ferren - 110075;

परियोजना निदे हनुमानगढ् भारासाझा, प.का

roject Director NHAI, PIU-Hanumangarh



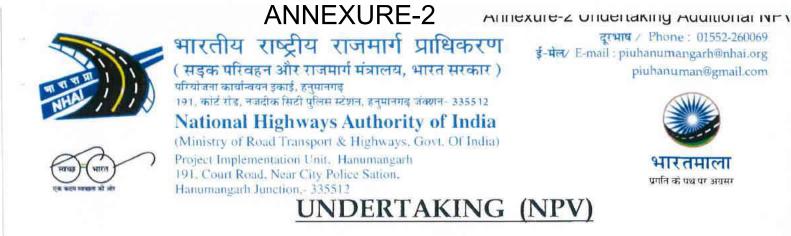
प्रबन्धक (तक.)/Manager (Tech.) भाराराप्रा. प.का.ई. हर्नुमानगढ़/ NHAI, PIU, Hanumangarh

परियोजना निवेशव Project Director SILVINI I न्यानगढ़/ NHAL 1311



प्रबन्धक (तक.)/Manager (Tech.) भाराराग्रा. प.का.ई. इनुमानगढ़/ NHAI, PIU. Hanumangarh

oject Director The fair F ार्यन्त्र / inn Jach No.4



We/I General Manager (Tech) & Project Director National Highway Authority of India PIU Hanumangarh are/am willing to pay the Net Present Value (NPV) for the 63.6807 ha. of Forest Land to be diverted for the said non forestry purpose as per the Hon. Supreme Court's order.

The Revision of rate of NPV is under consideration of the expert committee appointed by the Hon. Supreme Court. Therefore the user agency mentioned above also undertakes to pay difference if any in case of upward revision of the NPV.

Place- Hanumangarh

Date-03.11.2020

ofect Director

General Manager (Tech) & Project Director National Highway Authority of India

ject Director परियोजना नि भाराराषा. प.क. NHAI, PIU-Hanum hgarh

er.

प्रवन्धक (तक.)/Manager (Tech.) भाराराप्रा, प.का.ई. तनुमानसढ्/ NHAI, PIU. Hanumangarh

प्रबन्धक (तक.)/Manager (Tech.) भाराराप्राः पःकाःईः त'नुमानगढ़/ NHAI, PIU, Hanumangarh

# Annexure-3 Environment Clearance

# F.No. 10-53/2018-IA.III Government of India Ministry of Environment, Forest and Climate Change (Impact Assessment Division)

Indira Paryavaran Bhawan, Jor Bagh Road, Ali Ganj New Delhi - 110 003

Dated: 18<sup>th</sup> April, 2019

To

The General Manager (Environment-II) National Highways Authority of India Ministry of Road Transport and Highways G-5 & 6, Sector-10, Dwarka New Delhi - 110 075

Sub: Construction of 6-lane expressway of length 249.195 Km from chainage 3.305 km near 3SBN village, district Kota, Rajasthan to chainage 252.500 near Rasiser village, Bikaner district, Rajasthan under Bharatmala Pariyojana by M/s National Highways Authority of India - Environmental Clearance regarding.

Sir,

This has reference to your letter no. 1013/1/2k/Env./603 dated 6<sup>th</sup> February, 2019 submitting the above proposal online to this Ministry on 6<sup>th</sup> February, 2019 and subsequent clarifications vide letter dated 14<sup>th</sup> February, 2019, 19<sup>th</sup> February, 2019, 29<sup>th</sup> January, 2019 and 4<sup>th</sup> April, 2019, for seeking of Environmental Clearance in term of the provisions of the Environment Impact Assessment (EIA) Notification, 2006 under the Environment (Protection) Act, 1986.

2. The above mentioned proposal was considered by the Expert Appraisal Committee (EAC) for Infrastructure, CRZ and other Miscellaneous projects, in its 208<sup>th</sup> meeting held on 19-20 February, 2019.

3. The project proponent along with the EIA consultant M/s Enviro Infra Solutions Private Limited, Ghaziabad, made a presentation and provided the following information before the Committee:

- (i) The proposal involves the construction of a new 4/6 lane expressway connecting Haryana-Rajasthan Border to Rasiser in Bikaner district, Rajasthan. The proposed alignment is a 249.195 km stretch which lies in North-West region of Rajasthan. The alignment starts from chainage 3.305 km near 3SBN village, district Kota, Rajasthan and terminates on National Highway - 62 at chainage 252.500 near Rasiser village, Bikaner district, Rajasthan.
- (ii) Land use of the site and around the site up to 10 km radius: The prominent Land use pattern on 10 km on either side of the project road is

Proposal no.: IA/RJ/NCP/94430/2018

Page 1 of 10

RK.

प्रबन्धक (तक.)/Manager (Tech.) भाराराप्रा. प.का.ई. इनुमानगढ/ NHAI, PIU, Hanumangarh

परियोहन के Moreject Director भारताया यह र ह NHAL PU and unangath predominately agriculture followed by fallow, wastelands, forest and few habitations.

- (iii) Land Acquisition and Proposed RoW: The land acquisition for the proposed alignment is approximately 1954 ha, out of which 72.8626 ha is forest land. The proposed RoW of the project is 70 m.
- (iv) Water bodies, diversion if any: Total 5 canals, 1 river, 9 drains, 10 Nalahs, 1 dry distributary and 5 ponds will be impacted due to the proposed highway.
- (v) Waste Management:
  - (a) Water requirement, source, status of clearance: The peak water requirement is 16,000 KLD during construction stage and will be extracted from local surface water resources i.e. from nearby canals after getting necessary permission from concerned authority. The work will be executed through contractor and will be furnished at EC compliance stage.
  - (b) Waste water quantity, treatment capacity, detail: 82 KLD Waste water shall be generated and shall be disposed through soak pits.
  - (c) Recycling / reuse of treated water and disposal: Waste water shall be disposed through soak pits.
  - (d) Solid Waste Management: 600 kg/day (approx.) during construction phase and 75 kg/day (approx.) during operation phase. Bio degradable waste shall be disposed through bio composting and other waste through landfill site.
  - (e) Hazardous Waste Management: The hazardous waste generated during construction period will be disposed off as per applicable rule.
- (vi) **Tree cutting, types, numbers, girth size etc.**: The alignment will involve cutting of around 5200 trees.
- (vii) Rehabilitation involved if any: The Project requires approx. 1716.65 ha of land. Total 122 structures are coming in the proposed RoW. The land will be acquired as per procedure laid down in RFCT LARR Act, 2013.
- (viii) Whether the project is in Critically Polluted area: No.
- (ix) If the project involves diversion of forest land, extend of the forest land: Total 72.8626 ha of forest land is proposed for diversion, considering ROW 70m. The proposal for forest clearance has been submitted online vide Proposal No: FP/RJ/Road/37034/2018 dated 19.01.2019.
- (x) Waste water generation, treatment and disposal: Not Applicable.
- (xi) **Rain Water Harvesting:** Rainwater harvesting structures shall be provided near the disposal point of the side drains as prescribed by CGWB guidelines.
- (xii) National Park/ Wild Life Sanctuary in 10 km radius area and Eco-Sensitive Zone in 10 km radius area: The proposed alignment does not pass through any Wildlife Sanctuary/National Park and its eco sensitive zone. As per information provided by APCCF and Chief Wildlife Warden, Rajasthan, Jorbeer Conservation Reserve is located within the 10 Km radius of the proposed alignment and covers approximately 25 Km length of the proposed alignment.

Proposal no.: IA/RJ/NCP/94430/2018

प्रबन्धक (तक Manager (Tech.) भाराराप्रा. प.का.ई. हर्नुमानगढ/ NHAI, PIU, Hanumangarh

Page 2 of 10

परियोजना डावेशक/Project Director भाराराणा. प.का. के हनुपानगढ़/ NHAL PIU-Hanumangarh

(xiii) Investment/Cost of the project: INR. 4020 Crores.

## (xiv) Benefits of the project:-

- The proposed project would act as the prime artery for the economic flow to this region.
- Enhanced connectivity between rural & urban population which will benefit the all sections of the society like general population, small-medium-large scale industries, farmers, businessmen etc.
- Improved access to higher education facilities & modern health facilities.
- Strengthening of both rural & urban economies which in turn will improve economic scenario of the state and country.
- Faster transportation will strengthen tourist development in the area.
- Improved road connectivity helps in better implementation and management of government schemes.
- With improvement in economy, more generation of employment opportunities.
- (xv) Employment potential: During the construction of the road project around 1200 persons would be employed temporarily for a period of 2 years. However due to construction of toll plazas, approx. 150 persons will be employed on permanent basis. Preference will be given to local people for employment.
- (xvi) ToR Details: The ToR for the project was granted vide letter No.10-53/2018-IA.III dated 12<sup>th</sup> September, 2018.
- (xvii) Public Hearing: Public Hearing was conducted at:
  - 21<sup>st</sup> January 2019 at Collector Office, Hanumangarh.
  - 25<sup>th</sup> January 2019 at Atal Seva Kendra Gram Panchayat Thethar, Tehsil Suratgarh, District Sri Ganganagar.
  - 31<sup>st</sup> January 2019 at Collector Office Auditorium, Bikaner.

Major issues raised during the public hearing and response of project proponent are:

S No	Issues raised	Response of PP
1	Give compensation as per rate of Haryana – Punjab and not as per DLC rate or four times the rate of market. Give compensation of remaining land which is left over after acquired land	Land acquisition proceedings and compensation amount will be given as per provisions of Land Acquisition Act 2013
2	Land is divided into pieces due to land acquisition and as result of which irrigation facilities and movement across the remaining land will be affected.	Suitable and proper arrangements will be made for the affected irrigation and movement facilities due to this proposed road project.
3	How sand will be picked up during road construction?	During road construction, sand will be tested at fixed places and after taking permission from concerned authority / officer, sand will be picked up.
4	Plantation being done on both sides of road should include Kejri trees and not	As per Green belt project, Safeda trees are not planted on both sides of

nek

Proposal no.: IA/RJ/NCP/94430/2018

प्रबन्धक (तक.)/Manager (Tech.) भाराराप्रा. प.का.ई. ह'नुमानगढ़/ NHAI, PIU. Hanumangarh परियोजना निदेशक Project Director भारागाण, प.का.ई इनुपानगढ़/ NHAL PIU-Hanumangarh

Page 3 of 10

S No	Issues raised	Response of PP
	Safeda trees so that land is not harmed.	the road.
5	Tree cutting should be minimum and misuse of well water should not be done in the construction of road.	

(xviii) If any court case pending for violation of the environmental laws: No.

4. The EAC, in its 208<sup>th</sup> meeting held on 19-20 February, 2019, has recommended the project for grant of Environmental Clearance for the development of the said project, subject to compliance of all generic conditions applicable for such projects, and the additional conditions as mentioned below. As per recommendations of the EAC, the Ministry of Environment, Forest and Climate Change hereby accords Environmental Clearance to the project 'Construction of 6-lane expressway from chainage 3.600 km near 3SBN village, district Kota, Rajasthan to chainage 252.500 near Rasiser village, Bikaner district, Rajasthan under Bharatmala Pariyojana by M/s National Highways Authority of India', under the provisions of the EIA Notification, 2006 and subsequent amendments/circulars issued thereon, and subject to the specific and general conditions as under:

## **PART A - SPECIFIC CONDITIONS**

- (i) This Environmental Clearance is subject to outcome of court cases pending against the project proponent at Hon'ble Supreme Court of India / High Court / other courts, if any.
- (ii) The recommendations of Cumulative Impact Assessment studies shall be implemented under intimation to the Ministry and its Regional Office concerned.
- (iii) The alignment passes from a distance of 8km from Badopal Lake, i.e., Important Bird Area (IBA). Biodiversity conservation plan should be prepared with sufficient fund provision to implement the recommendations in consultation with State Forest Department.
- (iv) Waste water to be treated and not to be diverted to the soak pits as the ground water table is shallow and at places there are possibilities of ground water contamination.
- (v) Approval/permission of concerned authority shall be obtained before drawing water from the irrigation canal. State Pollution Control Board (SPCB) concerned shall not issue Consent to operate (CTO) till the project proponent obtains such permission.
- (vi) The proponent shall obtain permission from the competent authorities for tree cutting along the proposed alignment.
- (vii) A comprehensive plan for afforestation including plantation of minimum

Proposal no.: IA/RJ/NCP/94430/2018

परियोजना निदेशके/Project Director भाराराण्रा, प्राकार्ड, हनुमानगढु/ NHAI, PIU-Hanumangarh

प्रबन्धक (तक.)/Manager (Tech.) भाराराप्रा. प.का.ई. हनुमानगढ़/ NHAI, PIU, Hanumangarh Page 4 of 10

three times of the number of trees required to be cut, by native species, be provided. The IRC Guidelines on Landscaping and Tree Plantation (2009) shall be strictly adhered while carrying out afforestation/plantation for this project.

- (viii) The RoW shall not exceed 70m at any point of the proposed 8-lane alignment, except for the junction improvement at the intersections of the other roads.
- (ix) Fund provisions of Rs. 20.10 Crores (@ 0.5% of the total project cost of Rs. 4020 Crore) shall be provided for Corporate Environment Responsibility (CER) as per the Ministry's O.M. No. 22-65/2017-IA.III dated 1<sup>st</sup> May, 2018. The expenditure details, as per the plan, shall be submitted to the concerned Regional Office of the Ministry.
- (x) The proposal involves diversion of 72.8626 ha of forest land, for which the proponent shall obtain the Forest Clearance as required under the forest (Conservation) Act, 1980. Project proponent shall submit an undertaking that work on non-forestry land may only be executed upto such point (to be selected by the user agency) on either side of forest land if it is explicitly certified by the user agency that in case approval under the Forest (Conservation) Act, 1980, for diversion of forest land is declined, it is technically feasible to execute the project along an alternate alignment without involving diversion of forest land. Details of all such stretches along with alternate alignment identified to bypass the forest land should be explicitly provided in the proposal seeking approval under the Forest (Conservation) Act, 1980 and the EIA Notification, 2006.
- (xi) Commencement of work in non-forest land will not confer any right on the user agency with regard to grant of approval under the Forest (Conservation) Act, 1980.

# PART - B: GENERAL CONDITIONS

- Responsibility for implementation of EC conditions rests with the project proponent only.
- (ii) The EC will be subject to outcome of ongoing legal proceedings in the court of law, if any.
- (iii) Cut and fill works shall be carried out strictly in accordance with the design drawings proposed at the time of appraisal of the project.
- (iv) The project proponent shall obtain necessary permission from the owning agencies of water bodies/temple/tanks etc., as applicable, before execution of works.
- (v) The project proponent shall obtain necessary permission from the concerned State(s) Irrigation Department(s) before drawing water from the river sources for the purpose of the proposed construction activity.

PEK

de 10

/22

Proposal no.: IA/RJ/NCP/94430/2018

प्रबन्धक (तक.)/Manager (Tech.) भाराराप्रा. प.का.ई. हेनुमानगढ़/ NHAI, PIU. Hanumangarh Page 5 of 10

परियोजना निरोशक/Project Director भारासारा घ कर ई जनुमानगढ़/ NHAL PIU-Honumangarh

- (vi) Blasting shall be carried out during fixed hours (preferably during mid-day) or as permitted by the concerned authority. The timing shall be made known to all the people within 1000 m (200 m for pre-splitting) from the blasting site in all directions.
- (vii) The fly ash shall be used for the proposed project to comply with the Fly Ash Notification, 1999, as amended.
- (viii) Rehabilitation of project affected families (PAFs) and payment of compensation to PAFs shall be carried out as per the extant policy of the Central/State Government, as provided under the law. All the Indian Road Congress (IRC) guidelines wherever applicable may be followed.
- (ix) All entry/exit/access points on this highway shall be appropriately designed and preferably frozen to avoid traffic congestion and pollution.
- (x) Rain water harvesting including oil and grease trap shall be provided. Water harvesting structures shall be located at every 500 m along the road. Vertical drain type rainwater harvesting structures shall be set up to minimize surface runoff losses of rainwater.
- (xi) All the recommendations of the EMP shall be complied in both letter and spirit. All the mitigation measures submitted in the EIA report shall be prepared in a matrix format and the compliance for each mitigation plan shall be submitted to MoEF&CC.
- (xii) Green belt development shall be undertaken as suggested in EMP.
- (xiii) Sidewalk shall be provided along the bridges.
- (xiv) The seismic nature of the area shall be taken into account while designing the project.
- (xv) IRC guidelines shall be followed for widening & up-gradation of road.
- (xvi) The drain shall be at least 1 m away from the toe of the embankment of the road adopting IRC guidelines.
- (xvii) Longitudinal drains shall be provided all along the project road to ensure proper drainage of the area. In addition, adequate number of under passes and culverts to act as cross drainage structures shall also be provided.
- (xviii) The solid waste generated shall be used for rehabilitating the borrow areas.
- (xix) For providing safety to the crossing animals and avoid road accidents speed breakers/rumbled strips shall be constructed at the identified locations of the animal movements. Enough hoardings and signages shall also be put up for the public and vehicles convenience.
- (xx) Necessary clearance/approval shall be obtained for extraction of sand from the rivers.
- (xxi) The embankments/slopes and the slopes left after cutting shall be provided with vegetative growth to avoid soil erosion.

REC

Proposal no.: IA/RJ/NCP/94430/2018

प्रबन्धक (तक.)/Manager (Tech.)

Page 6 of 10

परियोजना निदेशक Project Director भारागणा, च.कः 🗄 हन्मानगढ्/ NHAI, PlU-Hanumangarh

भाराराप्रा. प.का.ई. हनुमानगढ़/ NHAI, PIU. Hanumangarh

- (xxii) The hot mix plant shall be located at least 500 m away from habitation and on the barren land to avoid its adverse impact on the human population.
- (xxiii) For road safety, IRC guidelines in respect of road signages, service roads, bus bays, inter-sections, pedestrian crossings, etc. shall be strictly adhered to.
- (xxiv) The responses/commitments made to the issues raised during public hearing shall be complied in both letter and spirit. A hard copy of the action taken shall be submitted to the MoEF&CC and also to its concerned Regional Office.
- (xxv) Beside fulfilling obligations under Corporate Social Responsibilities as per Company's Act, 2013, the proponent has to adhere to the followings Corporate Environment Responsibilities:
  - (a) The Company shall have a well laid down Environment Policy approved by the Board of Directors.
  - (b) The Environment Policy shall prescribe for standard operating process/ procedures to bring into focus any infringements/ deviation/violation of the environmental or forest norms/ conditions.
  - (c) The hierarchical system or Administrative Order of the company to deal with environmental issues and for ensuring compliance with the environmental clearance conditions shall be furnished.
  - (d) To have proper checks and balances, the company shall have a well laid down system of reporting of non-compliances/ violations of environmental norms to the Board of Directors of the company and/or shareholders or stakeholders at large.
- (xxvi) Appropriate measures must be taken while undertaking digging activities to avoid any likely degradation of water quality.
- (xxvii) Borrow sites for each quarry sites for road construction material and dump sites must be identified keeping in view the following:
  - (a) No excavation or dumping on private property is carried out without written consent of the owner.
  - (b) No excavation or dumping shall be allowed on wetlands, forest areas or other ecologically valuable or sensitive locations.
  - (c) Excavation work shall be done in close consultation with the Soil Conservation and Watershed Development Agencies working in the area, and
  - (d) Construction spoils including bituminous material and other hazardous materials must not be allowed to contaminate water courses and the dump sites for such materials must be secured so that they shall not leach into the ground water.
- (xxviii) As per MoEF&CC's circular no. J-11013/41/2006-IA.II (I) dated 22<sup>nd</sup> September, 2008, provision shall be made for supply of kerosene or cooking gas and pressure cooker to the labourers, mobile toilets, mobile STP, safe

Proposal no.: IA/RJ/NCP/94430/2018

Page 7 of 10

परियोजना निदेशक/Project Director भारामाग्रा, पान्नाई, हनुमानगढ/ NHAL PIU-Hanumangarh

प्रबन्धक (तक.)/Manager (Tech.) भाराराप्रा, प.का.ई. हनुमानगढ़/ NHAI, PIU, Hanumangarh drinking water, medical health care, Crèche and temporary structures for living during construction phase.

- (xxix) Adequate precautions shall be taken during transportation of the construction material so that it does not affect the environment adversely.
- (xxx) Borrow pits and other scars created during the road construction shall be properly levelled and treated.
- (xxxi) The project proponent will set up separate environmental management cell for effective implementation of the stipulated environmental safeguards under the supervision of a Senior Executive.
- (xxxii) Full support shall be extended to the officers of this MoEF&CC and its Regional Office by the project proponent during inspection of the project for monitoring purposes by furnishing full details and action plan including action taken reports in respect of mitigation measures and other environmental protection activities.
- (xxxiii) MoEF&CC or any other competent authority may stipulate any additional conditions or modify the existing ones, if necessary in the interest of environment and the same shall be complied with.
- (xxxiv) In the event of a change in project profile or change in the implementation agency, a fresh reference shall be made to the MoEF&CC.
- (xxxv) The project proponents shall inform the Regional Office concerned as well as the MoEF&CC, the date of financial closure and final approval of the project by the concerned authorities and the date of start of land development work.
- (xxxvi) The funds earmarked for environmental protection measures shall be kept in separate account and shall not be diverted for other purpose. Year-wise expenditure shall be reported to MoEF&CC and its concerned Regional Office.

5. In addition to above mentioned conditions following general guidelines are to be adhered:

- (i) The above stipulations would be enforced among others under the provisions of Water (Prevention and Control of Pollution) Act, 1974, the Air (Prevention and control of Pollution) act 1981, the Environment (Protection) Act, 1986, the Public Liability (Insurance) Act, 1991, EIA Notification, 2006 and its subsequent amendments. All other statutory clearances such as the approvals for storage of diesel from Chief Controller of Explosives, Fire Department, Civil Aviation Department, the Forest Conservation Act, 1980 and the Wildlife (Protection) Act, 1972 etc. shall be obtained, as applicable by project proponents from the respective competent authorities.
- (ii) Officials from the Regional Office of the Ministry who would be monitoring the implementation of environmental safeguards should be given full cooperation, facilities and documents/data by the project proponents during their inspection.

Proposal no.: IA/RJ/NCP/94430/2018

प्रबन्धक (तक.)/Manager (Tech.)

भाराराप्रा. प.का.ई. हनुमानगढ़/ NHAI, PIU, Hanumangarh Page 8 of 10

परियोजना निदेशक/Project Director भारागाग्रा, य.का.ई. हनुमानगढ्/ NHAI, PIU Hanumangarh

A complete set of all the documents submitted to MoEF&CC should also be forwarded to its concerned Regional Office.

- (iii) In case of any change(s) in the scope, the project would require a fresh appraisal by the MoEF&CC.
- (iv) The project proponent shall advertise in at least two local Newspapers widely circulated in the region, one of which shall be in the vernacular language informing that the project has been accorded Environmental Clearance and copies of clearance letters are available with the State Pollution Control Board and may also be seen on the website of the Ministry of Environment, Forest and Climate Change at http://www.envfor.nic.in. The advertisement shall be made within Seven days from the date of receipt of the Clearance letter and a copy of the same shall be forwarded to the concerned Regional office of the MOEF&CC.
- (v) A copy of the clearance letter shall be sent by the proponent to concerned Panchayat, Zila Parishad/Municipal Corporation, Urban Local Body and the Local NGO, if any, from whom suggestions/ representations, if any, were received while processing the proposal. The clearance letter shall also be put on the website of the company by the proponent.
- (vi) A copy of the environmental clearance letter shall also be displayed on the website of the concerned State Pollution Control Board. The EC letter shall also be displayed at the Regional Office, District Industries centre and Collector's Office/Tehsildar's office for 30 days.
- (vii) The proponent shall upload the status of compliance of the stipulated EC conditions, including results of monitored data on their website and shall update the same periodically. It shall simultaneously be sent to the Regional Office of the Ministry, the respective Zonal Offices of CPCB and the SPCB. The criteria pollutant levels namely; PM<sub>10</sub>, PM<sub>2.5</sub>, SO<sub>2</sub>, NO<sub>2</sub> (ambient levels as well as stack emissions) or critical sectoral parameters, indicated for the project shall be monitored and displayed at a convenient location near the main gate of the company in the public domain.
- (viii) The project proponent shall also submit six monthly report on the status of the compliance of stipulated EC Conditions including results of monitored data (both in hard copies as well as by email) to the concerned Regional Offices of MoEF&CC/CPCB/SPCB.
- (ix) The environmental statement for each financial year ending 31<sup>st</sup> March in Form-V as is mandated to be submitted by the project proponent to the concerned State Pollution Control Board as prescribed under the Environment (Protection) Rules, 1986, as amended subsequently, shall also be put on the website of the company along with the status of compliance of EC conditions and shall also be sent to the respective Regional Offices of the Ministry/CPCB/SPCB by e-mail.

RC

uttalian Indona Project Director

Proposal no.: IA/RJ/NCP/94430/2018

प्रबन्धक (तक.)/Manager (Tech.) भाराराप्रा. प.का.ई. हर्नुमानगढ/ NHAI, PIU, Hanumangarh

Page 9 of 10

परियोजना निरंगवी/Project Directo भाराप्राया: प. का ई. इनुमानगढ़/ NHAL PHU-Fanumangarh

6. This clearance is subject to final order of the Hon'ble Supreme Court of India in the matter of Goa Foundation Vs Union of India in Writ Petition (Civil) No.460 of 2004 as may be applicable to this project.

7. Any appeal against this clearance shall lie with the National Green Tribunal, if preferred, within a period of 30 days as prescribed under Section 16 of the National Green Tribunal Act, 2010.

8. The Ministry reserves the right to add additional safeguard measures subsequently, if found necessary, and to take action including revoking of the environment clearance under the provisions of the Environmental (Protection) Act, 1986, to ensure effective implementation of the suggested safeguard measures in a time bound and satisfactory manner.

This issues with the approval of the Hon'ble MEF&CC.

8/4/2019

(Raghukumar Kodali) Director/Scientist-F

## Copy to:

- 1) The Secretary, Department of Environment, Government of Rajasthan, Jaipur.
- The APCCF (C), Ministry of Environment, Forest and Climate Change, Cental Zone (CZ) Regional Office, Kendriya Bhawan, 5<sup>th</sup> Floor, Sector-H, Aliganj, Lucknow – 226 020.
- The Chairman, Central Pollution Control Board, Parivesh Bhavan, CBD-cum-Office Complex, East Arjun Nagar, New Delhi-110 032.
- 4) The Member Secretary, Rajasthan Pollution Control Board, A-4, Jhalana Institutional Area, Jhalana Doongri, Jaipur, Rajasthan 302 004.
- 5) Monitoring Cell, MoEF&CC, Indira Paryavaran Bhavan, New Delhi.
- Guard File/Record File.
- 7) Notice Board.

परियोजना जिलेल क/Project Director

भारामधा, घ, झाई हन्मानगढ़

NHAL PIU-Hanumangerh

12019

(Raghukumar Kodali) Director/Scientist-F

प्रबन्धक (तक.)/Manager (Tech.) भाराराप्रा. प.का.ई. न्'नुमानगढु/ NHAI, PIU. Hanumangarh

Proposal no.: IA/RJ/NCP/94430/2018

Page 10 of 10

# F.No. 10-53/2018-IA.III

Government of India Ministry of Environment, Forest and Climate Change (Impact Assessment Division)

> Indira Paryavaran Bhawan, JorBagh Road, Ali Ganj New Delhi - 110 003

> > Dated: 16th May, 2019

To

The General Manager (Environment-II) National Highways Authority of India Ministry of Road Transport and Highways G-5 & 6, Sector-10, Dwarka New Delhi - 110 075

# CORRIGENDUM

Sub: Construction of 6-lane expressway of length 249.195 Km from chainage 3.305 km near 3SBN village, district Kota, Rajasthan to chainage 252.500 near Rasiser village, Bikaner district, Rajasthan under Bharatmala Pariyojana by M/s National Highways Authority of India - Environmental Clearance - Corrigendum - regarding.

Sir,

Please refer to this Ministry's Environmental Clearance letter No. 10-53/2018-IA.III dated 18<sup>th</sup> April, 2019, on the above mentioned subject. The said letter contains certain typographical errors for which factual corrections have been incorporated as stated in the following table:

S. No.	Para # / page # in EC letter	Original Text in the EC Letter	Shall be read as
1.	Sub. / 1	near 3SBN village, district Kota, Rajasthan	near 3SBN village, <u>Sangaria, district</u> <u>Hanumangarh</u> , Rajasthan
2.	3(i) / 1	3(i) / 1 near 3SBN village, district Kota, Rajasthan near 3SBN village, Sangaria, district Hanumangarh, Rajastha	

1

प्रबन्धक (तक.)/Manager (Tech.) भाराराप्रा. प.का.ई. हनुमानगढ़/ NHAI, PIU. Hanumangarh परियोजना निर्देशक / Project Director भाराराया. प्रकाई हनुपानगढ़ / NHAI, PIU-Hanumangarh

S. No.	Para # / page # in EC letter	Original Text in the EC Letter	Shall be read as	
3.	3(iii) / 2	The land acquisition for the proposed alignment is approximately 1954 ha	The land acquisition for the proposed alignment is approximately 1716.65 ha	
4.	4/4	chainage <u>3.600</u> km near 3SBN village, <u>district Kota</u> , Rajasthan	chainage <u>3.305</u> km near 3SBN village, <u>Sangaria, district</u> <u>Hanumangarh</u> , Rajasthan	

2. All other text including the conditions as stipulated in the letter No. 10-53/2018-IA.III dated 18<sup>th</sup> April, 2019, shall remain unchanged.

This issues with the approval of competent authority.

15/2019 (Raghukumar Kodali) Director/Scientist-F

Copy to:

- 1) The Secretary, Department of Environment, Government of Rajasthan, Jaipur.
- The APCCF (C), Ministry of Environment, Forest and Climate Change, Cental Zone (CZ) Regional Office, Kendriya Bhawan, 5<sup>th</sup> Floor, Sector-H, Aliganj, Lucknow – 226 020.
- 3) The Chairman, Central Pollution Control Board, Parivesh Bhavan, CBD-cum-Office Complex, East Arjun Nagar, New Delhi-110 032.
- 4) The Member Secretary, Rajasthan Pollution Control Board, A-4, Jhalana Institutional Area, Jhalana Doongri, Jaipur, Rajasthan 302 004.
- 5) Monitoring Cell, MoEF&CC, Indira Paryavaran Bhavan, New Delhi.
- 6) Guard File/Record File.

7) Notice Board.

प्रबन्धक (तक.)/Manager (Tech.) भाराराष्ट्रा. प.का.ई. हनुमानगढ़/ NHAI, PIU. Hanumangarh

(Raghukumar Kodali) Director/Scientist-F

परियोजना निदेशाक Project Director भाराराणा, प.का इ. इनुमानगढ़ NHAI, PIU-Hanumangarh 2

# Anneure-4 GAMRA NEV



भारतीय राष्ट्रीय राजमार्ग प्राधिकरण

( सड्क परिवहन और राजमार्ग मंत्रालय, भारत सरकार ) परियोजना कार्यान्वयन इकाई, हनुमानगढ 191, कोर्ट रोड, नजदीक सिटी पुलिस स्टेशन, हनुमानगढ़ जंक्शन- 335512

# National Highways Authority of India

(Ministry of Road Transport & Highways, Govt. Of India) Project Implementation Unit, Hanumangarh

191, Court Road, Near City Police Sation, Hanumangarh Junction,- 335512 भाराराप्रा/15021/1/2018/Forest(AJ/SR)/1335 दूरभाष / Phone : 01552-260069 ई-मेल/ E-mail : piuhanumangarh@nhai.org piuhanuman@gmail.com



दिनांक: 09.10.2020

उप वन संरक्षक,		उप वन संरक्षक		उप वन संरक्षक				
बीकानेज	बीकानेर ।		हनुमानगढ ।			श्रीगंगानगर		
विषय:	भारतमाला	परियोजना	(लौट—4 / पैकेज—5)	के	अन्तर्गत	डकॉनोमिक	कॉरिडोर	अमतसर–

वैषयः भारतमाला परियोजना (लौट—4 ⁄ पैकेज—5) के अन्तर्गत इकॉनोमिक कॉरिडोर अमृतसर—कांडला परियोजना के राष्ट्रीय राजमार्ग संख्या 754K के संगरिया (जिला हनुमानगढ़) से रासिसर (जिला बीकानेर) खण्ड तक छः लेन का बनाने आदि कार्य के अन्तर्गतः कैमपा राशि (Ad-HOC-CAMPA) जमा करवाने के संबंध में (Forest Proposal No. FP/RJ/ROAD/37034/2019)

- संदर्भः [1] कार्यालय उप वन संरक्षक बीकानेर का पत्र क्रमांक 6968 दिनांक 25.09.2020।
  - [2] कार्यालय उप वन संरक्षक हनुमानगढ का पत्र क्रमांक 13957 दिनांक 30.09.2020।
  - [3] कार्यालय उप नव संरक्षक श्रीगंगानगर का पत्र क्रमांक 8040 दिनांक 29.09.2020।
  - [4] भारत सरकार पर्यावरण एवं जलवायु परिवर्तन मंत्रालय, क्षेत्रीय कार्यालय लखनऊ का पत्र क्रमांक 854 दिनांक 02.09.2020 ।

महोदय,

उपरोक्त विषयान्तर्गत कार्यालय उप वन संरक्षक बीकानेर, हनुमानगढ व श्रीगंगानगर (संदर्भ–01 से 03) द्वारा निम्न राशि कैमपा में जमा करवाने बाबत् निवेदन किया गया था। निम्न विवरण अनुसार आप द्वारा चाही गई धनराशि कैमपा (Ad-HOC-CAMPA) फंड के सुसंगत खाते में जमा करवा दी गई है। अतः आपसे अनुरोध है कि कृपया शीघ्र कार्य करने की अनुगति जारी करने का कष्ट करें।

क्र.स.	उप वन संरक्षक	डिमाण्ड राशि विवरण	भाराराप्रा द्वारा जमा करवाई राशि का विवरण
1 बीकानेर		1,09,41,638.00	
3	aightix	1,75,12,379.00	CAMPA Account No: 150856137034433
2	2200202	6,84,140.00	Amount: 4,53,40,043/- UTR No: P282200000878430
2	हनुमानगढ	10,61,231.00	BANK: CANARA BANK
3	श्रीगंगानगर		Application No: 6137034433
3	Strictures	93,18,538.00	MoEF/SG File No: 8B/RAJ/06/25/2020
	कुल राशि	4,53,00,43.00	

उपरोक्त के अतिरिक्त उप वन संरक्षक बीकानेर के पत्र में वर्णित धनराशि (6,32,280 / − + 75,000 / −) उनके कार्यालय में डिमाण्ड ड्राफ्ट जरिये इस कार्यालय के पत्र क्रमांक 1325 दिनांक 07.10.2020 तथा उप वन संरक्षक श्रीगंगानगर के पत्र में वर्णित धनराशि (2,93,639 / − + 2,67,500 / −) उनके कार्यालय में डिमाण्ड ड्राफ्ट जरिये इस कार्यालय के पत्र क्रमांक 1334 दिनांक 09.10.2020 द्वारा जमा करवा दी गई है।

जप वन संरक्षक हनुमानगढ (4,31,636/− + 10,000/−) द्वारा चाही गई शेष राशि शीघ्र ही उनके कार्याल्य में जमा करवा दी जावेगी।

उपरोक्त सूचनार्थ व आगामी आवश्यक कार्यवाही हेतु प्रेषित है।

भवदीय परियोजना निदेशक

संलग्नः उपरोक्तानुसार।

प्रतिलिपि निम्न को सूचनार्थ प्रेषित है:-

[1] [2] प्रबन्धक (तक.)/Manager (Tech-) भाराराप्रा. प.का.ई. हनुमानगढ़/ NHAI, PIU, Hanumangarh

मुख्य महाप्रबन्धक (तक) एवं क्षेत्रीय अधिकारी, भाराराप्रा क्षेत्रीय कार्यालय जयपुर। अति. प्रधान गुख्य वन संरक्षक, वन सुरक्षा एवं नोडल अधिकारी, एफ.सी.ए. राजस्थान जयपुर। संभागीय मुख्य वन संरक्षक, बीकानेर। M/s Chaitanya Projects Consultancy Put Ltd.: For processory on ordination

M/s. Chaitanya Projects Consultancy Pvt. Ltd. : For necessary co-ordination.

परियोजना निदेशक Project Director

भाराराया. प.का.इ. - पानगढ़/ NHAI. PIU-Hanumangarh

# AGENCY COPY NEFT / RTGS CHALLAN for Ad-HOC CAMPA Date : 05-10-2020 Agency Name. NATIONAL HIGHWAYS AUTHORITY OF INDIA PIU HANUMANGA Application No. 6137034433 MoEF/SG File No. 8B/RAJ/06/25/2020 Location. RAJASTHAN

Location.	RAJASTHAN
Address.	191, Court Road Near City Police Station, Hanumanagrh JunctionHanumangarh
Amount(in Rs)	45340043/-

Amount in Words :Four Crore Fifty-Three Lakh Forty Thousand and Forty-Three Rupees Only

# NEFT/RTGS to be made as per following details;

Beneficiary Name:	<b>RAJASTHAN CAMPA</b>
IFSC Code:	CORP0000371
Pay to Account No.	150856137034433 Valid only for this challan amount.
Bank Name & Address:	Corporation Bank Lodhi Complex Branch, Block 11,CGO Complex, Phase I, Lodhi Road, New Delhi -110003

 This Challan is strictly to be used for making payment to CAMPA by NEFT/RTGS only

NHAI, PIU, Hanumangarh

### BANK COPY

NEFT / RTGS CHALLAN for Ad-HOC CAMPA

Date : 05-10-2020

Agency Name.	NATIONAL HIGHWAYS AUTHORITY OF INDIA PIU HANUMANGA
Application No.	6137034433
MoEF/SG File No.	8B/RAJ/06/25/2020
Location.	RAJASTHAN
Address:	191, Court Road Near City Police Station, Hanumanagrh Junction Hanumangarh
Amount(in Rs)	45340043/-

Amount in Words :Four Crore Fifty-Three Lakh Forty Thousand and Forty-Three Rupees Only

# NEFT/RTGS to be made as per following details;

Beneficiary Name:	RAJASTHAN CAMPA
IFSC Code:	CORP0000371
Pay to Account No.	150856137034433 Valid only for this challan amount.
Bank Name & Address:	Corporation Bank Lodhi Complex Branch, Block 11,CGO Complex, Phase I, Lodhi Road, New Delhi -110003

 This Challan is strictly to be used for making payment to CAMPA by NEFT/RTGS only

After making successful payment, User Agencies may send a line of confirmation through Email: helpdeskcampa@corpbank.co.in

Print Back परियोजना निर्मेणक oject Director Matana a bug barnes a प्रबन्धक (तक.)/Manager (Tech.) NHAL PHY Hammed Land भाराराप्रा. प.का.ई. हर्नुमानगढ़/

forestsclearance.nic.in/UserAccount/Neft\_ChallanCorp.aspx?pid=ROAD370342018433

Accounts	Funds Transler	Payments	Deposits	Loans	Request	Trade Fir	nance	Services C	ards	Welcome BHANV	UAR SING
13.03.32	III pull	pakanta	where had	4 care	- Million Co	tiot of	Sec.	ar an	··· ata	Handlaggesof	Mager
08-10-2020 15:05:51	08-10-2020	SWI	EEP-IN CREDI	T - 85982	256000001		2793		4,35,188.	00 5,000.00	
08-10-2020 15:05:51	08-10-2020		T Dr-P282200 OCIATES-UTE	The second of the	21 K AND G B-JPR VAISHALI		2793	4,35,188.0	Ö	-4,30,188.0	9
08-10-2020 15:05:51	08-10-2020		T Dr-P282200 OCIATES-UTIE		20-K AND G JPR VAISHALI		2793	4,45,246.0	D	5,000.00	
08-10-2020 15:05:51	08-10-2020	SWE	EP-IN CREDI	T - 85982	56000001		2793		4,45,246.0	0 4,50,246.00	
08-10-2020 15:05:50	08-10-2020		F Dr-P282200 HDFC000000		19-SADBHAV U	DAIPUR	2793	25,99,305.0	0	5,000.00	100
03 10 2020 15:05:50	08-19-2020	SWE	EP-IN CREDI	r - 85982	- 1. Q. L. C		2793		25,99,305,0	0 26,04,305.00	1
08-10-2020 15:05:50	08-10-2020		Dr-P282200 P0000371-3P		BO-RAJASTHAN	CAMPA-	2793	4.53.40.043.	00	5,000.00	1
08-10-2020 15:05:50	08-10-2020	SWE	EP-IN CREDIT	859825	56000001		2793		4,53,40,043	00 4,53,45,043.00	-
08-10-2020 15:05:49	08-10-2020	SVVE	EP-IN CREDIT	- 859025	66666661		27933		1.05.196.00	5,000.00	E.
08-10-2020 15:05:49	¢8-10-2020	18. FC VA151		Debit-279	3201000481 5	n	<i>cipo</i>	1,05,196.00		-1,00,196.00	
08-10-2020	- Contraction			L'ente	18 Same	1.53	22	1		2	

प्रबन्धक (तक.)/Manager (Tech.) भाराराप्रा. प.का.ई. हेनुमानगढ़/ NHAI, PIU, Hanumangarh

an nivelet have a support that is a

1 यरियोजन निर्वजन /Project Director भारागाज्ञ पाङ्ग हे इत्यासम्बर NHAL PIL - snuma igarh

1 F9/NJ, R04D/ 37034/2018 R0AD370342018433 6137034433	Andiration No (New) Date of IN-DRINC	Date of IN-DRINCIPLE Amount to be Pai	aid/Amount Paid (in Rs.)	in Rs.)		Payment Status	Payment Detail		Demand Letter
Construction of 4/6 lare road from Choutala in Sirsa distruct in the state of Hanyana to Raseer in Bilaner distruct in the state of Rajasthan from CH(-0.300) km to 252.500 km. This is a part of Amritaer to Andrel Express Way under		CA: PCA: Safety Zone: NIPY: Other Charges1 : Other Charges2 : Other Charges3 : Total :	17447895/-, 0/-, 27392148/-, 0/- 0/- 45340043/-	Addl CA : CAT : Addl PA : Other Charges :	***	Paid	Fund Demand Verified by Nodal Officer On Bank Name Hode of Payment Challan Generated On Transaction Date	105 Oct 2020 Corporation Bank INEFT(RTGS (Challan) 105 Oct 2020 108 Oct 2020	Demand Latter Generated Challan
Enterantiale rentrygate. Filth-MINOAD/35346120155 ROAD363462019963 6138346963 from Choudals In Sirea district in the state of Hanyana to Rasser in Bikmanr district in Restate of Rajasthan from CH-0.000 km the 250.583 km. CH-0.000 km the 250.583 km. CH-0.000 km the 250.583 km. CH-0.000 km the 250.583 km.	02 Oct 2019	CA: PCA: Safety Zone: MRV: Other Charges1 : Other Charges2 : Other Charges3 : Total :	4911%6-, 0/-, 0/- 0/- 0/- 0/- 0/-	Addl CA : CAT : Addl PA : Felling changes :	94339'- 147353/- 0 - 27804'-	Paid	Fund Demand Verified by Nodal Officer On Bank Name Node of Payment Challan Generated On Transaction Date	:07 Oct 2019 :Corporation Bank :Corporation Bank (Challan) :24 Oct 2019 :01 Nov 2019	Demand Letter Generated Oxillan

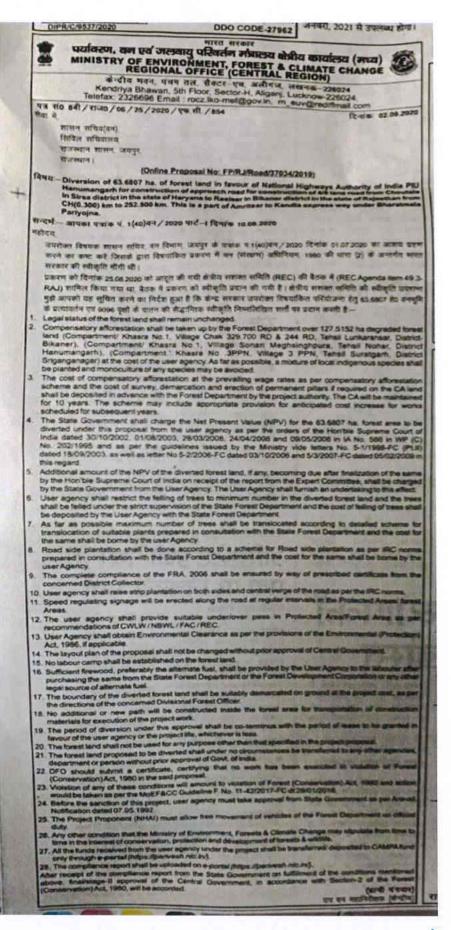
# Annexure - 5 Advertisements in 2 News Papers



Advertisement in Rajasthan Patrika Hindi 12.12.2020

प्रबन्धक (तक.)/Manager (Tech.) भाराराप्रा. प.का.ई. ह'नुमानगढ़/ NHAI, PIU, Hanumangarh

la परियोजना निदेशक /Project Director भाराराणा. प.क. गुपालाह NHAI, PILL Handmangarh



Advertisement in Rajasthan Patrika Hindi 12.12.2020

82 प्रबन्धक (तक.)/Manager (Tech.)

भाराराप्रा. प.का.ई. हेनुमानगढ़/ NHAI, PIU, Hanumangarh परियोजना निदेशाव / Project Director भाराराण्न. प.का.ई. रनुपानगढ / NHAI. PIU-Hanumangarh



Advertisement in Rajasthan Times Of India, Jaipur, 12.12.2020

प्रबन्धक (तक.)/Manager (Tech.) भाराराप्रा. प.का.ई. हनुमानगढ़/ NHAI, PIU, Hanumangarh

F/Project Director परियोजनाई भाराराप्रा. प.का (王) NHAI, PIU-Hanumangara

constitutions for states to rep-serr justices muchous and trackets.

vt buys 22% more paddy at MSP this season

Fieldly introducements at MSP is the regional khariff ensure has incremently at MSP is to 20 initiate to never new first fore across period last point. The first initiative of the the across period last point the first mathematic of next precumentent is far ther initiate access. The mapping of the precument is the charit is allowed access to an experiod starts from Objects of the second starts from any precument is a second to a start of the second transfer of the precument of the second starts from the mapping of the second starts of the second starts of the mapping of the second starts of the starts. A start is in a second start of the second starts of the starts of the second starts of the second starts of the starts. A start is in a second start of the second starts of the starts of the second starts of the second starts of the second starts. A start is in a start of the second starts of the second starts of the starts.

nd Billion. "About its 5 lobb far more barry barry been field ing KMS procentement operations with MSP values mere". It sold its a statement. This is for the first time ment has been coming out with the daily updates ad other crops procured at MSP. This is significant and the generations had been maturationing that pro-MSP will continue amid the organing protests by LESS: In st the three agriculture inets. So

# OSBI

TO STATE BANK OF INDIA SHAREHOLDERS OF UNCLAIMED DIVIDEND AND CONVERSION VSICAL SHARE HOLDING TO DEMAT FORM E TO GLAIM YOUR UNCLAIMED DIVIDEND, IF ANY In the County South Minis LAIRED DIVIDENCE IF ANY excellent of Environment with States Bank of Order Lass a anxiety of Environment County Institution Mark Bank Marks were SUR. Antitle data Mark 1, 2023. Developed to 4 of 7th and Sure 1, 2014 and 2014 and 1, 2014 and 1,

STE MEMATE YOUR PHEYSICAL SHARES TO AVOID RISK divergishment in seven mental CAAL SHARES TO ANOID RESK divergishment of form please convert yoar physical divergishment of form unmedicately at avoid risk in one of managements. SEEII has stop-lated that request for marker of same that not be processed unless the shares demail form with a Depository (NSD). / CDSJ: Please a physical shares to demail form by contacting a wroopart IDP immediately with officially void Rhow too VCI accommittants to IPAN this Aeduare Can Ici Vessport of Ici Draw you are analy to the contacting please in a figure value SBI share centrificate to your DP for a share solar SBI share centrificate to your DP for a share solar form.

# R KYC BATA TO RECEIVE ALL COMMUN

C data, armail of, address, anoble number and to y addressing faces, plotomation form (IdP) with Pandler Apric (ITA) where address is green be-ing shares is approximate and negovited to pol-in respective Depository Participant to provide interpreting contracts.

A RECEIVING SHARE CENTIFICATE OF FACE

Fig. 30<sup>1</sup> fact value shares into 10 onputy shares with the 21 2014, the Re. Urifice value shares it at the registered address as appearing in transformer and the statement of the po-wrong incomplete address, address not avias reminder by registered latters, 545 / ar further i reminder and is a seatable We research the hid share cartification of Rs. 10<sup>1</sup>. Not via the hid share cartification of Rs. 10<sup>1</sup>. Fact was reflecting documents to our RTA whose address and hidseng documents to our RTA whose address

Mornatius Form (IIIF) NY/CC thoseng proof of identity, address, photo of PAN Ced In Nate there certificate, if evaluation INFORMATION\_FORM FOR SUBMISSION TO

Vi can be downloaded from our website Mila/17616/21502/190120-Basic •

NJ, 205 - 206 Antoriusi Ca Dalhi - 110 083, 72590 71335-

For State Bark of India al Manager (Shares & Bo

Online application: January 11, to February 14, 2021 Date of Examination: 10: 00 AM, April 11, 2021 पर्यावरुग, तम एवं जारत्वायु परिवर्तन मंत्रालय कोत्रीय कम्प्रतित्व (मध्य) MINISTRY OF ENVIRONMENT, FOREST & CLIMATE CHANGE REGIONAL OFFICE (CENTRAL REGION) al-after diatha man wan die diere eie aufnus annen zu Kembris Brassen Sti Fran Sector H. Angen, Lucknow 2 Seefan 2006/06 Frank rocz Revendigger in an eurogenetit Double: 02.0 भाग मांग करीं, गाम्म् / 08 / 29 / 2020 / एम मी / 854 attant officient, signific officient transmission in Online Proposal No: FP/RJ/Road/37034/2019)

One - Diversion of 53.5407 has of forest lands in favour of National Highways Authority of India Pi Hammangarti for construction of approach road for construction of 6W lane road from Choutal In Sinsa district in the state of Haryans to Rasiser in Bikaner district in the state of Rajasthan from CH(4.300) km to 252.590 km. This is a part of Amritaar to Kandia express way under Bharatmat Performa.

सन्दर्भ - कापका पडांक प. १(४०)रन / २०२० पार्ट-। दिनाक १०.०६.२०२०

RATES

जम्मोना विभाग सामन समित का दिमाए, जयपुर के प्रपांत प्र.ांकामग्र/2020 दिवांक 01.07.2020 का सामय प्राप्त करने का करू करें जिसके द्वारा निषसातिना प्रकटण में दन (संसाण) अधिनियम, 1940 की घारा (2) के जनापीत जात सरकार की स्टीकृति कीती की ।

- exercise at standard where a scalar of control parameter, these and control (2) is scalar where a scalar of the standard scalar of the scalar

- Index (InCO2003), as well as well as wher No 5-2/2006-FC dated 03/10/2007 FC must memory on a mount of the NPV or the diversed forest tand, if any, becoming due after finalization of the S0/200.
   Additional amount of the NPV or the diversed forest tand, if any, becoming due after finalization of the snapped tander to the due of the snapped tander tander tangent of the SNA of the

 User approxy that have need particular count of the road at regular intervals in the Protected Area/ Area.
 The user approxy shall provide solitable underform: pass in Protected Area/Forest Area a recommendations of GWW/ NeWL/FAC//REC.
 User Agency shall not in Environmental Clearance as per the provide solitable for approximation of the Environmental (Prov Ar. 1960, dapproxim).
 The user approximation of GWW/ NeWL/FAC//REC.
 Subschart forward of GWW/ NeWL/FAC//REC.
 Subschart forward of GWW/ NeWL/FAC//REC.
 New Agency shall not in Environmental Clearance as per the provide of the Environmental (Prov Ar. 1960, dapproxim).
 New Agency shall be examinated on the forest tand.
 Subschart forward of Berlearby the alternation bail, shall be provide by the Liser Agency of the iso and purchasing the same from the State Forest Department of the Environment Comportation of an examination of the doctoorned Diversional Forest Defaultment of the Environment Comportation of comm materiae for execution of the provide their inter and be suitably damancated on ground at the proved content materiae for execution of the provide their inter the same best areas for transportation of comm materiae for execution of the provide that approved that the co-terminan with the prevent of alternation materiae for execution of the provide and the any perpase offset the state provide of the anse to be an execution of the user approval that areas on an executed in violation of commentations of the same approval that areas work has been executed in violation of commentations approxement (edvide alternation will alternation the state approval the Execution of the execution of any of these conditions will alternate the interval and the state approval the State Conservation (Act, 1960, commentation of any of these conditions will alternate the interval and the forest (Commensument) Act, 1960, and the date manufact of Act, 182,00,00,00,00,00, eventuent on fulfilment of the conditions mentions ment, in acceptance with Section-2 of the Fore (पानी मंगवार) उप का महानिरीक्षक (जेन्द्रीय)

....

Advertisement in Rajasthan Times Of India, Jaipur, 12.12.2020

प्रबन्धक (तक.)/Manager (Tech.) भाराराप्रा. प.का.ई. हेनुमानगढ़/ NHAI, PIU, Hanumangarh

dr परियोजना निरंशक Project Director भाराराण्या, प.का.ई र पालगढ़/ NHAI, PIU-Hanumangarh

# ANNEXURE - 7 FRA CERTIFICATE BIKANER

Annexure-I

# FORM-I

# (for linear projects)

## Government of Rajasthan

# Office of the District Collector, Bikaner

No. F.8-1() Revenue/Forest/Diversion/14/5937

Dated- 21-12-20

# TO WHOWSOEVER IT MAY CONCERN

In compliance of the Ministry of Environment and Forests (MoEF), Government of India's letter No. 11-9/98-FC (pt) dated 3<sup>rd</sup> August 2009 wherein the MoEF issued guidelines on submission of evidences for having initiated and completed the process of settlement of rights under the Scheduled Tribes and Other Traditional Forest Dwellers (Recognition of Forest Rights) Act, 2006 ('FRA' for short ) on the forest land proposed to be diverted for non-forest purposes read with MoEF's letter dated 5<sup>th</sup> February 2013 wherein MoEF issued certain relaxation in respect of linear projects, it is certified that 39.9826 hectares of forest land proposed to be diverted in favour of PD-PIU Hanumangarh, National Higways Authority of India for (Construction of 6/4-lane access controlled Greenfied highway from km (-) 00.300 to km. 252.500 (Total Length 252.800 Km) of Sangariya (near Chautala)-Rasisar (near Bikaner) section of NH-754K as a part of Amritsar-Jamnagar Economic Corridor in the State of Rajasthan on EPC mode under Bharatmala Pariyojana-Phase-I(Lot-4/Pkg-5). falls within jurisdiction of Lunkaransar and Bikaner tehsils District Bikaner.

It is further certified that:

- (a) The complete process for identification and settlement of rights under the FRA has been carried out for the entire 39.9826 hectares of forest area proposed for diversion. A copy of records of all consultations and meetings of the Forest Rights Committee(s), Sub-Division Level Committee(s) and the District Level Committee are enclosed as annexure A to annexure B
- (b) The diversion of forest land for facilities managed by the Government as required under section 3(2) of the FRA have been completed.
- (c) The proposal does not involve recognized rights of Primitive Tribal Groups and Preagricultural communities.

Encl; AS above

Namit Mehta) District Collector, Bikaner

No. F.8-1() Revenue/Forest/Diversion/14/ Copy forwarded to :

- 1. DFO (Territorial), Chhattargarh
- 2. DFO (Territorial), Bikaner
- 3. DFO (Stage-II), Bikaner

प्रबन्धक (तक.)/Manager (Tech.) भाराराप्रा. प.का.ई. तनुमानगढ़/ NHAI, PIU, Hanumangarh Dated-

यरियोजना निदेशक/Project Director भाराराप्रा. प.का.ई. हनुमानगढ़/ NHAI, PIU-Hanumangarh

Add. District Collector (Adm.), Bikaner

# FORM -1 (For Liner Projects) Government of Rajasthan

# Office Of The District Collector and District Magistrate Hanumangarh (Rajasthan)

No F 21()() NOC/Jud /2021/64/

Date 18/0/ /2021

# TO WHOMSOEVER IT MAY CONCERN

In compliance of the Ministry of Environment and Forests (MoEF), Government of India's letter No. 11-9/98-FC(pt.) dated 3<sup>rd</sup> August 2009 wherein the MoEF issued guidelines on submission of evidences for having initiated and completed the process of settlement of rights under the Scheduled Tribes and other Traditional Forest Dwellers (Recognition of Forest Rights) Act, 2006 ('FRA', for short) on the forest land proposed to be deverted for non-forest purposed read with MoEF's letter dated 5<sup>th</sup> February 2013 wherein MoEF issued certain relaxation in respect of linear projects, it is certified that 2 4229 hectares of forest land proposed to be diverted in favour of <u>PD- PIU</u> Hanumangarh, National Highways Authority of India for (Construction of 4/6 Lane Expressway From Chautala in Sirsa District in the State of Haryana to Rasiser in Bikaner District in the State of Rajasthan Under Bharatmala Pariyojana (LOT-4, PKG-5) It is further certified that :-

- (a) The complete process for identification and settlement of rights under the FRA has been carried out for the entire Sub Divisions: Hanumangarh- 1.5711 Ha. Sangaria- 0.1401 Ha. & Pilibanga- 0.7117 Ha.(Roundof 0.712) Total 2.4229 Hectares of forest area proposed for diversion. A copy of records of all consultations and meetings of the Forest Rights Committee (s), Gram Sabha (s), Sub Division Level Committee (s) and the District Level Committee are enclosed as annexure A, B & C
- (b) The diversion of forest land for facilities managed by the government as required under section 3(2) of the FRA have been completed and the Gram Sabhas have given their consent to it.
- (c) The proposal does not involve recognised rights of Primitive Tribal Groups and Pre-agricultural communities

Encl. As above

Collector & D Hanuman 18/01/2020

No F 21(H) NOC/Jud /2020/ 642 - 643

- 1. I.M. F. Hanumangarh
  - PD PIU Hanumangarh, National Highways Authority of India.





# FORM-II (for projects other than linear projects) Government of- <u>Rajasthan</u> Office of the District Collector <u>Sri Ganganagar</u> To WHOWSOEVER IT MAY CONCERN

S.No. 2585

Dated 22-01-2021

In compliance of the Ministry of Environment and Forests (MoEF), Government of india's letter No.11- 9/98-FC (pt.) dated 3rd August 2009 wherein the MoEF issued guidelines on submission of evidences for having initiated and completed the process of settlement of rights under the Scheduled Tribes and Other Traditional Forest Dwellers (Recognition of Forest Right) Act, 2006 ('FRA', for short) on the forest land proposed to be diverted for non-forest purposes, it is certified that 21.2752 hectare of forest land proposed to be diverted in favour of <u>Project Director, NHAI, PIU Hanumangarh reg.</u> (name of user agency) for <u>Bharat Mala Project of Sangriya (Near Chautala)-rajisar</u> (<u>Near Bikaner)section of NH-EPC mode under Bharatmala Pariyoina (PKG-01 to 09) at Gram Panchayat Thethar & Sardarpura kharta Teh, SURATGARH, Distt. Sri Ganganagar</u> (purpose for diversion of forest land) in <u>Sri Ganganagar</u> district falls within jurisdiction of Relative <u>Gram Punchayat (s) in SURATGARH</u> tehsils Distt. Sri Ganganagar.

It is further certified that :-

के

न्त

- (a) the complete process for identification and settlement of rights under the FRA has been carried out for the entire <u>21.2752</u> hectares of forest area proposed for diversion. A copy of records of all consultations and meetings of the Forest Rights Committee(s), Gram Sabha(s), Sub-Division Level Committee(s) and the District Level Committee are enclosed as Annexure-I to
   Annexure-II
- (b) the proposal for such diversion (with full details of the project and its implications, in vernacular/ local language) have been placed before each concerned Gram Sabha of forest-dwellers, who eligible under the FRA;
- (c) the each of concerned Gram Sabha(s), has certified that all formalities/processes under the FRA have been carried out, and that they have given their consent to the proposed diversion and the compensation and ameliorative measures, if any, having understood the purpose and details of proposed diversion. A copy of certificate issued by the gram sabha of <u>Gram Panchayat</u> (s) is enclosed as annexure –II.
- (d) the discussion and decisions on such proposals had taken pace only when there was a quorum of minimum 50% of the members of. <u>Gram Sabha</u> present;
- (e) the diversion of forest land for facilities managed by the Government as required under section
   3 (2) of the FRA have been completed and the Gram Sabhas have given their consent to it;
- (f) The Purposed does not involve recognised rights of Primitive Tribal Groups' and Pre-Agricultural Communities.

Ends.: As above.

(Ashutosh Ojha) Dist. Forest Officer, Sri Ganganagar

(Mahaveer Prasad Varma) District Collector, Sri Ganganagar

## ARAVALLI

# Annexure - 8

## MINISTRY OF ENVIRONMENT & FORESTS

# NOTIFICATION

# New Delhi, the 7th May 1992

(Under Section 3(1) and 3(2) (v) of the Environment Protection) Act, 1986 and rule 5 (3) (d) of the Environment (Protection) Rules, 1986 restricting certain activities in specified area of Aravalli Range, which are causing Environmental Degradation in the Region.

S.O. 319 (E) - Whereas a Notification under section 3 (1) and section 3 (2) (v) of the Environment (Protection) Act, 1986 (29 of 1986) inviting objections against restricting certain activities in specified area of Aravalli Range which are causing Environmental Degradation in the Region was published in the Gazette of India, Part II-Section 3 Sub-section (ii) vide S. O. 25 (E) dated 9<sup>th</sup> January, 1992;

And whereas all objections received have been duly considered by the Central Government;

Now, therefore, in exercise of the powers conferred by sub-section (1) and clause (v) of sub-section (2), of section 3 of the Environment (Protection) Act, 1986 (29 of 1986), read with rule 5 of the Environment (Protection) Rules, 1986, the Central Government hereby prohibits the carrying on of the following process and operations, except with its prior permission, in the areas specified in the Table appended to this Notification:

- i. Location of any new industry including expansion modernisation;
- ii. (a) All new mining operations including renewals of mining leases.

(b) Existing mining leases in sanctuaries/national Park and areas covered under Project Tiger and/or

(c) Mining is being done without permission of the competent authority.

- iii. Cutting of trees;
- iv. Construction of any clusters of dwelling units, farms houses, sheds, community centres, information centres and any other activity connected with such construction (including roads a part of any infrastructure relating thereto);
- v. Electrification (laying of new transmission lines).

2. Any person who desires to undertake any of the above mentioned processes or operations in the said areas, shall submit an application to the Secretary, Ministry of Environment and Forests, New Delhi, in the attached application form (Annexure) specifying, inter alia, details of the area and the proposed process or operation. He shall also furnish an Environment Impact Statement and an Environmental Management Plan along with the application and such other information as may be required by the Central Government for considering the application.

3. The Central Government in the Ministry of Environment and Forests shall, having regard to the guidelines issued by it from time to time for giving effect to the provisions of the said Act, grant permission within a period of three months from the date of receipt of the application or where further information has been asked for from the applicant, within a period of three months from the date of the receipt of such information, or refuse permission within the said time on the basis of the impact of the proposed process or operation on the receipt Director

प्रबन्धक (तुन्द्र)/Manager (Tech.) भाराराप्रा. प.का.ई. हनुमानगढ़/ NHAI, PIU, Hanumangarh भारासग्रा. प.कार्ट. जनुवानगढ्/ NHAI, Pitt Satumangarh

environment in the said area.

 For seeking permission under this Notification, an application in the prescribed form (see Annexure), duly filled in, may be submitted to the Secretary, Ministry of Environment and Forests, Paryavaran Bhavan, CGO Complex, Lodi Road, New Delhi.

[No. 17/1/91-PL/IA]

R. RAJAMANI, Secy.

# TABLE

Areas where carrying on of processes and operations without permission is prohibited

- all reserved forests, protected forests or any other area shown as "forest in the land records maintained by the State Government as on the date of this notification in relation to Gurgaon District of the State of Haryana and the Alwar District of the State of Rajasthan.
- ii. All areas shown as:
  - a. Gair Mumkin Pahar, or
  - b. Gair Mumkin Rada, or
  - c. Gair Mumkin Behed, or
  - d. Banjad Beed, or
  - e. Rundh.

in the land records maintained by the State Government as on the date of this notification in relation to Gurgaon district of the State of Haryana and the Alwar district of the State of Rajasthan.

- i. all areas covered by notifications issued under section 4 and 5 of the Punjab Land Preservation Act, 1900, as applicable to the State of Haryana in the district of Gurgaon up to the date of this Notification.
- all areas of Sariska National Park and Sariska Sanctuary notified under the Wildlife (Protection) Act, 1972 (53 of 1972).

## ANNEXURE

## APPLICATION FORM

- 1. (a) Name & address of the project proposed:
  - (b) Location of the project:

Name of the Place:

District, Tehsil:

Location Map:

(c) Alternate sites examined and the reasons for the site proposed:

- 2. Objectives of the project:
- 3. (a) Land Requirement:

प्रबन्धक्तु(त्रक्रे.)/Manager (Tech.) भाराराप्रा. प.का.ई. हंनुमानगढ़/ NHAI, PIU. Hanumangarh

परियोजना निदेशक/Project Director

परियाजना निदेशक/Project Director भाराराप्रा: प.का.ई. हनुपानगुद NHAI, PlU-Hanumangarh

# Agriculture land:

## Other (specify):

- a. (i) Topography of the area indicating gradient, aspect & altitude.
  - ii. Erodability classification of the proposed land.
- b. Pollution sources existing within 10 km. Radius.
- c. Distance of the nearest National Park/Sanctuary/Biosphere Reserve/Monuments/heritage site/Reserve Forest:
- d. Rehabilitation plan for Quarries/borrow areas :
- e. Green belt plan.
- f. Compensatory afforestation plan.
- 1. Climate & Air Quality\*:
  - a. Wind rose at site:
  - b. Max. /Min./Mean annual temperature.
  - c. Ambient air quality data:
  - d. Nature & concentration of emission of SPM, Gases (CO, CO2, SO2, NOx etc.) from the project:
- 1. \*\* (a) Water balance at site surface and ground water availability and demand:
  - a. Lean season water availability:
  - b. Water source to be tapped with details of competing users (Rivers, lake, Ground, Public supply):
  - c. Water Quality:
  - d. Changes observed in quantity and quality of water in the last 15 years and present charging and extraction details:
  - e. (i) Quantum of waste water to be released with treatment details:
    - i. Quantum & Quality of water in the receiving water body:
    - ii. Quantum of waste water to be released on land and the type of land:
- 6. Solid Wastes:
  - (a). Nature & quantity of solid wastes generated:

(b). Solid waste disposal method:

- 7. Noise & vibrations:
  - a. Sources of noise & vibrations:
  - b. Ambient noise level:
  - c. Noise & vibration control measures proposed:
  - d. Subsidence problem, if any, with control measures:
- Power requirement indicating source of supply; complete environmental details to be furnished separately, if captive power unit proposed:
- 7. Total labour force to be deployed with details of:
  - · Endemic health problems in the area.
  - Health care system proposed:
- 10. (a) Number of families and population to be displaced :
- (b) Rehabilitation Master Plan:

प्रबन्धक (तक्र.) Manager (Tech.) भाराराप्रा. प.का.ई. हनुमानगढ़/ NHAI, PIU, Hanumangarh

Project Director परियोजना निर्देशव रामा प उट NHAL PIU-Hanu mangarh