GOVERNMENT OF NCT OF DELHI DEPARTMENT OF FORESTS & WILDLIFE A-BLOCK, 2ND FLOOR, VIKAS BHAWAN, IP ESTATE, NEW DELHI-110002

F.No.12/FCA/NHAI-UER II/2021-22/ 13205 ~ 0 6

Date: 20/01/23

To,

Dy. Inspector General of Forests (Central)
Ministry of Environment, Forests & Climate Change
Integrated Regional office, Jaipur
A-218 & 216, Aranya Bhawan
Jhalana Institutional Area, Jaipur-302004, Rajasthan

Sub: Proposal for diversion of 54.87 Ha. Forest Land for Development of Urban Extension Road-II NH-344M from Design Km 0+000 at NH-1 Intersection (Km 23+800, near Bankoli village) to Design Km 38+111 near Sector 24, Dwarka in the state of NCT Delhi by National Highways Authority of India-reg.

Sir,

Kindly refer to the Stage-I permission granted to the above cited project vide letter dated 28.09.2021. May please find below a point wise compliance report for the same:

Cond dated	ition imposed in Stage-I Permission 28.09.2021	Compliance Status
1.	Legal status of the forest land shall remain unchanged.	Agreed and noted.
2.	Forest land will be handed over only after required non-forest land for the project is handed over to the user agency.	Complied with.
3.	Compensatory Afforestation shall be taken up by the Forest Department over 54.8724 ha equivalent non forest land in village Holambi Kalan, Sanoth Village, Dichaon Kalan & Nizamuddin, Delhi, Village Holambi Kalan Sanoth village, Narela Site, Delhi at the cost of the user agency. As far as possible a mixture of local indigenous species will be planted and monoculture of a species has to be avoided.	Complied with.
4.	The non-forest land proposed for CA shall be transferred and mutated in favor of the State Forest Department and notified as RF/ PF prior to Stage-II	02 parcels of non-forest land measuring 47.96 ha and 5.01 ha have been declared as Protected Forest. One parcel measuring 2 ha has been

approval. A copy of the original notification declaring the non-forest land under Section 4 or Section 29 of the Indian Forest Act, 1927, or under the relevant section of the State Forest Act as the case may be, will be submitted by the State Government prior to Stage-II approval.

approved by Govt. of NCT of Delhi to be declared as Protected Forest. Copy of enclosed as **Annexure-1**.

5. The cost of compensatory afforestation at the prevailing wage rates as per compensatory afforestation scheme and the cost of survey, demarcation and erection of permanent pillars if required on the CA land shall be deposited in advance with the Forest Department by the project authority. The CA will be maintained for 10 years. The scheme may include appropriate provision for anticipated cost increase for works scheduled for subsequent years.

The requisite amount as per the demand raised by DCF has been deposited by the User Agency through PARIVESH portal. A copy of the same is attached as **Annexure-2**.

6. Forest land will be handed over only after required non-forest land for the project is made available to the user agency for plantation purposes.

02 parcels of non-forest land measuring 47.96 ha and 5.01 ha have been declared as Protected Forest. One parcel measuring 2 ha has been approved by Govt. of NCT of Delhi to be declared as Protected Forest.

7. The KML files of the diverted forest area, the CA areas, SMC works area and the WLMP area shall be uploaded on the e-Green watch portal with all requisite details prior to Stage-II approval.

The project is not listed under e-green watch till Stage-II approval is granted. The requisite details shall be uploaded as soon as the project is listed on the e-green watch portal.

8. The State Government shall charge the Net Present Value (NPV) for the 54.8724 ha forest area to be diverted under this proposal from the User Agency as per the orders of the Hon'ble Supreme Court of India dated 30/10/2002, 01/08/2003, 28/03/2008, 24/04/2008 and 09/05/2008 in IA No. 566 in WP (C) No. 202/1995 and as per the guidelines issued by the Ministry vide letters No. 5-1/1998-FC (Pt.II) dated 18/09/2003, as well as letter No. 5-2/2006-FC dated

The requisite amount as per the demand raised by DCF has been deposited by the User Agency through PARIVESH portal. A copy of the same is attached as **Annexure-2**.

0011010	
03/10/2006 and 5-3/2007-FC dated 05/02/2009 in this regard.	
9. Additional amount of the NPV of the diverted forest land, if any, becoming due after finalization of the same by the Hon'ble Supreme Court of India on receipt of the report from the Expert Committee, shall be charged by the State Government from the User Agency. The User Agency shall furnish an undertaking to this effect.	An undertaking furnished by the User Agency in this regard is attached as Annexure-3 .
10. User Agency shall restrict the felling of trees to minimum number in the diverted forest land and the trees shall be felled under the strict supervision of the State Forest Department and the cost of felling of trees shall be deposited by the User Agency with the State Forest Department.	Agreed and noted. The cost of felling of trees has been deposited by NHAI as per demand note of DCF.
11. The complete compliance of the FRA, 2006 shall be ensured by way of prescribed certificate from the concerned District Collector.	The FRA certificate issued by the concerned DM is attached as Annexure-4.
12.No violation of FCA certificate from concerned DFO shall be provided.	Enclosed as Annexure-5.
13.User Agency shall raise strip plantation on both sides and the central verge of the road as per the IRC norms.	Noted for compliance.
14. Speed regulating signage will be erected along the road at regular intervals in the Protected Areas/Forest Areas	Noted for compliance.
15. User Agency shall also use fly ash for road construction and filling up for void created due to soil borrows which will be followed by compaction and spreading up soil over it as per fly ash notification 1999 subsequent amendments.	Noted for compliance.
16.User Agency at their expense shall carry out translocation of trees as far as possible at new site, in consultation	Transplantation of trees shall be ensured by NHAI as per available/ extant guidelines.

with State Forest Department.	
17. The non-forest land for CA shall be handed over to the State Forest Department after removal of all encroachments. Concerned DFO shall submit a site inspection report after the same.	The non-forest land for CA has been handed over by NHAI and has been declared as Protected Forest.
18. The user agency shall provide suitable under/ overpass in Protected Area/ Forest Area as per recommendations of CWLW/ NBWL/ FAC/ REC.	Noted for compliance.
19. User Agency shall obtain Environmental Clearance as per the provisions of the Environment (Protection) Act, 1986, if applicable.	Environmental Clearance has been obtained by the User Agency during the EAC meeting held on 23.11.2020.
20. The layout plan of the proposal shall not be changed without prior approval of the Central Government.	Noted for compliance.
21. No labor camp shall be established on the forest land.	Noted for compliance.
22. Sufficient firewood, preferably the alternate fuel, shall be provided by the User Agency to the laborer after purchasing the same from the State Forest Department or the Forest DevelopmentCorporation or any other legal source of alternate fuel.	Noted for compliance.
23. The boundary of the diverted forest land shall be suitably demarcated on ground at the project cost, as per the directions of the concerned Divisional Forest Officer.	Complied with.
24. No additional or new path will be constructed inside the forest area for transportation of construction materials for execution of the project work.	Noted for compliance.
25. The period of diversion under this approval shall be con-terminus with the period of lease to be granted in favor of the user agency of the project life, whoever is less.	Noted for compliance.

26. The forest land shall not be used for any purpose other than that specified in the project proposal.	The forest land shall be utilised for development, maintenance and operation of highway as approved by MoEF&CC.
27. The forest land proposed to be diverted shall under no circumstances be transferred to any other agencies, department or person without prior approval of Govt. of India.	Noted for compliance.
28. Violation of any of these conditions will amount to violation of Forest (Conservation) Act, 1980 and action would be taken as per the MoEF&CC Guideline F No. 11-42/2017-FC dt. 29/01/2018.	Noted for compliance.
29. Any other condition that the Ministry of Environment, Forest and Climate Change may stipulate from time to time in the interest of conservation, protection and development of forest & wildlife.	Noted for compliance.
30. All the fund received from the user agency under the project shall be transferred/deposited to CAMPA fund only through (https://parivesh.nic.in/).	Funds have been deposited by NHAI through the PARIVESH portal.
31.The compliance report shall be uploaded on e-portal (https://parivesh.nic.in)	Complied with.

Yours faithfully Encl.A/A

> Chief Conservator of Forests (A)/ **Nodal Officer FCA**

Copy to:

1. Sh. Nirman K Jambhulkar, GM (T) & Project Director, National Highways Authority of India, 201E/A, 2nd Floor, D 21, Corporate Park, Sector-21, Dwarka, New Delhi-110075

Chief Conservator of Forests (A)/ **Nodal Officer FCA** रजिस्ट्री सं. डी.एल.- 33002/99

REGD. No. D. L.-33002/99

भारत सरकार GOVERNMENT OF INDIA



एस.जी.-डी.एल.-अ.-08042022-234946 SG-DL-E-08042022-234946

असाधारण EXTRAORDINARY

प्राधिकार से प्रकाशित PUBLISHED BY AUTHORITY

सं. 225]	दिल्ली, बुधवार, अप्रैल 6, 2022 / चैत्र 16, 1944	[रा.रा.रा.क्षे.दि. सं. 3
No. 225]	DELHI, WEDNESDAY, APRIL 6, 2022/CHAITRA 16, 1944	[N. C. T. D. No. 3

भाग IV PART IV

राष्ट्रीय राजधानी राज्य क्षेत्र दिल्ली सरकार GOVERNMENT OF THE NATIONAL CAPITAL TERRITORY OF DELHI

वन एवं वन्यजीव विभाग

अधिसूचना

दिल्ली, 6 अप्रैल, 2022

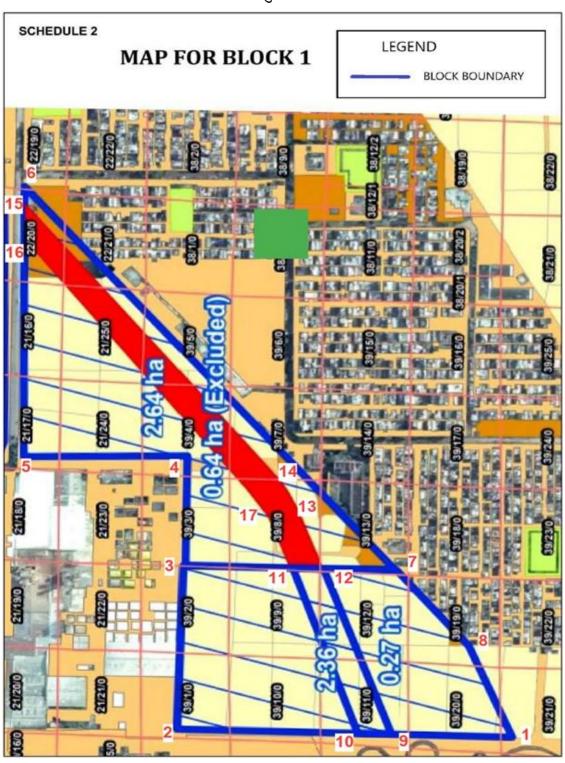
एफ. सं. 03/एनएफडी/भूमि/47.96 हेक्टेयर/एफसीए/अधिसूचना/ 2021-22/140-48.—गृह मंत्रालय, भारत सरकार की दिनांक 24.08.1950 की अधिसूचना संख्या 104-जे, दिनांक 06.12.1950 की अधिसूचना संख्या 146-जे तथा दिनांक 1 नवंबर, 1956 की एसआरओ संख्या 2536 के अनुसार तथा भारतीय वन अधिनियम, 1927 (1927 का XVI) की धारा 29 द्वारा प्रदत्त शक्तियों का प्रयोग करते हुए राष्ट्रीय राजधानी क्षेत्र दिल्ली के उपराज्यपाल, आधिकारिक राजपत्र में अधिसूचना के प्रकाशन की दिनांक से नीचे दी गई अनुसूची में वर्णित भूमि को 'संरक्षित वन' घोषित करते हैं।

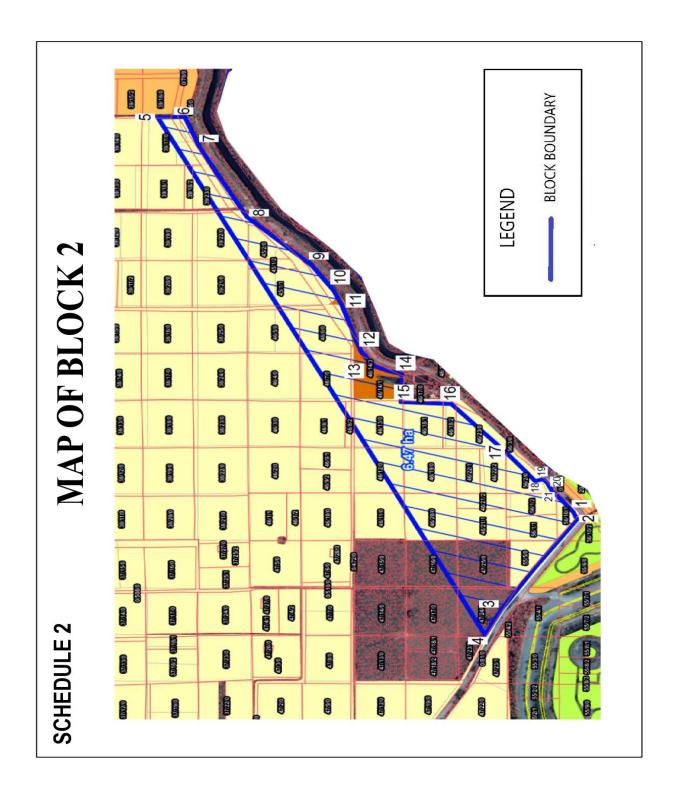
2473 DG/2022 (1)

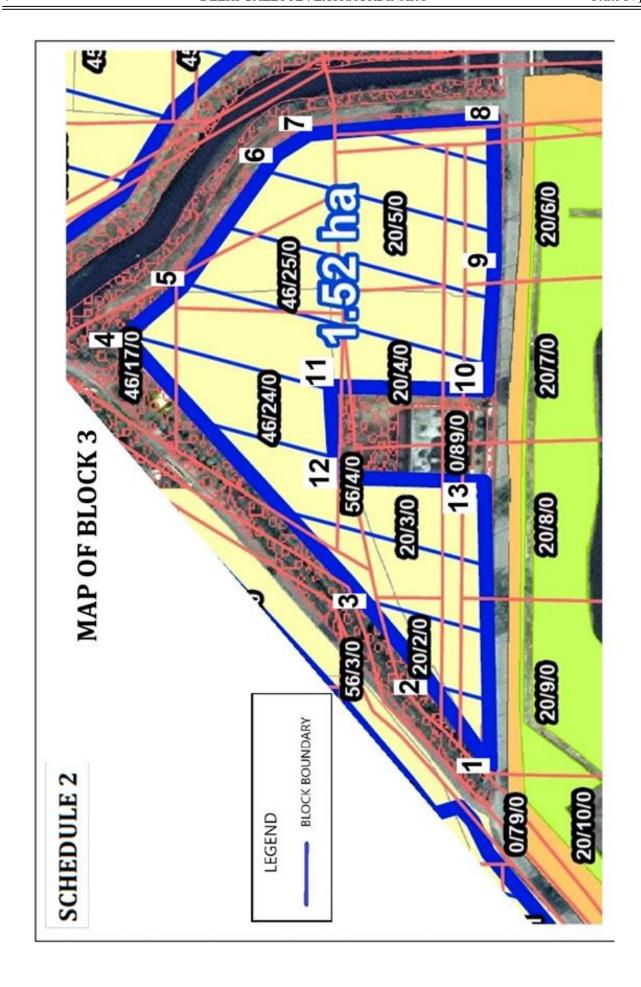
अनुसूची

क्रमांक	जिला	तहसील	गाँव	खसरा नं	क्षेत्रफल (हेक्टेयर में)	भू-निर्देशांक और नक्शा
1.	उत्तर	नरेला	सनोथ और होलम्बी कलान	नीचे अनुलग्नक I के रूप में संलग्न है	47.96	नीचे अनुलग्नक I के रूप में संलग्न है

अनुलग्नक I

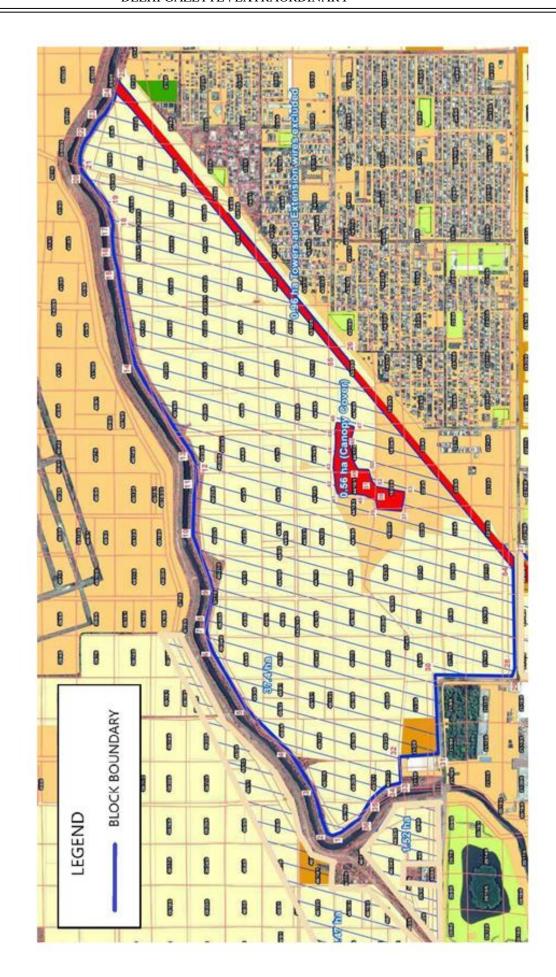




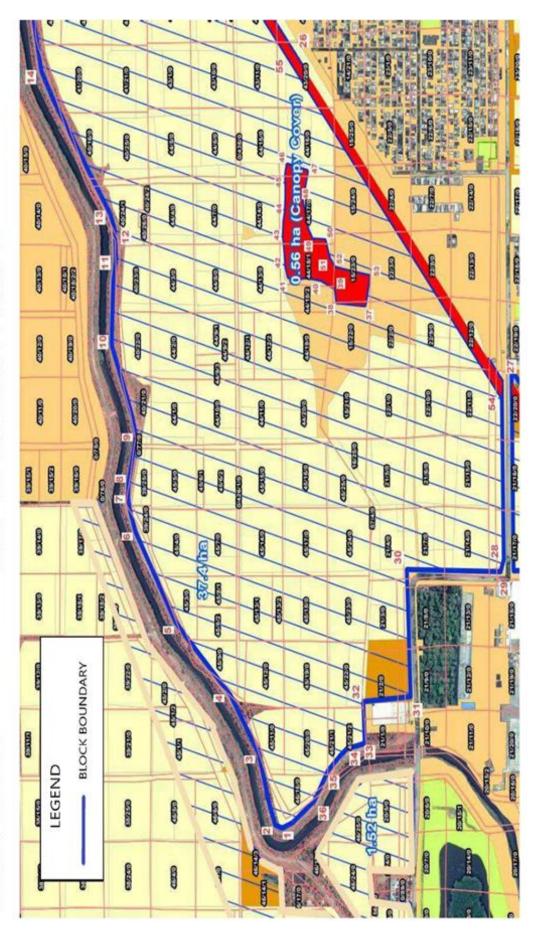


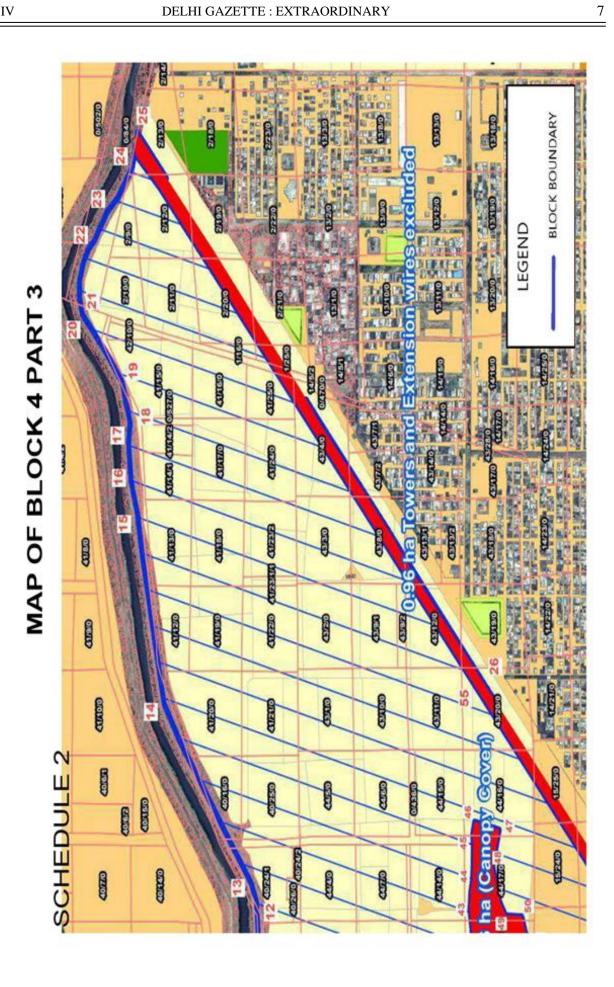
SCHEDULE 2

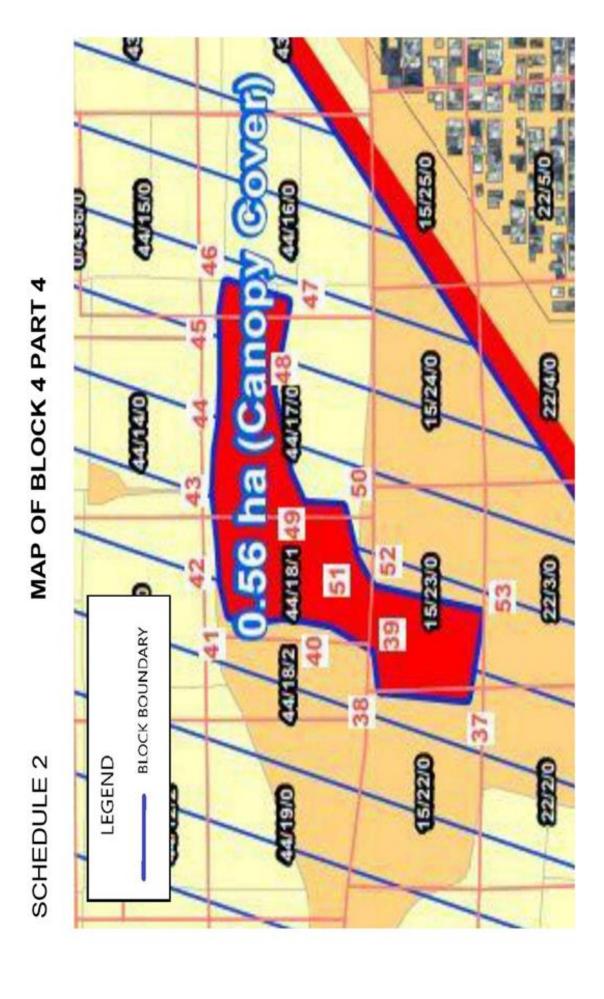
MAP OF BLOCK 4



MAP OF BLOCK 4 PART 2 SCHEDULE 2







	Geocoordinates of Block 1			
S.No.	Latitude	Longitude		
1	28°48'23.92"N	77° 4'59.46"E		
2	28°48'31.32"N	77° 4'59.70"E		
3	28°48'31.15"N	77° 5'4.19"E		
4	28°48'31.10"N	77° 5'7.18"E		
5	28°48'34.70"N	77° 5'7.18"E		
6	28°48'34.68"N	77° 5'14.57"E		
7	28°48'26.48"N	77° 5'4.05"E		
8	28°48'24.89"N	77° 5'1.97"E		
9	28°48'26.60"N	77° 4'59.56"E		
10	28°48'27.34"N	77° 4'59.58"E		
11	28°48'28.78"N	77° 5'4.11"E		
12	28°48'28.09"N	77° 5'4.10"E		
13	28°48'28.66"N	77° 5'5.72"E		
14	28°48'28.89"N	77° 5'6.25"E		
15	28°48'34.67"N	77° 5'14.10"E		
16	28°48'34.69"N	77° 5'13.08"E		
17	28°48'29.31"N	77° 5'5.52"E		

	Geocoordinates of Block 2		
S. No.	Latitude	Longitude	
1	28°48'38.73"N	77° 4'48.92"E	
2	28°48'38.61"N	77° 4'48.53"E	
3	28°48'41.59"N	77° 4'43.79"E	
4	28°48'42.16"N	77° 4'42.53"E	
5	28°48'54.17"N	77° 5'9.98"E	
6	28°48'53.15"N	77° 5'9.98"E	
7	28°48'52.61"N	77° 5'8.38"E	
8	28°48'50.88"N	77° 5'4.68"E	
9	28°48'48.47"N	77° 5'2.10"E	
10	28°48'47.64"N	77° 5'0.74"E	
11	28°48'47.36"N	77° 4'60.00"E	
12	28°48'46.66"N	77° 4'57.52"E	
13	28°48'46.16"N	77° 4'56.73"E	
14	28°48'45.12"N	77° 4'56.31"E	
15	28°48'45.19"N	77° 4'54.83"E	
16	28°48'43.28"N	77° 4'54.68"E	
17	28°48'41.27"N	77° 4'52.18"E	
18	28°48'40.16"N	77° 4'50.58"E	
19	28°48'39.86"N	77° 4'50.65"E	
20	28°48'39.70"N	77° 4'50.48"E	
21	28°48'39.53"N	77° 4'50.04"E	

Geocoordinates of Block 3		
S.No.	Latitude	Longitude
1	28°48'39.48"N	77° 4'51.20"E
2	28°48'40.28"N	77° 4'52.52"E

3	28°48'41.22"N	77° 4'53.82"E
4	28°48'43.68"N	77° 4'56.98"E
5	28°48'42.98"N	77° 4'57.64"E
6	28°48'41.87"N	77° 4'59.35"E
7	28°48'41.48"N	77° 4'59.61"E
8	28°48'39.32"N	77° 4'59.79"E
9	28°48'39.33"N	77° 4'57.95"E
10	28°48'39.45"N	77° 4'56.20"E
11	28°48'41.27"N	77° 4'56.26"E
12	28°48'41.23"N	77° 4'55.04"E
13	28°48'39.49"N	77° 4'54.98"E
C	C D1 1 . 4	

Geocoordinates for Block 4

\sim	1.	4 1	e Tol	1 4
Geoco	ardin	വൂരെ വ	t KIM	0 Z /
TICULU	,,,,,,,,,,,,,,,,,,,,,,,,,,,,,,,,,,,,,,,			

S.No.	Latitude	Longitude
1	28°48'45.11"N	77° 4'57.89"E
2	28°48'45.42"N	77° 4'58.00"E
3	28°48'46.11"N	77° 5'0.63"E
4	28°48'47.30"N	77° 5'2.75"E
5	28°48'49.74"N	77° 5'5.59"E
6	28°48'51.47"N	77° 5'8.94"E
7	28°48'51.77"N	77° 5'10.21"E
8	28°48'51.75"N	77° 5'10.75"E
9	28°48'51.40"N	77° 5'12.51"E
10	28°48'52.39"N	77° 5'15.81"E
11	28°48'52.17"N	77° 5'19.05"E
12	28°48'52.24"N	77° 5'20.21"E
13	28°48'52.41"N	77° 5'20.68"E
14	28°48'55.36"N	77° 5'26.01"E
15	28°48'56.22"N	77° 5'31.66"E
16	28°48'56.46"N	77° 5'32.97"E
17	28°48'56.50"N	77° 5'33.79"E
18	28°48'56.44"N	77° 5'34.29"E
19	28°48'56.68"N	77° 5'35.52"E
20	28°48'58.08"N	77° 5'37.55"E
21	28°48'58.19"N	77° 5'38.14"E
22	28°48'57.61"N	77° 5'39.75"E
23	28°48'57.10"N	77° 5'40.61"E

24	28°48'56.19"N	77° 5'42.25"E
25	28°48'56.06"N	77° 5'42.91"E
26	28°48'44.13"N	77° 5'26.44"E
27	28°48'35.05"N	77° 5'14.16"E
28	28°48'35.11"N	77° 5'7.60"E
29	28°48'35.28"N	77° 5'7.12"E
30	28°48'39.42"N	77° 5'7.32"E
31	28°48'39.37"N	77° 5'2.60"E
32	28°48'41.43"N	77° 5'2.48"E
33	28°48'41.38"N	77° 5'0.95"E
34	28°48'42.18"N	77° 5'0.73"E
35	28°48'43.03"N	77° 4'59.96"E
36	28°48'43.66"N	77° 4'58.86"E
37	28°48'41.13"N	77° 5'17.15"E
38	28°48'42.33"N	77° 5'17.27"E
39	28°48'42.40"N	77° 5'17.76"E
40	28°48'43.09"N	77° 5'18.09"E
41	28°48'44.50"N	77° 5'18.22"E
42	28°48'44.61"N	77° 5'18.74"E
43	28°48'44.70"N	77° 5'19.71"E
44	28°48'44.69"N	77° 5'20.28"E
45	28°48'44.60"N	77° 5'21.95"E
46	28°48'44.49"N	77° 5'22.32"E
47	28°48'43.67"N	77° 5'22.06"E
48	28°48'43.88"N	77° 5'21.02"E
49	28°48'43.47"N	77° 5'19.57"E
50	28°48'42.89"N	77° 5'19.52"E
51	28°48'42.75"N	77° 5'18.87"E
52	28°48'42.49"N	77° 5'18.49"E
53	28°48'40.96"N	77° 5'18.16"E
54	28°48'35.11"N	77° 5'13.62"E
55	28°48'44.41"N	77° 5'26.34"E
	·	-

राष्ट्रीय राजधानी क्षेत्र दिल्ली के उपराज्यपाल के आदेश द्वारा और उनके नाम पर, संजीव खिरवार, प्रमुख सचिव (पर्यावरण एवं वन)

DEPARTMENT OF FORESTS AND WILDLIFE NOTIFICATION

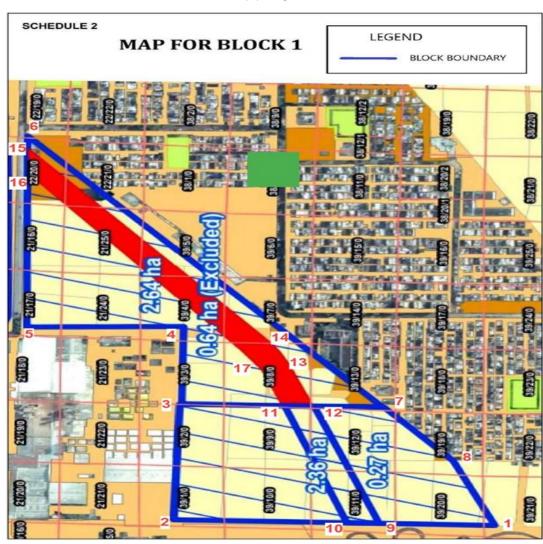
Delhi, the 6th April, 2022

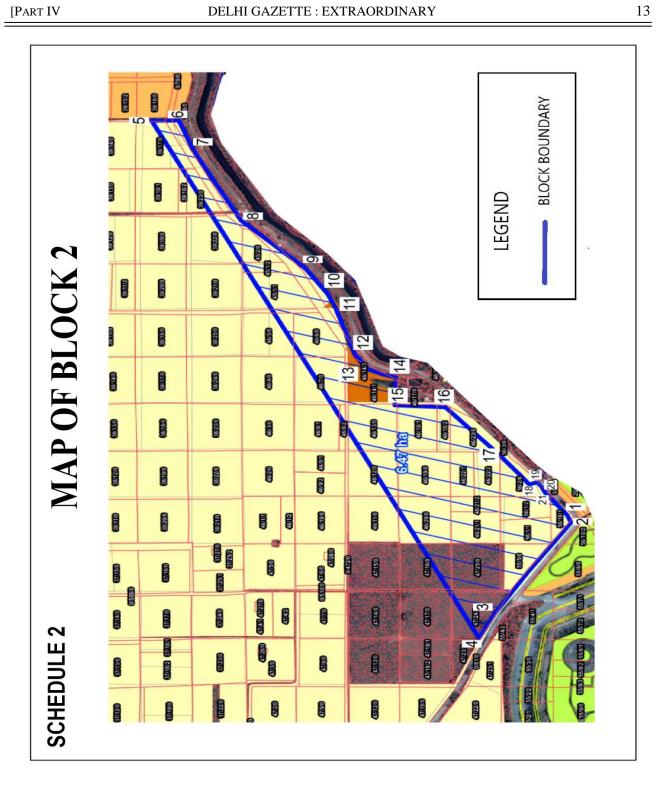
F.No. 03/NFD/Land/47.96 Ha./ FCA/Notification/ 2021-22/140-48.—In exercise of the Powers conferred by section 29 of Indian Forest Act, 1927 (XVI of 1927), read with the Government of India, Ministry of Home, Notification No. 104-J and 146-J dated 24.08.50 and 06.12.50, read with S.R.O. no 2536 dated 1st November, 1956, the Lt. Governor of National Capital Territory of Delhi is pleased to declare the land described in the Schedule below to be 'Protected Forests' with effect from the date of publication of the Notification in the Official Gazette.

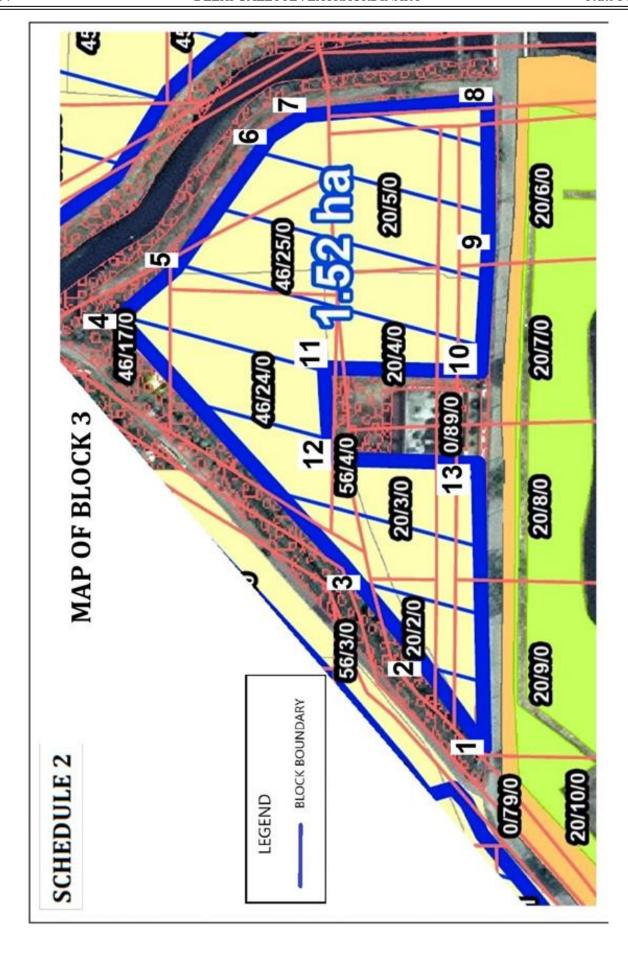
SCHEDULE

S.No	District	Tehsil	Village	Khasra No.	Area (in Ha.)	Geo –coordinates & Map
1.	North	Narela	Sanoth & Holambi Kalan	Enclosed below as Annexure I	47.96	Enclosed below as Schedule-2

ANNEXURE I





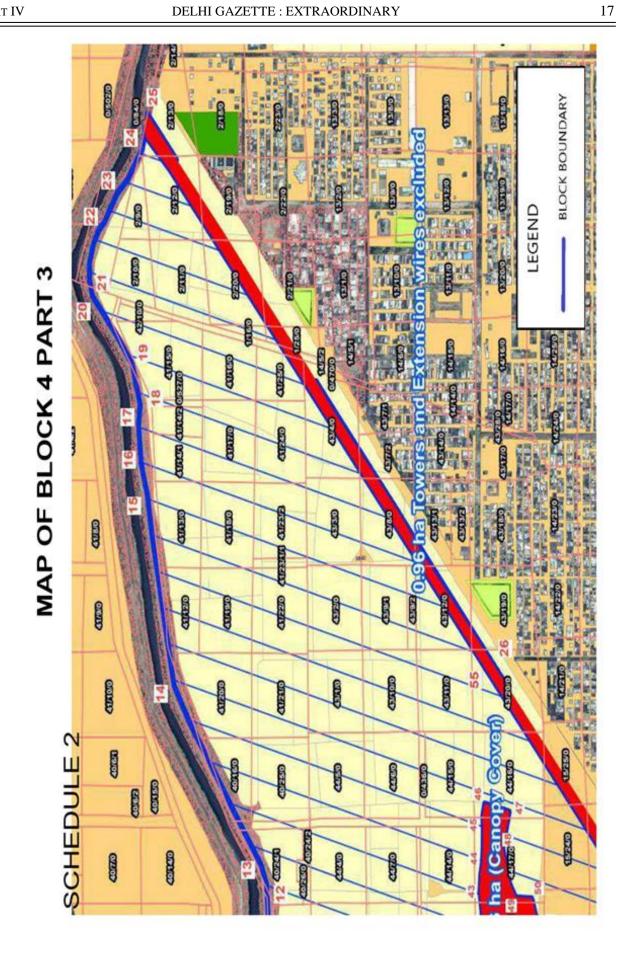


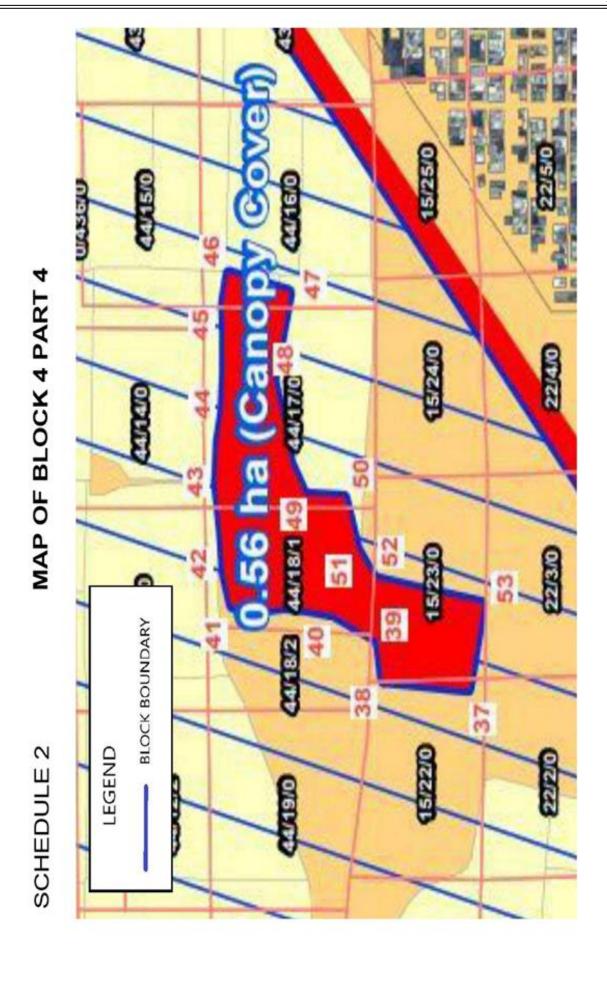
SCHEDULE 2

MAP OF BLOCK 4



0.56 ha (Canopy Gover CONTRA MAP OF BLOCK 4 PART 2 CHEMES COURSE CONTRACTO CONTRACT COMMON CHIES Control 0 GENERA CENTER 02000 02000 Districts 03030 STATES BLOCK BOUNDARY 60,2270 CHIMIN COMO CHESTER SCHEDULE 2 LEGEND 000000 9 CONCE 05250 9





	Geocoordinates of Block 1					
S.No.	Latitude	Longitude				
1	28°48'23.92"N	77° 4'59.46"E				
2	28°48'31.32"N	77° 4'59.70"E				
3	28°48'31.15"N	77° 5'4.19"E				
4	28°48'31.10"N	77° 5'7.18"E				
5	28°48'34.70"N	77° 5'7.18"E				
6	28°48'34.68"N	77° 5'14.57"E				
7	28°48'26.48"N	77° 5'4.05"E				
8	28°48'24.89"N	77° 5'1.97"E				
9	28°48'26.60"N	77° 4'59.56"E				
10	28°48'27.34"N	77° 4'59.58"E				
11	28°48'28.78"N	77° 5'4.11"E				
12	28°48'28.09"N	77° 5'4.10"E				
13	28°48'28.66"N	77° 5'5.72"E				
14	28°48'28.89"N	77° 5'6.25"E				
15	28°48'34.67"N	77° 5'14.10"E				
16	28°48'34.69"N	77° 5'13.08"E				
17	28°48'29.31"N	77° 5'5.52"E				

Geocoordinates of Block 2					
S. No.	Latitude	Longitude			
1	28°48'38.73"N	77° 4'48.92"E			
2	28°48'38.61"N	77° 4'48.53"E			
3	28°48'41.59"N	77° 4'43.79"E			
4	28°48'42.16"N	77° 4'42.53"E			
5	28°48'54.17"N	77° 5'9.98"E			
6	28°48'53.15"N	77° 5'9.98"E			
7	28°48'52.61"N	77° 5'8.38"E			
8	28°48'50.88"N	77° 5'4.68"E			
9	28°48'48.47"N	77° 5'2.10"E			
10	28°48'47.64"N	77° 5'0.74"E			
11	28°48'47.36"N	77° 4'60.00"E			
12	28°48'46.66"N	77° 4'57.52"E			
13	28°48'46.16"N	77° 4'56.73"E			
14	28°48'45.12"N	77° 4'56.31"E			
15	28°48'45.19"N	77° 4'54.83"E			
16	28°48'43.28"N	77° 4'54.68"E			
17	28°48'41.27"N	77° 4'52.18"E			
18	28°48'40.16"N	77° 4'50.58"E			
19	28°48'39.86"N	77° 4'50.65"E			
20	28°48'39.70"N	77° 4'50.48"E			
21	28°48'39.53"N	77° 4'50.04"E			

Geocoordinates of Block 3				
S.No.	Latitude	Longitude		
1	28°48'39.48"N	77° 4'51.20"E		
2	28°48'40.28"N	77° 4'52.52"E		

3	28°48'41.22"N	77° 4'53.82"E
4	28°48'43.68"N	77° 4'56.98"E
5	28°48'42.98"N	77° 4'57.64"E
6	28°48'41.87"N	77° 4'59.35"E
7	28°48'41.48"N	77° 4'59.61"E
8	28°48'39.32"N	77° 4'59.79"E
9	28°48'39.33"N	77° 4'57.95"E
10	28°48'39.45"N	77° 4'56.20"E
11	28°48'41.27"N	77° 4'56.26"E
12	28°48'41.23"N	77° 4'55.04"E
13	28°48'39.49"N	77° 4'54.98"E
	_	

Geocoordinates for Block 4

\sim		4	e i	\mathbf{n}			
Geoco	ardin	OTAC	∩t	κі	ഹ	z /	
110000	<i>.,</i> , ,,,,,	a	.,,	.,,		_	

S.No.	Latitude	Longitude
1	28°48'45.11"N	77° 4'57.89"E
2	28°48'45.42"N	77° 4'58.00"E
3	28°48'46.11"N	77° 5'0.63"E
4	28°48'47.30"N	77° 5'2.75"E
5	28°48'49.74"N	77° 5'5.59"E
6	28°48'51.47"N	77° 5'8.94"E
7	28°48'51.77"N	77° 5'10.21"E
8	28°48'51.75"N	77° 5'10.75"E
9	28°48'51.40"N	77° 5'12.51"E
10	28°48'52.39"N	77° 5'15.81"E
11	28°48'52.17"N	77° 5'19.05"E
12	28°48'52.24"N	77° 5'20.21"E
13	28°48'52.41"N	77° 5'20.68"E
14	28°48'55.36"N	77° 5'26.01"E
15	28°48'56.22"N	77° 5'31.66"E
16	28°48'56.46"N	77° 5'32.97"E
17	28°48'56.50"N	77° 5'33.79"E
18	28°48'56.44"N	77° 5'34.29"E
19	28°48'56.68"N	77° 5'35.52"E
20	28°48'58.08"N	77° 5'37.55"E
21	28°48'58.19"N	77° 5'38.14"E
22	28°48'57.61"N	77° 5'39.75"E
23	28°48'57.10"N	77° 5'40.61"E

24	28°48'56.19"N	77° 5'42.25"E
25	28°48'56.06"N	77° 5'42.91"E
26	28°48'44.13"N	77° 5'26.44"E
27	28°48'35.05"N	77° 5'14.16"E
28	28°48'35.11"N	77° 5'7.60"E
29	28°48'35.28"N	77° 5'7.12"E
30	28°48'39.42"N	77° 5'7.32"E
31	28°48'39.37"N	77° 5'2.60"E
32	28°48'41.43"N	77° 5'2.48"E
33	28°48'41.38"N	77° 5'0.95"E
34	28°48'42.18"N	77° 5'0.73"E
35	28°48'43.03"N	77° 4'59.96"E
36	28°48'43.66"N	77° 4'58.86"E
37	28°48'41.13"N	77° 5'17.15"E
38	28°48'42.33"N	77° 5'17.27"E
39	28°48'42.40"N	77° 5'17.76"E
40	28°48'43.09"N	77° 5'18.09"E
41	28°48'44.50"N	77° 5'18.22"E
42	28°48'44.61"N	77° 5'18.74"E
43	28°48'44.70"N	77° 5'19.71"E
44	28°48'44.69"N	77° 5'20.28"E
45	28°48'44.60"N	77° 5'21.95"E
46	28°48'44.49"N	77° 5'22.32"E
47	28°48'43.67"N	77° 5'22.06"E
48	28°48'43.88"N	77° 5'21.02"E
49	28°48'43.47"N	77° 5'19.57"E
50	28°48'42.89"N	77° 5'19.52"E
51	28°48'42.75"N	77° 5'18.87"E
52	28°48'42.49"N	77° 5'18.49"E
53	28°48'40.96"N	77° 5'18.16"E
54	28°48'35.11"N	77° 5'13.62"E
55	28°48'44.41"N	77° 5'26.34"E
-		

By Order and in the Name of the Lieutenant Governor of National Capital Territory of Delhi SANJEEV KHIRWAR, Prinl. Secy. (Environment & Forests) <u>रजिस्ट्री सं. डी.एल.- 33002/99</u>

भारत सरकार GOVERNMENT OF INDIA



एस.जी.-डी.एल.-अ.-28042022-235406 SG-DL-E-28042022-235406

असाधारण EXTRAORDINARY

प्राधिकार से प्रकाशित PUBLISHED BY AUTHORITY

सं. 260]	दिल्ली, बुधवार, अप्रैल 27, 2022/वैशाख 7, 1944	[रा.रा.रा.क्षे.दि. सं. 47
No. 260]	DELHI, WEDNESDAY, APRIL 27, 2022/VAISAKHA 7, 1944	[N. C. T. D. No. 47

भाग IV PART IV

राष्ट्रीय राजधानी राज्य क्षेत्र दिल्ली सरकार GOVERNMENT OF THE NATIONAL CAPITAL TERRITORY OF DELHI

वन एवं वन्यजीव विभाग

अधिसूचना

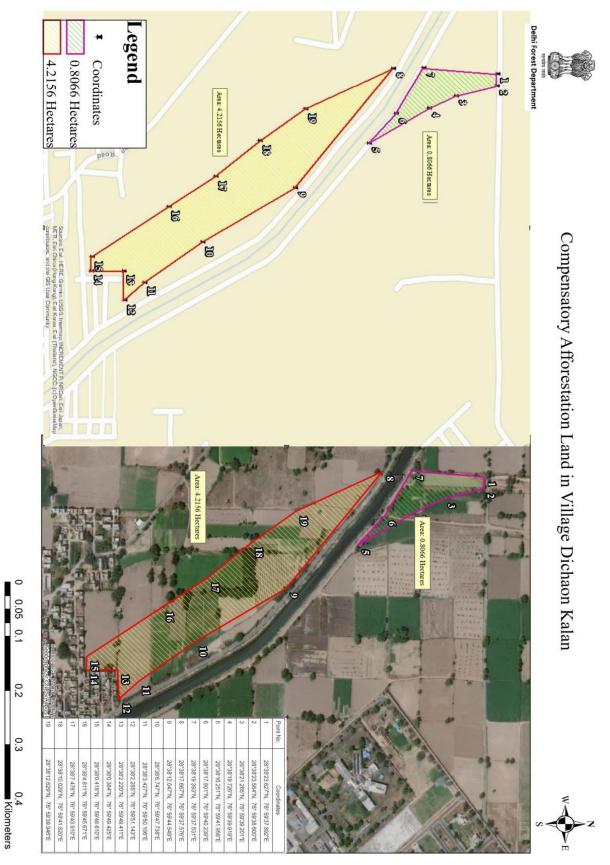
दिल्ली, 27 अप्रैल, 2022

F. 2(341)/DCF(W)/FCA-1980/PF-CA Land/NHAI/2021-22/328-35.—गृह मंत्रालय, भारत सरकार की दिनांक 24.08.1950 की अधिसूचना संख्या 104-जे, दिनांक 06.12.1950 की अधिसूचना संख्या 146-जे तथा दिनांक 1 नवंबर, 1956 की सा.का.िन. संख्या 2536 के अनुसार तथा भारतीय वन अधिनियम, 1927 (1927 का XVI) की धारा 29 द्वारा प्रदत्त शक्तियों का प्रयोग करते हुए राष्ट्रीय राजधानी क्षेत्र दिल्ली के उपराज्यपाल, आधिकारिक राजपत्र में अधिसूचना के प्रकाशन की दिनांक से नीचे दी गई अनुसूची में वर्णित भूमि को 'संरक्षित वन' घोषित करते हैं।

2913 DG/2022 (1)

अनुसूची

जिला तहसील गाँव खसरा नं	क्षेत्रफल (हेक्टेयर में)	भू-निर्देशांक
1. दक्षिण पश्चिम नजफगढ़ दिचांउ कलां 113//15,16,21,2 120//1/1/1, 120//1/1/1, 120//1/1/2, 119//5, 119//6, 120//10/1,11, 12/1, 18/1, 19,2 21, 22, 23/1, 125//2, 3, 4/1, 7 8/1, 8/2, 13, 15/1, 16, 17, 25, 124//20/1, 21/1, 132//5, 6, 133/1, 2/1, 9/1,	20, 7/1, 14, 24,	1. 28° 38' 23.627" N 76° 59' 37.892" E 2. 28° 38' 23.564" N 76° 59' 38.600" E 3. 28° 38' 21.265" N 76° 59' 39.201" E 4. 28° 38' 19.726" N 76° 59' 39.919" E 5. 28° 38' 16.251" N 76° 59' 41.958" E 6. 28° 38' 17.801" N 76° 59' 40.239" E 7. 28° 38' 19.393" N 76° 59' 37.531" E 8. 28° 38' 17.667" N 76° 59' 37.576" E 9. 28° 38' 12.047" N 76° 59' 44.549" E 10. 28° 38' 6.747" N 76° 59' 47.738" E



राष्ट्रीय राजधानी क्षेत्र दिल्ली के उपराज्यपाल के आदेश द्वारा और उनके नाम पर,

सत्य गोपाल, अतिरिक्त मुख्य सचिव (पर्यावरण एवं वन)

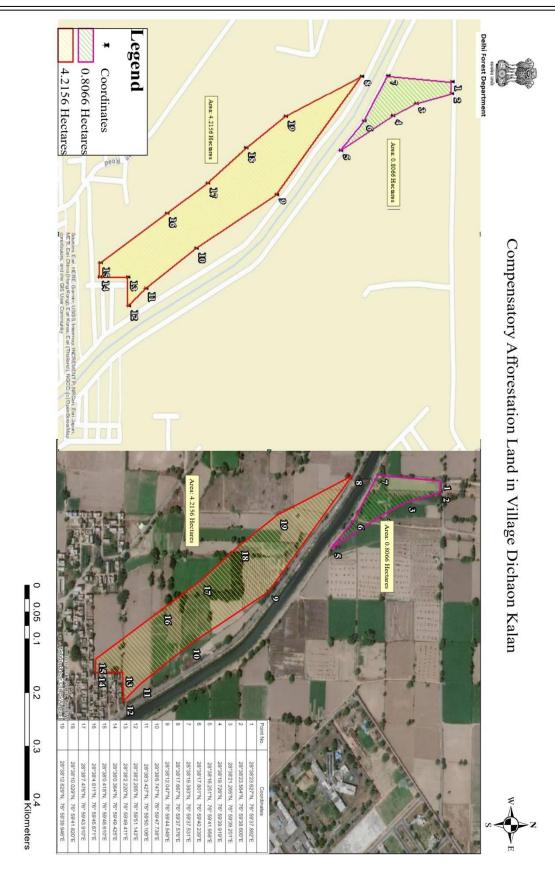
DEPARTMENT OF FORESTS AND WILDLIFE NOTIFICATION

Delhi, the 27th April, 2022

F. 2(341)/DCF(W)/FCA-1980/PF-CA Land/NHAI/2021-22/328-35: In exercise of the Powers conferred by section 29 of Indian Forest Act, 1927 (XVI of 1927), read with the Government of India, Ministry of Home, Notification No. 104-J and 146-J dated 24.08.50 and 06.12.50, read with S.R.O. no 2536 dated 1st November, 1956, the Lt. Governor of National Capital Territory of Delhi is pleased to declare the land described in the Schedule below to be 'Protected Forests' with effect from the date of publication of the Notification in the Official Gazette.

SCHEDULE

	District	Tehsil	Village	Khasra No.	Area (in Ha.)	Geo -coordinates
1.	South- West	Najafgarh	Dhichaon Kalan	113//15,16,21,25 120//1/1/1,	5.01	1. 28° 38' 23.627" N 76° 59' 37.892" E
				120//1/1/2,		2. 28° 38' 23.564" N 76° 59' 38.600" E
				119//5, 119//6, 120//10/1,11, 12/1,		3. 28° 38' 21.265" N 76° 59' 39.201" E
				18/1, 19,20, 21, 22, 23/1,		4. 28° 38' 19.726" N 76° 59' 39.919" E
				125//2, 3, 4/1, 7/1, 8/1, 8/2, 13, 14, 15/1, 16, 17, 24, 25,		5. 28° 38' 16.251" N 76° 59' 41.958" E
				124//20/1, 21/1,		6. 28° 38' 17.801" N 76° 59' 40.239" E
				132//5, 6, 133/1, 2/1, 9/1, 10		7. 28° 38' 19.393" N 76° 59' 37.531" E
						8. 28° 38' 17.667" N 76° 59' 37.576" E
						9. 28° 38' 12.047" N 76° 59' 44.549" E
						10. 28° 38' 6.747" N 76° 59' 47.738" E
						11. 28° 38' 3.427" N 76° 59' 50.106" E
						12. 28° 38' 2.285" N 76° 59' 51.143" E
						13. 28° 38' 2.220" N 76° 59' 49.411" E



By Order and in the Name of the Lieutenant Governor of National Capital Territory of Delhi, SATYA GOPAL Addl. Chief Secretary (Environment and Forests)

- 15/N -

- 45. The proposal at page 14/N is approved.
- 46. The same is placed before Hon'ble LG to kindly decide whether he would like to invoke his powers under the proviso to Article 239 AA(4) of the Constitution read with Rule 49 of the Transaction of Business of GNCTD (Amendment) Rules, 2021 & Rule 50 of the Transaction of Business of GNCTD Rules, 1993.

(Arvind Kejriwal)

HE Lt. Governor

Lt. Governor, Delhi

Hon'the CM has seen.

16/1/23

Horible Min (ESF) hus seen.

DHAME DORARD Mariner

12/1/23

PCGF

ATUL MARWAHA

19/01/2020

42.1.23 19.1.23

CCF(N)

Jeans 1



"Pro Active and Responsive facilitation by Interactive, Virtuous and Environmental Singlewindow Hub"

Ministry of Environment, Forest and Climate Change Government of India



District Collector Configuration - Add new proposals upto 14 july 2014 - Update Proposals, Received Upto 31-12-2011 - Miscellaneous - Downloads - Upload \ Publish Documents - Others -

3:42:31 PM

Reports - Processing of Proposals received on or after 15 July 2014 - Change in Part-I & II before Stage-I Update Notification Status of CA Land Processing of FC Proposals received after 28th June 2012

Final Report for Form-A			lotal:	15692210/-				Challan Generated On Transaction Date	:20 Dec 2021 :22 Dec 2021	
Final Report for Form-B	ort for Form-B		CA: PCA:	26442021/-, 0/-,	Addl CA : CAT :	0/- 0/-	Paid	Fund Demand Verified by Nodal Officer On	:01 Nov 2021	Demand Letter
Final Report for Form-C State wise report of Withdrawn Proposals			Safety Zone: NPV: Total :	0/- , 2125252/- , 28567273/-	Addl PA :	0/-	Faid	Bank Name Mode of Payment Challan Generated On Transaction Date	:Union Bank Of India :Union Bank Of India (Challan) :03 Nov 2021 :18 Nov 2021	Generated Challan
FP/DL/ROAD/49252/2020 ROAD Development of Urban Extension Road-II NH-344M from Design Km 0+000 at NH-1 Intersection (Km 23+800, near Bankoli village) to Design Km 38+111 near Sector 24, Dwarka in the state of NCT Delhi	AD492522020496	28 Sep 2021	CA: PCA: Safety Zone: NPV: Total :	606247212/-, 0/-, 0/-, 48671819/-, 654919031/-	Addl CA : CAT : Addl PA :	0/- 0/- 0/-	 Paid	Fund Demand Verified by Nodal Officer On Bank Name Mode of Payment Challan Generated On Transaction Date	:04 Oct 2021 :Union Bank Of India :NEFT/RTGS (Challan) :04 Oct 2021 :06 Oct 2021	Demand Letter Generated Challan

Project Name Development of Urban Extension Road-II (UER-II) NH-344M from Design Km 0+000 at NH-1 Intersection (Km 23+800, near Bankoli village) to Design Km 38+111 near Sector 24, Dwarka in the state of NCT of Delhi under Bharatmala Pariyojana: Deemed Forest to be diverted (District North, West and South West)

Forest Proposal No. FP/DL/ROAD/49252/2020

UNDERTAKING

This is to undertake that additional amount of the NPV of the diverted forest land, if any, becoming due after finalization of the same by the Hon'ble Supreme Court of India shall be deposited by User Agency on receipt of the report from the Expert Committee and demand note from Forest Department.

Date: - 8/10/2021

Place:- Dwarka

Project Director

National Highways Authority of India

PID De War kennise terti De Unit National Highways Authority of India Dwarka, New Delhi



GOVERNMENT OF NCT OF DELHI OFFICE OF THE DISTRICT MAGISTRATE (SOUTH WEST) OLD TERMINAL TAX BUILDING, KAPASHERA, NEW DELHI - 110037

F. No. DM/SOUTH WEST/2021-22/43 994

Dated: 12 08 2021

FORM-I (for linear projects)

TO WHOM SO EVER IT MAY CONCERN

In compliance of the Ministry of Environment & Forests (MoEF), Government of India's letter No. 11-9/98 FC (pt.) dated 28th October 2014, it is certified that 17.0998 Ha. of forest land proposed to be diverted in favour of National Highways Authority of India, Project Implementation Unit, Dwarka, 201 E/A, 2nd Floor, D-21 Corporate Park, (Near Sector-8 Metro Station), Sector-21, Dwarka New Delhi 110075 "Development of 6 lane NH-344M (Urban Extension Road-II) from NH-1(old) intersection at km 23 of NH-1 till sector 24 Dwarka in the state of Delhi" in South West District falls within jurisdiction village: Chhawala, Dindarpur, Tajpur Khurd, Roshanpura, Nangli Sakrawati, Dichaon Kalan, Dhulsiras, Najafgarh, Masoodabad in taluk Najafgarh, Kapashera & Dwarka.

It is further certified that the deemed forest land proposed to be diverted is plantation which was notified as "Forest" less than 75 years prior to the 13th day of December 2005 and is located in villages having no recorded population of Scheduled Tribes, as per the Census 2001 and the Census 2011.

(DR. NAVEEN AGGARWAL, IAS)
DISTRICT MAGISTRATE
SOUTH WEST DISTRICT

Dr. Naveen Aggarwal, 148
District Magistrat
South West District
Cover of No Lot Defice
Old Terminal Tax Building
Kapashera, No. 3 Oath, 119037

Annexure-5

GOVT OF NCT OF DELHI DEPARTMENT OF FOREST & WILDLIFE OFFICE OF THE DY. CONSERVATOR OF FOREST(WEST) WEST FOREST DIVISION, MANDIR LANE, NEW DELHI-110060

Name of the Project: Proposal for diversion of 17.0098 Ha. Forest land falls in jurisdiction of West Forest Division for construction of UER-II.

Parivesh Id No:FP/DL/Road/49252/2020

Stage-l approved by MoEF & CC Jaipur vide letter No.8B/Delhi/06/06/2021 Dated 28/9/2021

Certificate

It is to certify that no work has been carried out in Violation of Forest Conservation Act, 1980 by the User Agency on the above cited proposal.

(NAVNEET KUMAR SRIVASTAVA)

Dy. Conservator of Forests

West Forest Division Erree Officer Dy. Conservator Division West Forests Division Department of Forests & Wildlife Govt. of Not of Delhi Mandir Lane, New Delhi-07

Place: New Delhi. Date: 20/1/2022

GOVT. OF NCT OF DELHI DEPARTMENT OF FOREST AND WILD LIFE OFFICE OF THE DEPUTY CONSERVATOR OF FORESTS NORTH FOREST DIVISION, MGICCC, BAKOLI, ALIPUR, NEW DELHI-110036

Full Title of Project: Development of Urban Extension Road-II NH-344M from Design

Km 0+000 at NH-1 Intersection (Km 23+800, near Bankoli village) to Design Km 38+111 near Sector 24, Dwarka in the state of NCT

Delhi

Proposal No.:

FP/DL/ROAD/49252/2020

Date of Proposal:

02.09.2020

CERTIFICATE

It is to certify that no work has been carried out in violation of Forest Conservation Act, 1980 by the User Agency in the above cited proposal.

(VIPUL PANDEY)
Dy. Conservator of Forests
DN Othe Forest Division
North Forest Division
Govt. of NOT of Delhi

MGICCC, Alipur, Bekhtawarpur Road Bakoli, Delhi-110036

Place: New Delhi Date: 20/12/2021