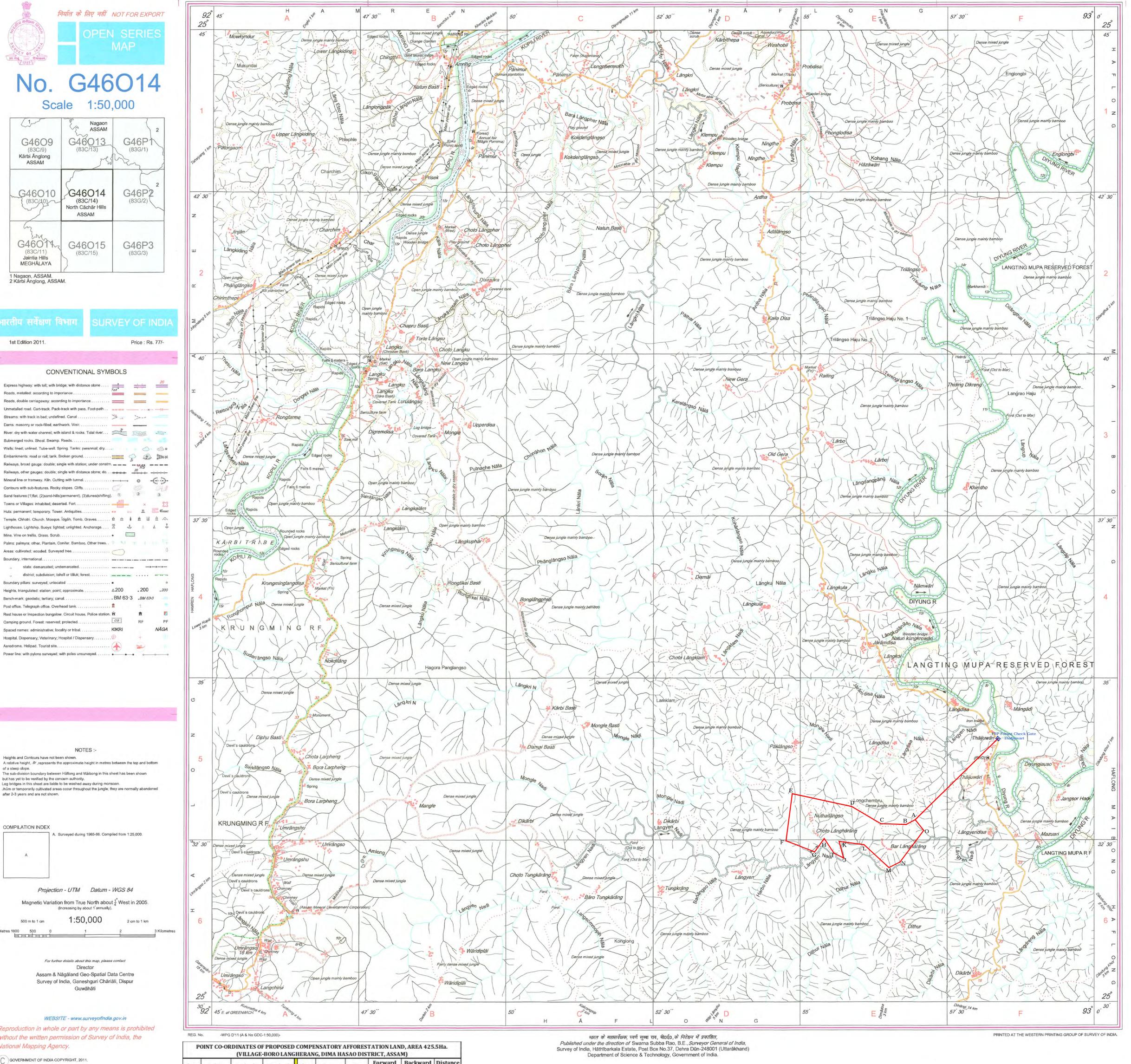
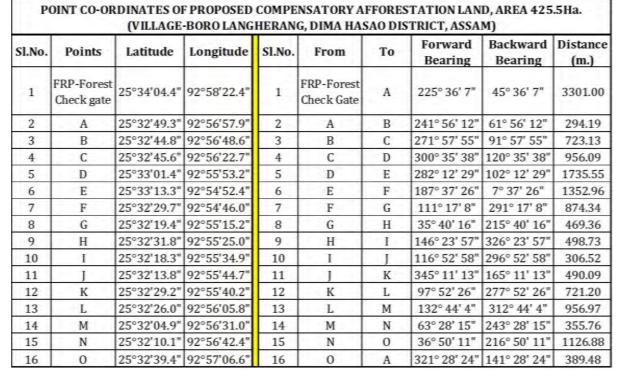
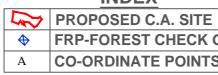


ASSAM

MAP SHOWING COMPENSATORY AFFORESTATION LAND OVER AN AREA OF 425.5 Ha. AT VILLAGE-BORO LANGHERANG, DIMA HASAO DISTRICT, ASSAM







INDEX

FRP-FOREST CHECK GATE, THAIJUWARI A CO-ORDINATE POINTS OF C.A. LAND

> AUTHORISED SIGNATORY CCIL, UMRANGSO



M/S CALCOM CEMENT INDIA LTD. **NEW UMRANGSHU LIMESTONE MINE** NEAR VILLAGE - NEW UMRANGSO, DISTRICT - DIMA HASAO , ASSAM

