

(Shashi Paul Sharma)  
Project Manager/Elect.  
DFCCIL, Ambala

परियोजना प्रबन्धक/विद्युत  
एफ सी सी आई एल, अम्बाला छावनी  
Project Manager/Elect.  
DFCCIL, Ambala Cantt



# GEO- REFERENCED SURVEY OF INDIA TOPOSHEET MAP SHOWING FOR REQUIRED FOREST

LAND COORDINATE WITH PROPOSED 132 KV D/C Jagadhari TSS (DFCCIL) Talheri TSS (DFCCIL) Line


Crossing SH YAMUNA NAGAR- RADAUR at DAMLA ( Location No 16/0 to 17/0)

Forest Division : Yamuna Nagar

Full title of the Project:- "Construction of 132 kV D/C Jagadhari TSS (DFCCIL) - Talheri TSS (DFCCIL) Line

District Yamuna Nagar (Haryana)

Segment-1



NOT FOR EXPORT

OPEN SERIES MAP

No. H43L4

Scale 1:50,000

H43K15

H43L3

H43L7

H43K16

H43L4

H43L6

H43Q13

H43R1

H43R5

1 Panchkula, HARYANA

2 Simla, HIMACHAL PRADESH

भारतीय सर्वेक्षण विभाग

SURVEY OF INDIA

1st Edition 2007.

Price : Rs. 50/-

CONVENTIONAL SYMBOLS

Express highway with toll with bridge with distance stone

Roads, metalled: according to importance

Unmetalled road, Cart-track, Pack-track with pass, Foot-path

Stream, with track in bed, unforded, Canal

River, dry with water channel, with bridge & rock, Tidal river

Well: lined, unlined, Tube-well, Spring, Tank, perennial, dry

Enbankment: road or rail, tank, Broken ground

Railways, broad gauge, double, single with station, under construction

Miscellaneous: other gauges, double, single with distance stone, do

Contours with side-hills, Rocky, Scattered, Open area

Sand features: (Shaded) Hills (unshaded), (Shaded) Hills

Towns or Villages: unshaded, shaded, Fort

Habitat: permanent, temporary, Tower, Antenna, etc.

Temple, Church, Mosque, Ghat, Tomb, Grave, etc.

Lighthouse, Lightship, Buoy, Lighted, unlighted, Anchorage

Mine: View on traffic, Open, Shaded

Police station, Police office, District, Sub-division, etc.

Area: cultivated, wooded, Surveyed, etc.

Boundary: international, etc.

Height: triangulation station, point, approximate

Spot height: elevation, etc.

Post office, Telegraph office, etc.

Post house or inspection bungalow, Check house, Police station, etc.

Camping ground, Forest: reserved, protected

Speed names: administrative, locality or tribal

Hospital, Dispensary, Veterinary hospital, etc.

Airborne, Helipad, Tourist site

Power line: with poles surveyed, with poles unsurveyed

REFERENCE

NW 73

National Highway No. 73

NOTES

Heights are in metres and shown Indian mean sea level

Contours are spot heights

A relative height 4-10 metres is shown by the top and bottom of a steep slope

Tide gauge shown (1/10) in this area usually contains water from July to March

Tube-wells are numerous throughout the sheet, only the important ones have been shown

Unmetalled roads and cart-tracks in this sheet are generally metalled in dry season. Permission to use these roads is required from the irrigation authorities

Canal distance stones are 1000 feet apart and every fifth existing stone is shown

The area adjoining the Yamuna River is liable to change owing to continual fluctuation in the course of the river

3,000 are reproduction stones of British Ordnance Survey are shown as tertiary bench-marks (Photo: 4/79, 4/80, 277-1)

COMPLETION INDEX

A. Surveyed during 1950-55. Updated for major details during 2005-06.

Projection - UTM Datum - WGS 84

Magnetic Variation from True North about 1° East in 2000. (Increasing by about 2° annually)

1:50,000

500 m to 1 cm

2 cm to 1 km

CONTOUR INTERVAL 10 METRES

For further details about this map, please contact:  
Director  
Haryana Geo-Spatial Data Centre  
Survey of India, Sector 32 A  
Chandigarh  
Fax : 0172 - 2904671

www.surveyofindia.gov.in

Reproduction in whole or part by any means is prohibited without the written permission of Survey of India, the National Mapping Agency.

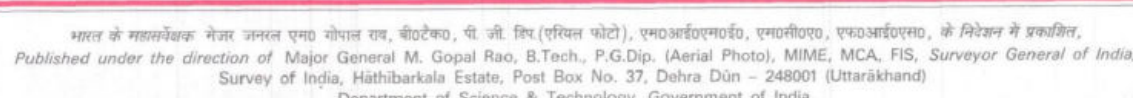
(Shashi Paul Sharma)  
Project Manager/Elect.  
DFCCIL, Ambala  
परियोजना प्रबन्धक/विद्युत  
एफ सी सी आई एल, अम्बाला कान्टी  
Project Manager/Elect.  
DFCCIL, Ambala Cantt

भारत के सर्वेक्षण विभाग द्वारा तैयार किया गया है, सर्वेक्षण, वी. जी. सि. (पॉलिमर प्रोसेस), एरोनॉटिकल, एरोनॉटिकल, एरोनॉटिकल, के प्रिंटिंग के द्वारा।  
Published under the direction of Major General M. Gopal Rao, B.Tech., P.G.Dip. (Aerial Photo), MME, MCA, FIS, Surveyor General of India,  
Survey of India, Mithankhurd Estate, Post Box No. 37, Dehra Dun - 248001 (Uttarakhand)  
Department of Science & Technology, Government of India.

PRINTED AT THE WESTERN PRINTING GROUP OF SURVEY OF INDIA.



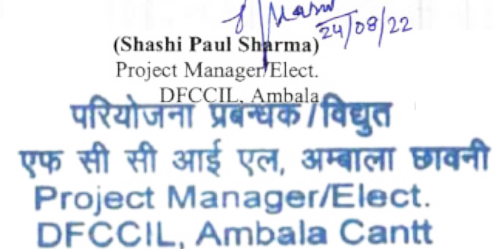
### Segment-1



परियोजना प्रबन्धक/विद्युत  
एफ सी सी आई एल, अम्बाला छावनी  
Project Manager/Elect.  
DFCCIL, Ambala Cantt

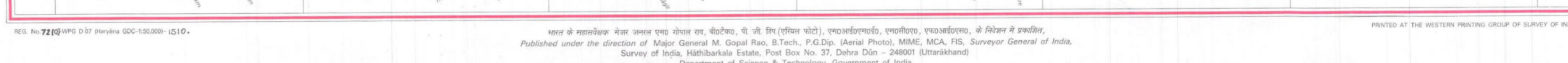


### Segment-1



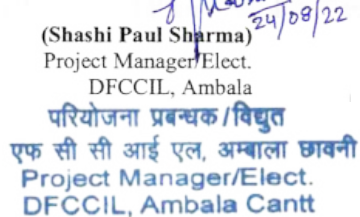


## Segment-1





## Segment-1





### Segment-1



## Segment-1