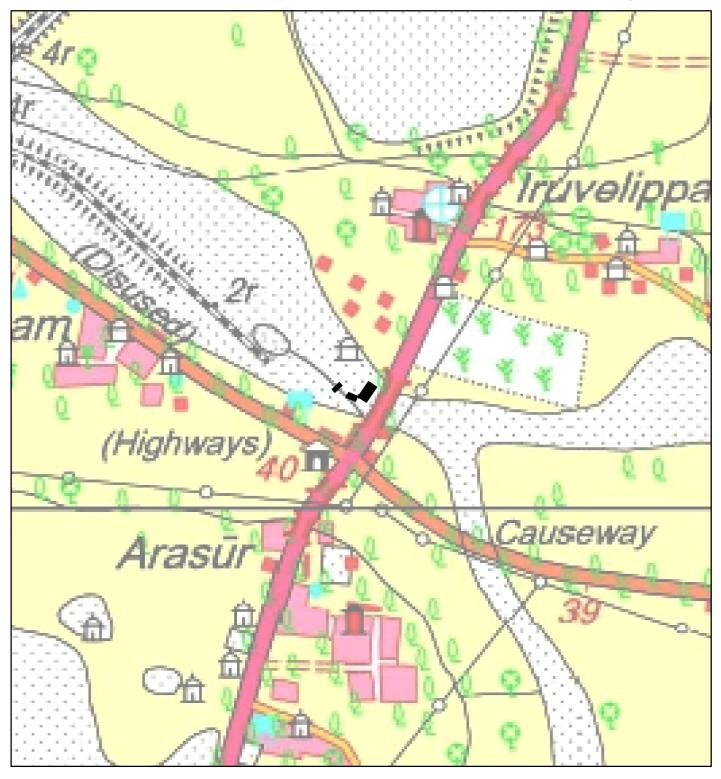
SI Sheet Location map of Construction of Bed Dam LS 24600 mt, South Malattar HS LS 24400 m and Sirugrammam HS LS 24300 m works across Malattar River bed nearby Arasur village

in Villupuram District (Iruvelpattu R.F.)

PART - A 1 centimeter = 120 meters



Executive Engineer, WRD. Lower Pennaiyar Basin Division, Villupuram-605 602.

Proposed area

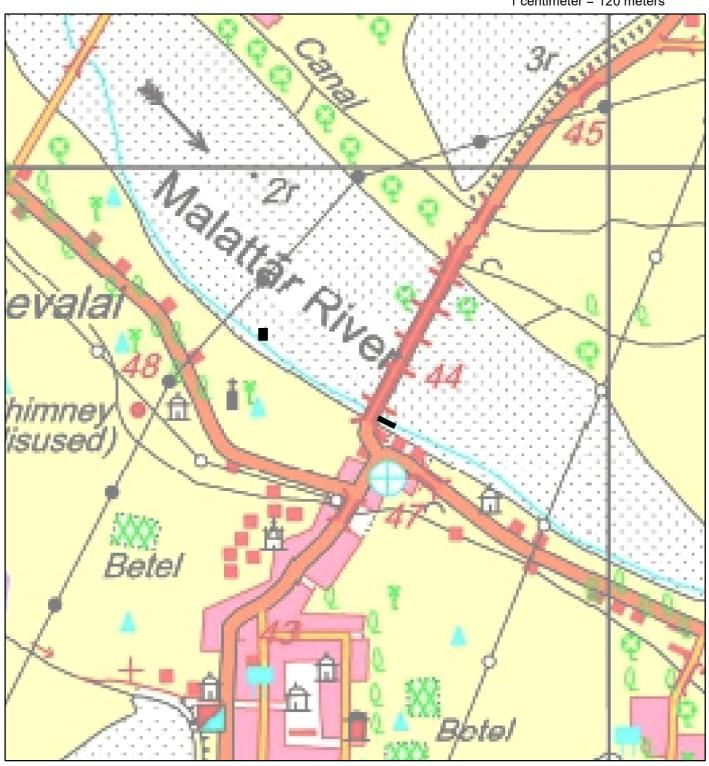
SI Sheet location map of Retaining wall LS 17100 m and Kannarampattu HS LS 16800 m works across Malattar River bed nearby Thiruvennainallur Village in Villupuram District.

(Thiruvennainallur R.L.)

PART - B



1 centimeter = 120 meters



Executive Engineer, WRD. Lower Pennaiyar Basin Division, Villupuram-605 602.



SI Sheet location map of Reconstruction of existing culvert LS 15630 m and construction of retaining wall LS 15650 m across Malattar River bed Forest Areas

on Thiruvennainallur- Mazhavarayanur road near Mazhavarayanur village in Villupuram District.

(T. Edaiyur R.F.)

PART - C

1 centimeter = 100 meters

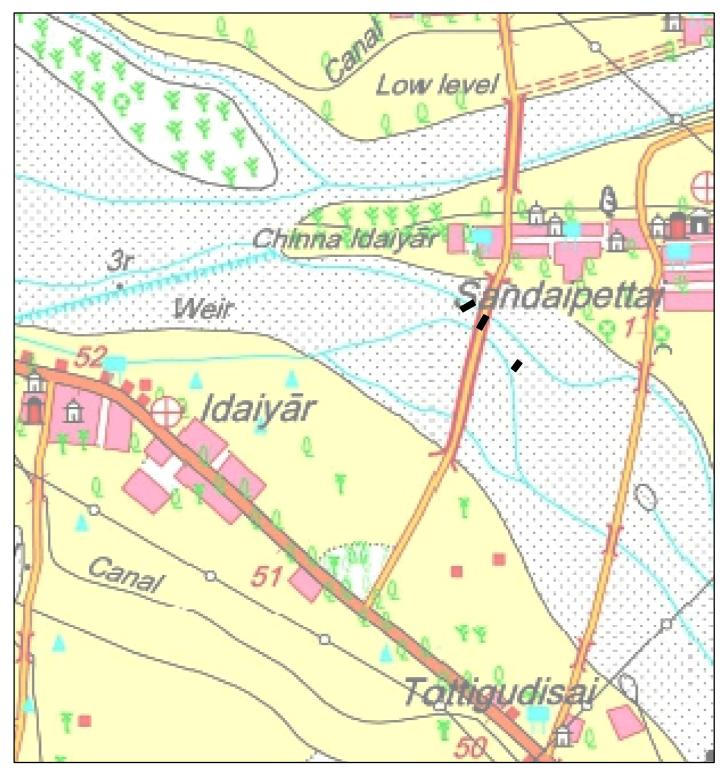




SI Sheet location map of Reconstruction works of existing Emappur HS LS 13490 m and existing culvert LS 13245 m and construction works of Mazhavarayanur HS LS 13200 m across Malattar Riverbed Forest Areas in Villupuram District

(T. Edaiyur R.F.)

PART - D 1 centimeter = 142 meters



Executive Engineer, WRD. Lower Pennaiyar Basin Division, Villupuram-605 602.

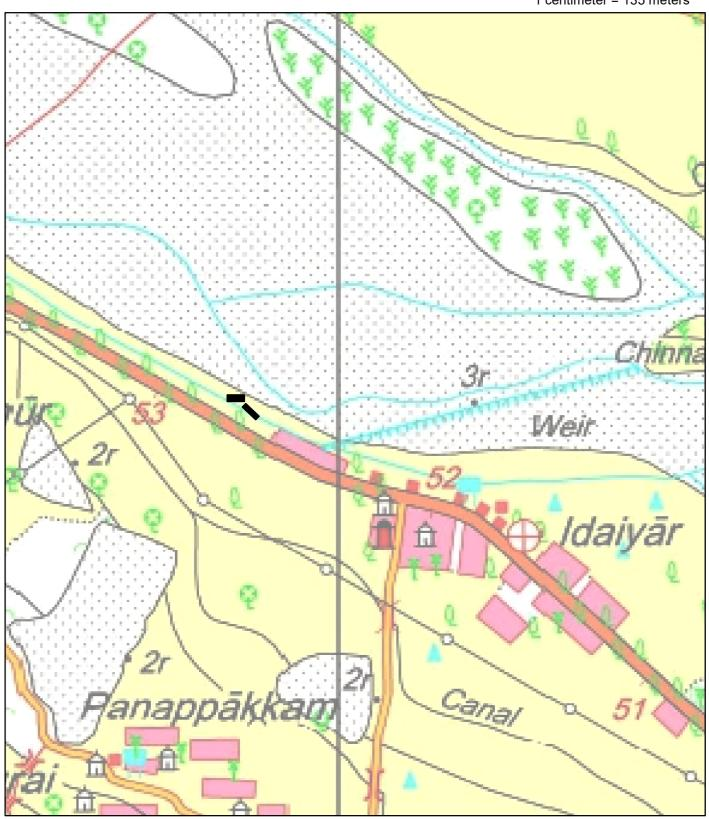
Proposed area

SI Sheet location map of Construction of Retaining wall LS 10910 m and repairing of existing drop No. 3 LS 10910 m across Malattar River bed Forest Areas nearby Idaiyur village in Villupuram District

(T. Edaiyur R.F.)

PART - E

1 centimeter = 135 meters



M. B27~ /2014 | 3 Executive Engineer, WRD. ..., Lower Pennaiyar Basin Division, Villupuram-605 602.

Proposed area