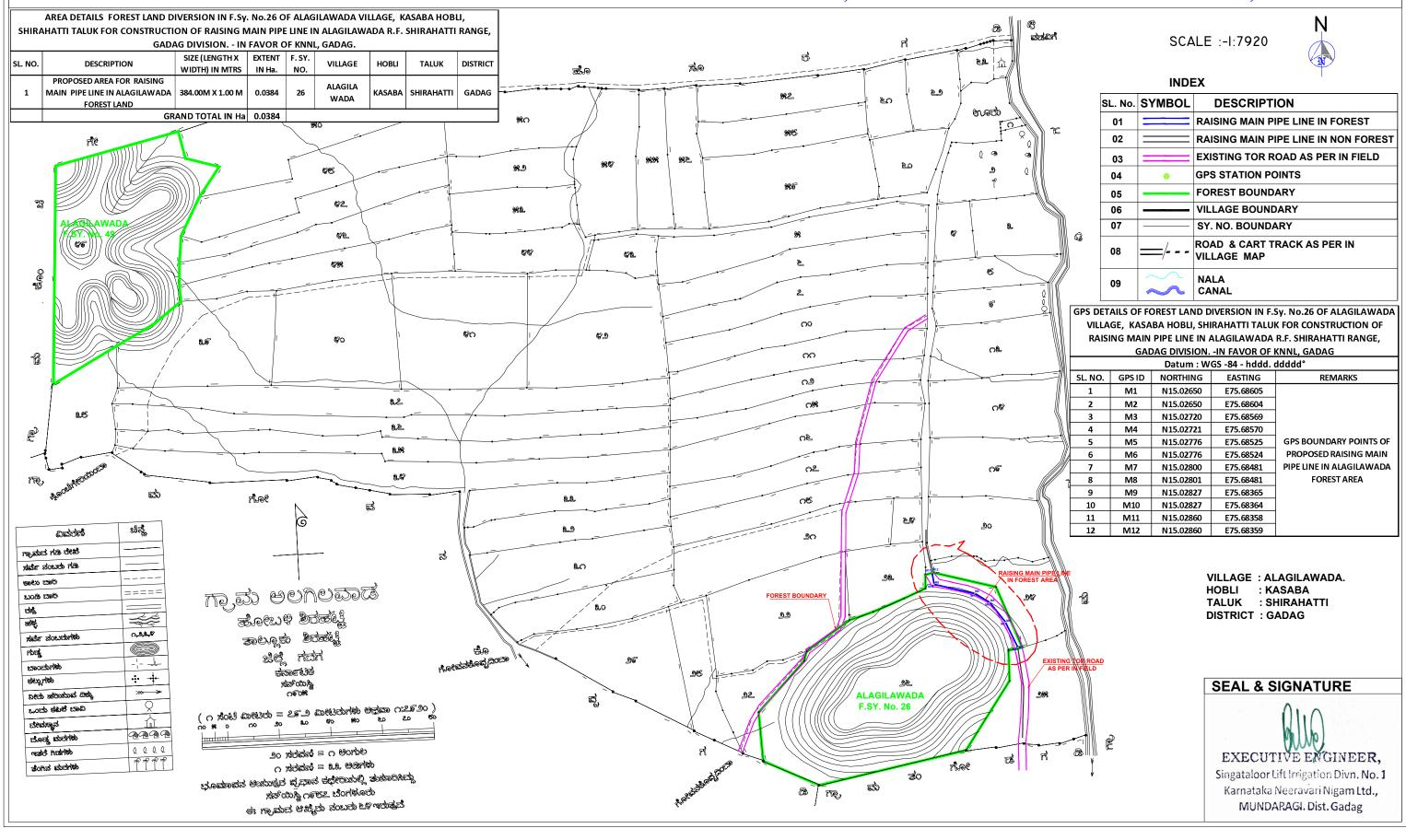
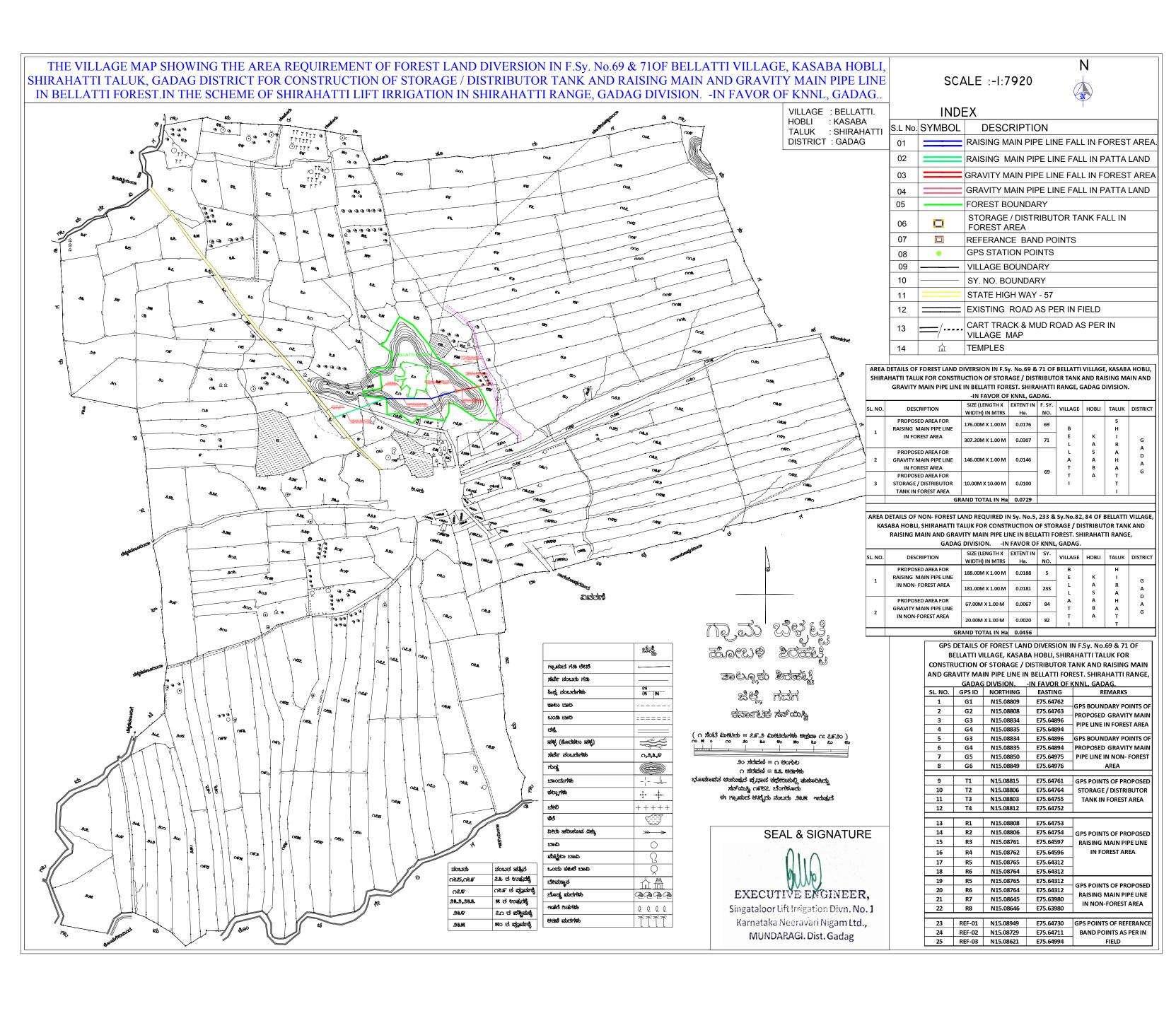
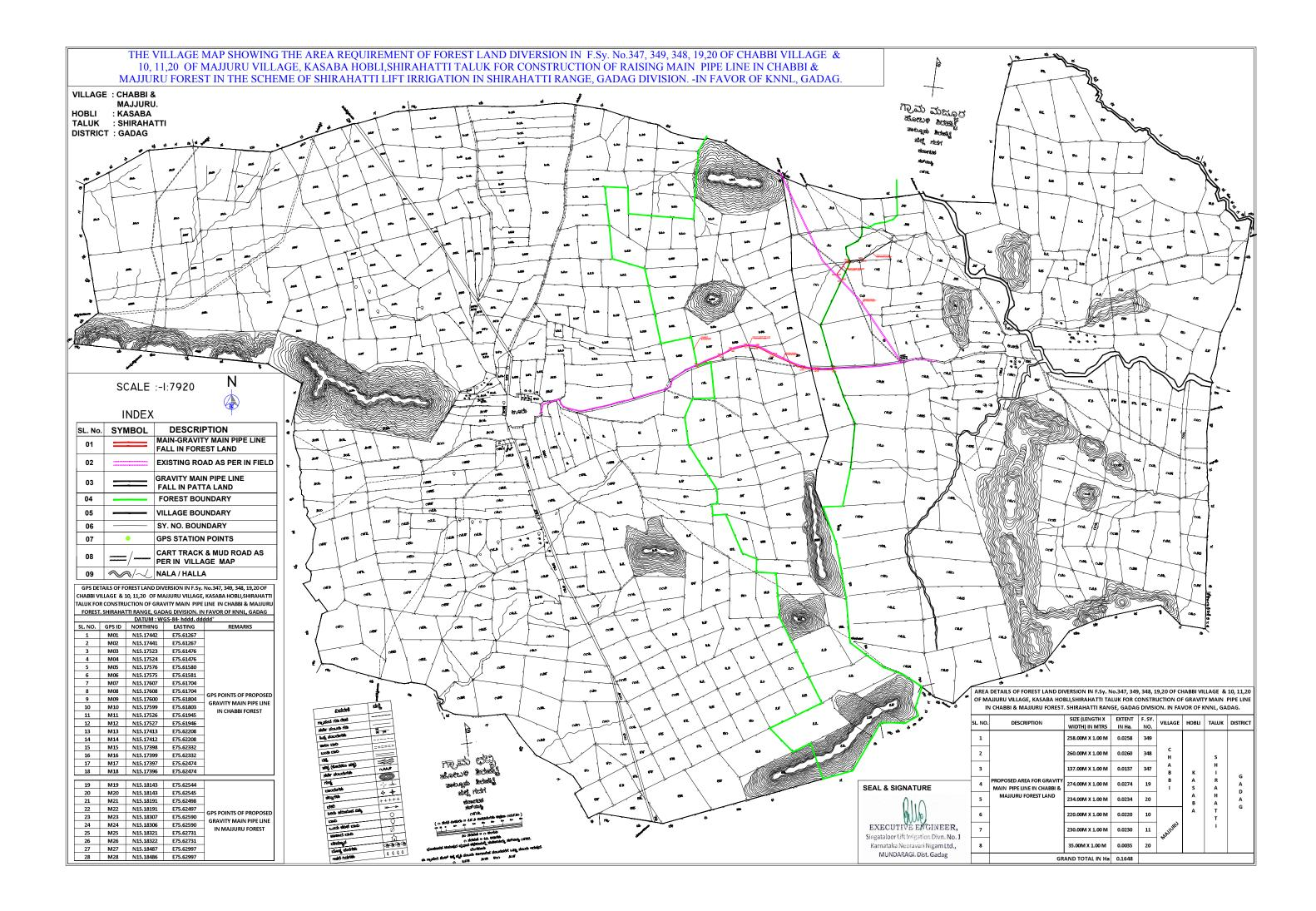
THE VILLAGE MAP SHOWING THE AREA REQUIREMENT OF FOREST LAND DIVERSION IN F.Sy. No. 26 OF ALAGILAWADA VILLAGE, KASABA HOBLI, SHIRAHATTI TALUK, GADAG DISTRICT FOR CONSTRUCTION OF RAISING MAIN PIPE LINE IN ALAGILAWADA R.F. IN THE SCHEME OF SHIRAHATTI LIFT IRRIGATION IN SHIRAHATTI RANGE, GADAG DIVISION. -IN FAVOR OF KNNL, GADAG.







THE VILLAGE MAP SHOWING THE AREA REQUIREMENT OF FOREST LAND DIVERSION IN F.Sy.No.168, 32, 50, 49 & 48 OF DEVIHALA VILLAGE, KASABA HOBLI, SHIRAHATTI TALUK, GADAG DISTRICT FOR CONSTRUCTION OF STORAGE / DISTRIBUTOR TANK WITH INSPECTION PATH & RAISING MAIN & GRAVITY MAIN PIPE LINE IN DEVIHALA R.F. IN THE SCHEME OF SHIRAHATTI LIFT IRRIGATION IN SHIRAHATTI RANGE, GADAG DIVISION. -IN FAVOR OF KNNL, GADAG. **VILLAGE: DEVIHALA** SCALE :-I:7920 HOBLI : KASABA : SHIRAHATTI **TALUK INDEX DISTRICT: GADAG** SYMBOL **DESCRIPTION** S.L No. MAIN-RAISING MAIN PIPE LINE FALL 01 IN FOREST LAND **SUB-RAISING MAIN / GRAVITY MAIN PIPE** ೭೧ 02 65E_ LINE FALL IN FOREST LAND RAISING MAIN / GRAVITY MAIN PIPE LINE 03 298 **FALL IN PATTA LAND** CONNECTIVITY ROAD BETWEEN TANK ೭೨ 04 TO EXISTING CC ROAD IN FOREST AREA STORAGE / DISTRIBUTOR TANK WITH 990. **E** 2 05 **%**_9 **INSPECTION PATH IN FOREST AREA** 06 **FOREST BOUNDARY** \$€ **VILLAGE BOUNDARY** 07 €9 **E**65 20 2 SY. NO. BOUNDARY 80 ඉෆ REFERANCE BAND POINTS 09 **GPS STATION POINTS** 10 20 **F**\$ **CART TRACK & MUD ROAD AS PER IN** ೬೧ 11 VILLAGE MAP ෯ 6.29 12 **EXISTING CC ROAD IN FOREST AREA** 13 **STATE HIGH WAY - 45** GPS DETAILS OF FOREST LAND DIVERSION IN F.Sy. No.168, 32, 50, 49 & 48 OF DEVIHALA VILLAGE, KASABA HOBLI, SHIRAHATTI TALUK FOR CONSTRUCTION OF 22 **_9**68 STORAGE / DISTRIBUTOR TANK WITH INSPECTION PATH & RAISING MAIN AND 22 GRAVITY MAIN PIPE LINE IN DEVIHALA FOREST, SHIRAHATTI RANGE, 8.65 GADAG DIVISION. -IN FAVOR OF KNNL, GADAG. DATUM: WGS-84- hddd. ddddd° 28 රීර SL. NO. GPS ID NORTHING REMARKS EASTING R/D-1 N15.11656 E75.61822 26 N15.11654 E75.61823 **GPS BOUNDARY POINTS O** R/D-2 62 PROPOSED RAISING MAIN R/D-3 N15.11633 E75.61772 PIPE & GRAVITY MAIN PIPE ø R/D-4 N15.11635 E75.61770 த்த 5 R/D-5 N15.11575 E75.61620 6 R/D-6 N15.11573 E75.61620 N15.11579 E75.61618 GPS POINTS OF STORAGE / T1 DISTRIBUTOR TANK WITH റஉ N15.11569 E75.61622 റേട്ര 8 T2 റജ 9 T3 N15.11564 E75.61612 INSPECTION PATH IN 10 T4 N15.11574 E75.61608 FOREST LAND റാച് 11 R1 N15.11567 E75.61619 12 N15.11566 ೧೬೧ R2 E75.61616 ಕರ್ನಾಟಕ റാറ **GPS POINTS OF** N15.11550 13 R3 E75.61616 7.00 A CONNECTIVITY ROAD R4 14 N15.11550 E75.61619 ೧೯೦೬ FROM TANK TO EXISTING (0#<u>&</u>) N15.11518 15 R5 E75.61602 CC ROAD 16 N15.11519 E75.61599 R6 IN FOREST LAND 17 R7 N15.11483 E75.61599 *ඩක්ත්*ස් ಚಿನ್ದ 18 N15.11486 E75.61602 റററ ಗ್ರಾಮದ ಗಡಿ ರೇಖೆ ಲಕ್ಷ್ಮಕಷ್ಟರದಿಂದ 19 R9 N15.11478 E75.61639 ೧೬೨ ಸರ್ವ ನಂಬರು ಗಡಿ 20 R10 N15.11476 E75.61640 21 REF-01 N15.12044 E75.61136 **GPS POINTS OF REFERANCE** ======= BAND POINTS AS PER IN N15.11936 E75.61439 22 REF-02 റല്ല 23 REF-03 N15.11536 E75.61831 ം//ംഗ്രം ് ೧೬೪ 24 M01 N15.12917 E75.61189 ಸರ್ವೆ ನಂಬರುಗಳು GPS POINTS OF PROPOSED ೧ಚಿ ೧,೨,೩,೪ 25 M02 N15.12917 E75.61188 **RAISING MAIN PIPE LINE** బక్కి ററട / ಊಡು 26 M03 N15.13436 E75.60862 IN FOREST ಬಾಂದುಗಳ റല്പുള 27 M04 N15.13437 ಕಲ್ಲುಗಳ ′ ପଞ୍ଚଳ റീറേ റൂം AREA DETAILS OF FOREST LAND DIVERSION IN F.Sy. No.168, 32, 50, 49 & 48 OF DEVIHALA VILLAGE, <u>..</u> KASABA HOBLI, SHIRAHATTI TALUK FOR CONSTRUCTION OF RAISING MAIN AND GRAVITY MAIN PIPE LINE റ&೭ 2500 റഴൂ ୦୫୯ ++++ റ&ട IN DEVIHALA FOREST. SHIRAHATTI RANGE, GADAG DIVISION. IN FAVOR OF KNNL, GADAG റച്ചീ റച്ചിട്ര SIZE (LENGTH X EXTENT IN F. SY. VILLAGE HOBLI TALUK DISTRICT SL. NO. DESCRIPTION ೧೪೬ റ&& Should WIDTH) IN MTRS PROPOSED AREA FOR RAISING වೀರು ಹರಿಯುವ ಏಕ್ಕು B MAIN & DISTRIBUTOR MAIN IPE LINE IN DEVIHALA FORES හැක 0 PROPOSED AREA FOR ಮೆಟ್ಟೆಲು ಬಾವಿ O&F STORAGE / DISTRIBUTOR TANK 12.00M X 12.00 M 0.0144 ಒಂದು ಕಟಲೆ ಬಾವಿ WITH INSPECTION PATH IN DEVIHALAFOREST LAND ದೇವಸಾನ ದೊಡ್ಡ ಮರಗಳು CONNECTIVITY ROAD FROM 2222 137.00M X 3.00 M TANK TO EXISTING CC ROAD ಇತರೆ ಗಿಡಗಳು 2 2 2 2 IN DEVIHALA FOREST LAND ತೆಂಗಿನ ಮರಗಳು GRAND TOTAL IN Ha 0.0995 ೧೪೧ PROPOSED AREA FOR 102.00 M X 1.00 M 0.0102 32 GRAVITY MAIN PIPE LINE 353.00 M X 1.00 M 0.0353 50 **SEAL & SIGNATURE** IN DEVIHALA FOREST LAND 66.00 M X 1.00 M 0.0066 49 151.00 M X 1.00 M 0.0151 48 GRAND TOTAL IN Ha 0.0672 AREA DETAILS OF NON-FOREST LAND REQUIRED FOR IN Sy. No.12 OF DEVIHALA VILLAGE,KASABA HOBLI, SHIRAHATTI TALUK FOR CONSTRUCTION OF RAISING MAIN AND GRAVITY MAIN PIPE LINE IN DEVIHALA FOREST. SHIRAHATTI RANGE, GADAG DIVISION. -IN FAVOR OF KNNL, GADAG
DESCRIPTION SIZE (LENGTH X EXTENT IN SY. VILLAGE HORLI T EXECUTIVE ENGINEER, DESCRIPTION VILLAGE HOBLI TALUK DISTRICT WIDTH) IN MTRS Ha. NO. Singataloor Lift Irrigation Divn. No. 1 PROPOSED AREA FOR RAISING MAIN & DISTRIBUTOR MAIN Karnataka Neeravari Nigam Ltd., 0.00M X 2.50 M 0.0150 PIPE LINE IN DEVIHALA FORES MUNDARAGI. Dist. Gadag GRAND TOTAL IN Ha 0.0150

THE VILLAGE MAP SHOWING THE AREA REQUIREMENT OF FOREST LAND DIVERSION IN F.Sy. No.198,199, 189, 187, 186, 185.191, 211, 212, 214 OF ETAGI VILLAGE & & F.Sv. No22 OF TANGOD VILLAGE, KASABA HOBLI, SHIRAHATTI TALUK, GADAG DISTRICT FOR CONSTRUCTION OF RAISING MAIN & GRAVITY MAIN PIPE LINE IN ETAGI & TANGOD R.F. IN THE SCHEME OF SHIRAHATTI LIFT IRRIGATION IN SHIRAHATTI RANGE, GADAG DIVISION. -IN FAVOR OF KNNL, GADAG. AREA DETAILS OF FOREST LAND DIVERSION IN F.Sy. No.199, 189, 187, 186, 185 & F.Sy. No.191 OF ETAGI VILLAGE VILLAGE : ETAGI & TAN & F.Sy.No.22 OF TANGOD VILLAGE, KASABA HOBLI, SHIRAHATTI TALUK, GADAG DISTRICT FOR CONSTRUCTION TANGOD OF DISTRIBUTORY CHAMBER & RAISING MAIN AND GRAVITY MAIN PIPE LINE IN ETAGI & TANGOD R.F. HOBLI : KASABA SCALE :-1:7920 SHIRAHATTI RANGE, GADAG DIVISION. -IN FAVOR OF KNNL, GADAG TALUK : SHIRAHATTI SIZE (LENGTH X EXTENT IN F. SY. VILLAGE SL. NO. DESCRIPTION HOBLI TALUK DISTRICT **DISTRICT: GADAG** WIDTH) IN MTRS Ha. NO. **INDEX** PROPOSED AREA FOR 3.00M X 3.00 M 0.0009 189 DISTRIBUTORY CHAMBER SL. No. SYMBOL **DESCRIPTION** PROPOSED AREA FOR 199 231.00M X 1.00 M 0.0231 **RAISING MAIN PIPE LINE IN FOREST** 01 **RAISING SUB- MAIN PIPE** 45.00M X 1.00 M LINE IN FOREST LAND 0.0045 189 **GRAVITY MAIN PIPE LINE IN FOREST** 098 237.00M X 1.00 M ೧೭ 0.0237 189 **GRAVITY MAIN PIPE LINE IN NON FOREST** PROPOSED AREA FOR 360.00M X 1.00 M 0.0360 187 **GRAVITY MAIN PIPE** 162.00M X 1.00 M 0.0162 ಗ್ರಾಮ ತಂಗೋಡ 186 D **EXISTING TOR ROAD AS PER IN FIELD** 04 అక LINE IN FOREST LAND 207.00M X 1.00 M 0.0207 185 ಹೋಬಳಿ ಶಿರಹಟ್ಟಿ, **MUD ROAD IN FOREST** 191 05 60.00M X 1.00 M 0.0060 ತಾಲ್ಯೂಕು ಶಿರಹಟ್ಟ 10.00M X 1.00 M 0.0010 198 06 **FOREST BOUNDARY** ಜಿಲ್ಲೆ ಗದಗ 96 PROPOSED AREA FOR 588.00M X 1.00 M 0.0588 9€ 07 VILLAGE BOUNDARY RAISING MAIN PIPE LINE 297.00M X 1.00 M 0.0297 02 IN FOREST LAND 279.00 M X 1.00 M 0.0279 80 SY. NO. BOUNDARY 06 227.00M X 1.00 M 0.0227 214 DISTRIBUTOR CHAMBER IN FOREST LAND 09 GRAND TOTAL IN Ha 0.2712 92 () e PROPOSED AREA FOR 10 RF STONE AS PER IN FIELD RAISING MAIN PIPE LINE 0.0039 22 TANGOD KASABA SHIRAHATTI IN FOREST LAND 11 **GPS STATION POINTS** GRAND TOTAL IN Ha 0.0039 **CART TRACK & MUD ROAD AS PER IN VILLAGE MAP** 88 26 AREA DETAILS OF NON-FOREST LAND REQUIRED FOR IN Sy. No.188 OF ETAGI VILLAGE, KASABA HOBLI, GPS DETAILS OF FOREST LAND DIVERSION IN F.Sy. No.198,199, 26 SHIRAHATTI TALUK, GADAG DISTRICT FOR CONSTRUCTION OF RAISING MAIN AND GRAVITY MAIN PIPE 189, 187, 186, 185.191, 211, 212, 214 OF ETAGI VILLAGE & & F.Sy. No.22 LINE IN ETAGI VILLAGE. -IN FAVOR OF KNNL, GADAG. OF TANGOD VILLAGE. KASABA HOBLI, SHIRAHATTI TALUK FOR CONSTRUCTION OF RAISING MAIN & SUB MAIN AND GRAVITY MAIN PIPE SIZE (LENGTH X EXTENT IN SY. SL. NO. DESCRIPTION VILLAGE TALUK DISTRICT **HOBLI** LINE IN ETAGI & TANGOD R.F. SHIRAHATTI RANGE, GADAG DIVISION. WIDTH) IN MTRS NO. Ha. 90 -IN FAVOR OF KNNL, GADAG. **4** 9 PROPOSED AREA FOR 98. Datum: WGS-84 - hddd. ddddd° **GRAVITY MAIN PIPE** 50.00M X 1.00 M 0.0050 188 ETAGI KASABA SHIRAHATTI GADAG LINE IN PATTA LAND SL.No. GPS ID NORTHING **EASTING** REMARKS GRAND TOTAL IN Ha 0.0050 R1 N14.98269 E75.69780 **୍ଟ** N14.98268 E75.69781 GPS BOUNDARY POINTS OF PROPOSED RAISING MAIN 3 N14.98138 E75.69608 R3 N14.98138 E75.69607 PIPE LINE IN ITAGI FOREST 4 N14.98107 E75.69632 LAND 6 N14.98107 E75.69633 റട്ടു. N14.98108 E75.69634 **GPS POINTS OF** N14.98102 E75.69638 8 DISTRIBUTORY CHAMBER IN 9 N14.98099 E75.69634 **FOREST LAND** 10 N14.98105 E75.69629 11 D1 N14.98103 E75.69630 12 E75.69630 D2 N14.98103 SPS BOUNDARY POINTS OF 13 D3 N14.98054 E75.69488 PROPOSED DISTRIBUTOR GRAVITY MAIN PIPE LINE IN 14 N14.98055 E75.69488 ITAGI FOREST LAND 15 N14.98014 E75.69451 16 N14.98015 E75.69453 17 N14.98014 E75.69451 **GPS BOUNDARY POINTS OF** த்த 18 N14.98015 E75.69453 PROPOSED DISTRIBUTOR 19 N14.97979 E75.69421 GRAVITY MAIN PIPE LINE IN ಗಾಮ ಇಟಗ NON-FOREST LAND 20 D8 N14.97979 E75.69420 ಹೋಬಳಿ ಶಿರಹಟ 21 D7 N14.97979 E75.69421 **GPS BOUNDARY POINTS OF** ತಾಲ್ಲೂಕು ಶಿರಹಟ್ಟೆ 22 D8 N14.97979 E75.69420 PROPOSED DISTRIBUTOR ಜಿಲ್ಲೆ ಗದಗ 23 N14.97527 E75.68854 **GRAVITY MAIN PIPE LINE** ಕರ್ನಾಟಕ IN FOREST LAND 24 N14.97526 E75.68855 25 RF-01 N14.98045 E75.69506 **GPS POINTS OF RF STONE** N14.98001 26 RF-02 E75.69418 AS PER IN FIELD 27 N14.97521 E75.68871 28 M01 N14.97047 E75.70420 29 M02 N14.97046 E75.70419 30 M03 N14.97069 E75.70402 31 M04 N14.97069 E75.70402 32 M05 N14.97339 E75.70131 33 M06 N14.97338 E75.70130 **SEAL & SIGNATURE** N14.97742 E75.69972 34 M07 **GPS DETAILS OF RAISING** ೧೪೨ 35 M08 N14.97742 E75.69973 ÷ + MAIN LINE IN ITAGI & ೧೪೧ 36 M09 N14.97864 E75.69951 TANGOD FOREST LAND 37 M10 N14.97864 E75.69950 ಷನಂ ಸನಂಬರು ಬ**ಳಿ** ೧೨ ಶ ಪಶ್ಚಿಮಕ್ಕೆ 38 N14.98078 E75.69892 M11 ಲ್ಲೂ ೧೨ ಕ **ಪಶ್ಚಿಮಕ್ಕ** EXECUTIVE ENGINEER, 66 39 N14.98079 E75.69892 M12 ಒಂದು ಕಟಕ ಬಾಕ ೯೩ ರ ಧ್ವರವಕ್ಕ E75.69801 40 M13 N14.98244 Singataloor Lift Irrigation Divn. No. 1 ೬ ರ ವಶ್ಚಿದಕ್ಕ 41 M14 N14.98244 E75.69800 Karnataka Neeravari Nigam Ltd., ററർ ററാ ಕ ಪಶ್ಚಿಮಕ್ಕೆ ದೊಡ್ಡ ಮರಗಳು 9999 ಊರು 42 M15 N14.98475 E75.69618 MUNDARAGI. Dist. Gadag .988. ೧೬ ಶ ಪಕ್ಷೇಚಕ್ಕೆ 43 M16 N14.98476 E75.69619

