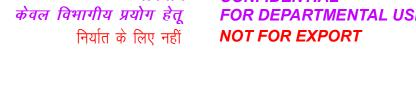

## Map of Land For Compensatory Afforestation under Forest (Conservation) Act,1980 For the Construction of LILO of 400KV Bamnauli Jhatikara T/L at Dwarka







Reference Area Village Boundary

Northern Ridge Boundary

Southern Ridge Boundary Central Ridge Boundary

South Central Ridge Boundary Morphological Ridge Boundary

Wildlife Sanctuary SZ (1km Buffer)

City Forest

Other Plantation Area DFW Plantation

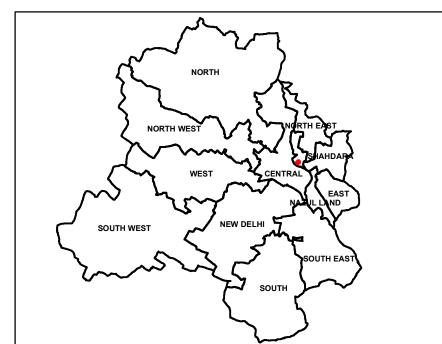
DFW Unclassified Forest DFW Protected Forest Reserved Forest

Notification Year 1994 Notification Year 1996

Notification Year 1991 Notification Year 1986 Notification Year 1987

Notification Year 1988 Notification Year 1959

Notification Year 1975 Notification Year 1947



ADMINISTRATIVE INDEX

## ONLY LIMITED DETAILS HAVE BEEN SHOWN

## 1:1,500

For further details about this map, please contact Managing Director Geospatial Delhi Limited (A Govt. of NCT of Delhi Company) 3rd Level, 'C' Wing, Vikas Bhawan - II, Civil Lines, New Delhi - 110054

Reproduction in whole or part by any means is prohibited without the written permission of GSDL. GSDL is providing the map/data which is generated through technological means and accurate to a particular extent only.

The responsibility of validation lies with the department concerned.

C DELHI GOVERNMENT COPYRIGHT, 2012

