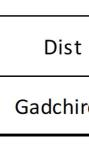
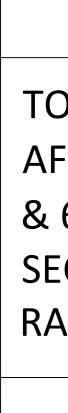



Compensatory Afforestation Land Identified in Lieu Against the Proposal For the Proposed 5th & 6th Lines Between Borivali & Virar Section Mumbai Western Railway











Coordinate Northing and Easting						
SR.NO	LATITUDE	LONGITUDE				
1	20°17'19.58"N	74° 3'15.31"E				
2	20°17'18.86"N	74° 3'36.61"E				
3	20°17'27.14"N	74° 3'45.38"E				
4	20°17'28.45"N	74° 3'16.36''E				
5	20°17'36.03"N	74° 3'22.50''E				
6	20°17'36.32"N	74° 3'46.15"E				

Details Of Proposed Site is as Follows									
Dist	Division	Range	Round	Beat	Name Of Village	Compt.No	Area (Ha)		
adchiroli	Wadsa	Porla	Maregaon	Deloda	Deloda	10	30.00		
COMPENSATORY AFFORESTATION LAND									
NAME OF DRAWING									
TOPOSHEET FOR COMPENSATORY AFFORESTATION LAND FOR PROPOSED 5th & 6th LINES BETWEEN BORIVALI & VIRAR SECTION MUMBAI WESTERN RAILWAY									
PROJECT NAME									
CONSTRUCTION OF 5th & 6th LINES BETWEEN BORIVALI & VIRAR SECTION MUMBAI WESTERN RAILWAY.									
NAME OF THE CLIENT									

MUMBAI RAILWAY VIKAS

CORPORATION

DRN BY CHECK BY

AM

VR

