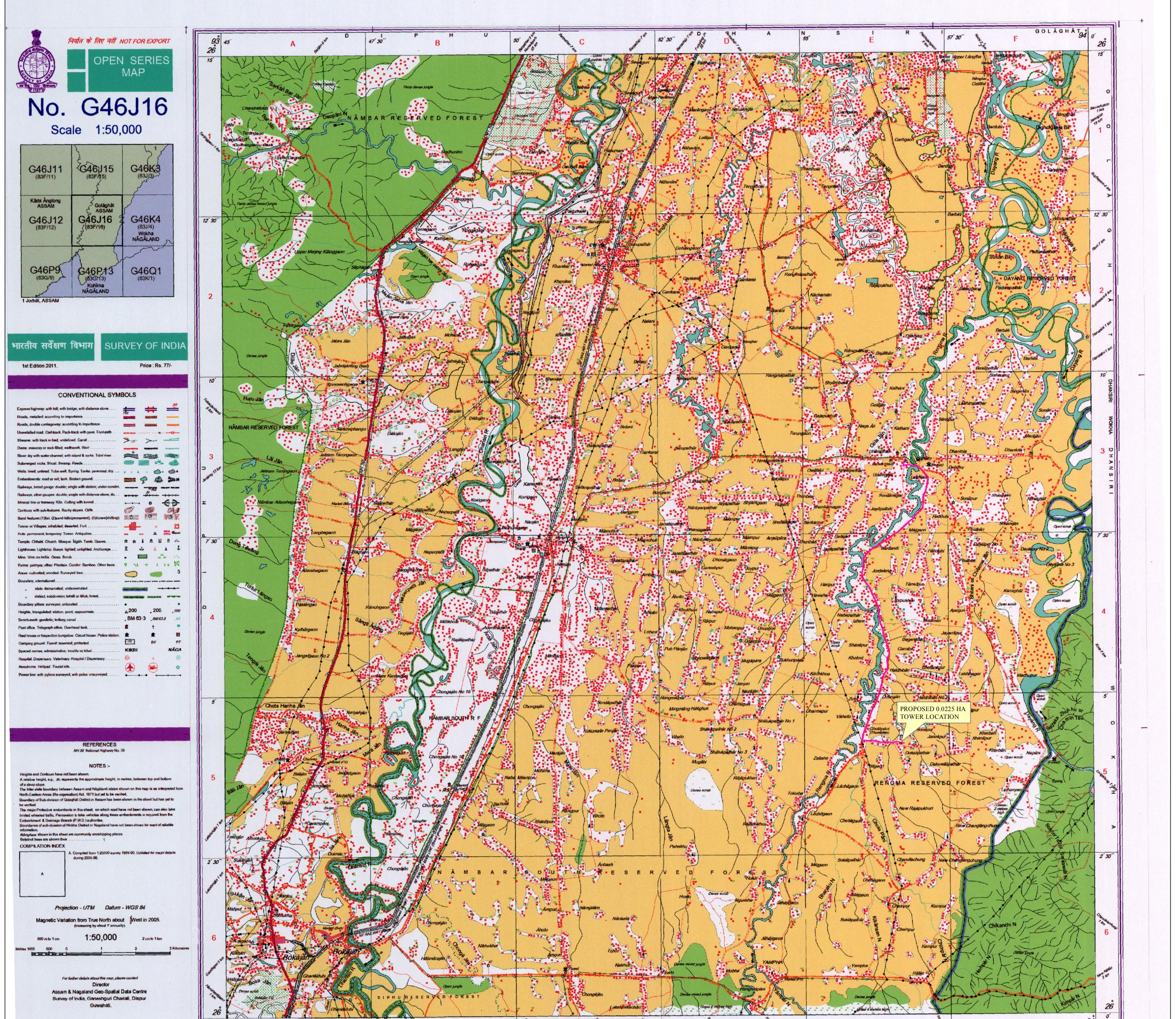
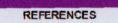

## MAP SHOWING THE PROPOSED 0.0225 HECTARE TOWER LOCATION AREA AT DA-KAWALIPATHAR NO.2 (UASQ14), **RENGMA RESERVE FOREST UNDER GOLAGHAT DIVISION**

SCALE:- 1:50,000







WEBSITE - www.surveyofindia.gov.in Reproduction in whole or part by any means is prohibited without the written permission of Survey of India, the National Mapping Agency.	roduction in whole or part by any means is prohibited out the written permission of Survey of India, the onal Mapping Agency.		H     D						
_egend		TOTAL STATION COORDINATE READINGS							
• TOTAL STATION POINTS OF THE PRO	POSED TOWER LOCATION AREA	TOTAL STATION POINTS	LONGITUDE	LATITUDE	AREA (HA)	NAME OF LOCATION	NAME OF RESERVE FOREST	NAME OF DIVISION	
PROPOSED TOWER LOCATION AREA EXISTING ROAD		1	93° 56' 40.346" E 26° 4' 13.736" N		`, , , , , , , , , , , , , , , , ,				
		2	93° 56' 40.861" E	26° 4' 13.592" N	0.0225	DA-KAWALIPATHAR NO.2 (UASQ14) RENGMA	RENGMA RESERVE FOREST	GOLAGHAT	
		3	93° 56' 40.701" E	26° 4' 13.126" N	0.0225			DIVISION	
		4	93° 56' 40.185" E	26° 4' 13.271" N					