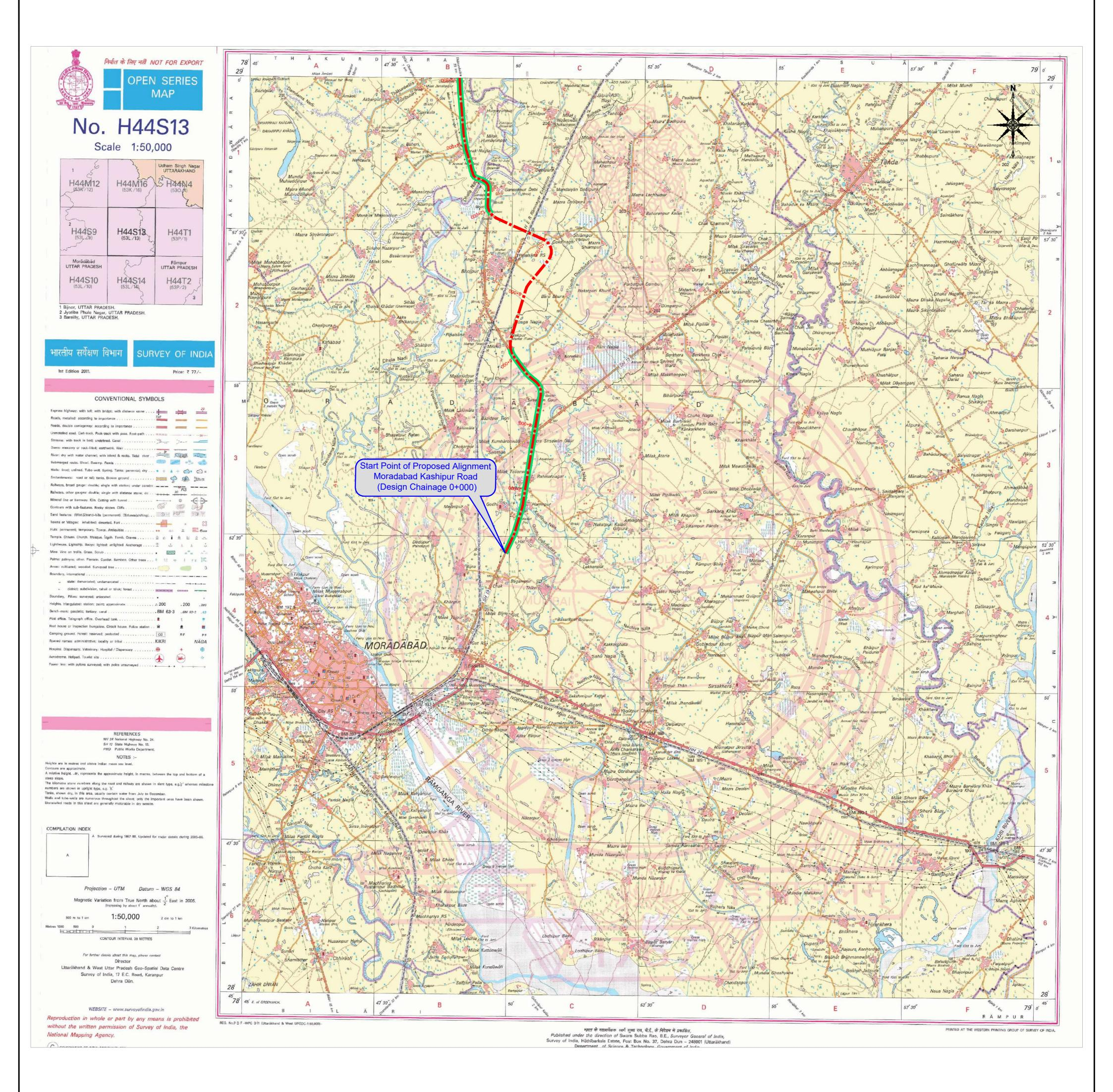

SOI TOPOSHEET SHOWING PROPOSED FOREST LAND (PF) FOR "IMPROVEMENT AND UP-GRADATION OF MORADABAD - KASHIPUR SECTION OF NH-734 INCLUDING MORADABAD BYPASS UNDER NHDP PAHSE-VII IN THE STATE OF UTTAR PRADESH (PACKAGE-II) MORADABAD - KASHIPUR ROAD (LENGTH= 39.750 KM) START FROM CH. 0+00 (EXISTING KM. 389+00) AT BIJNA AND ENDS AT CH. 39+750 AT UP/UK BORDER NEAR DHANDI RIVER."



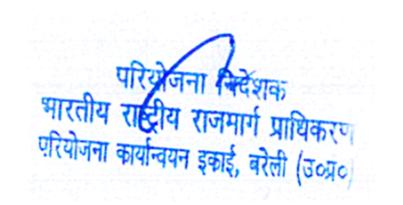


LEGENDS	
PROPOSED ALIGNMENT	
PROTECTED FOREST	
PROPOSED CHAINAGE	1+000



SOI TOPOSHEET SHOWING PROPOSED FOREST LAND (PF) FOR "IMPROVEMENT AND UP-GRADATION OF MORADABAD - KASHIPUR SECTION OF NH-734 INCLUDING MORADABAD BYPASS UNDER NHDP PAHSE-VII IN THE STATE OF UTTAR PRADESH (PACKAGE-II) MORADABAD - KASHIPUR ROAD (LENGTH= 39.750 KM) START FROM CH. 0+00 (EXISTING KM. 389+00) AT BIJNA AND ENDS AT CH. 39+750 AT UP/UK BORDER NEAR DHANDI RIVER."





LEGENDS	
PROPOSED ALIGNMENT	<u> </u>
PROTECTED FOREST	
PROPOSED CHAINAGE	1+000
DISTRICT BOUNDARY	

