

Divisional Forest Officer Kunihar Forest Division







Scale on A2 Sheet

Project Title

Rehabilitation and Upgrading of Existing Road from Kolaka Village to Nauni Chowk of NH 205 for 4 Lane with Paved Shoulder (Design Chainage -Km 28+800 to Km 58+450, Design Length - 29.650 Km) Package-II in the State of Himachal Pradesh FINAL DETAILED PROJECT REPORT

LAYOUT PLAN

KUNIHAR FOREST DIVISION

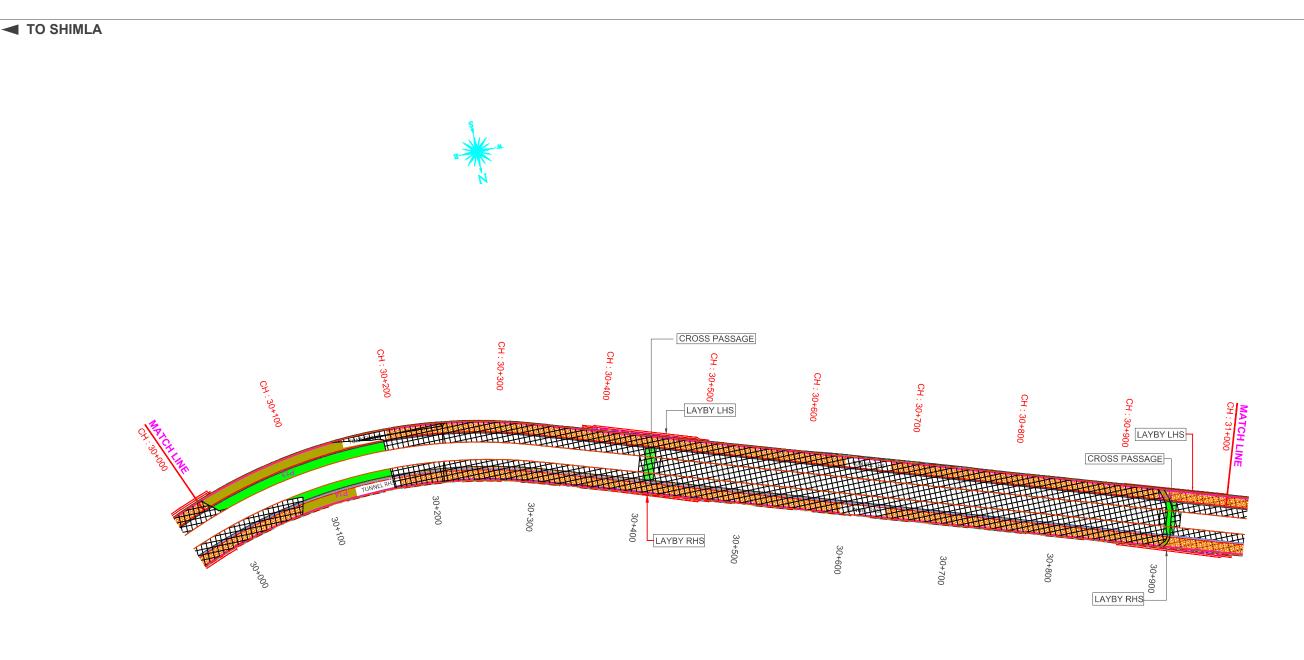
(Ch.-28+800 To Ch.-30+000)

PACKAGE-II



Intercontinent	al Consultants & ′	Technocrats Pvt L	td.					
A-8, Green Par	rk, New Delhi - 11	0016	,	R0	July, 2024	Layout Plan	Checl	ced by
Ph: 011 4086	-3000, Fax 2685-	5252		Revisions	Date	Description		
Zunul	Ciat solar	New	SB	Revisions				
Sanjay Singh		Neeraj Choudhary	Sandip Bhattacharya	DRAWING No:-	NHAI/NH-88/SHI	MLA - MATAUR/LP	01	Rev.
Prepared by	Designed by	Checked by	Approved by					R0

TO MATAUR



Proposed Median Proposed Carriageway Ed Proposed Service Road Proposed Toe Line Proposed Right of Way **Existing Right of Way** Proposed Culvert / Bridge /Underpass/Fly-over/ROB Gate Temporary/Perm Temporary Bench Mark Religious Structures Telephone Box Pylon Tree - PT6 to PT0 Tube Well, Well Hand Pump Municipal Tap OFC Pillar Petrol Pump Road Sign Board Manhole GAS North Symbol Existing Paved Road **Existing Unpaved Road** Telephone Line High Tension Lines Low Tension Line Drain Top Drain Bottom HFL Line Water Pipe Line Fence Building Forest Area Non-Forest Area Muck Disposal Forest Area Muck Disposal Non Forest Area

R0

Divisional Forest Officer Kunihar Forest Division

Project Director
NHAI PIU HAMIRPUR

Prepared by Designed by Checked by Approved by



Horizontal Scale 1 : 2500 0 20 40 60 80 100m

Scale on A2 Sheet

Project Title

Rehabilitation and Upgrading of Existing Road from Kolaka Village to Nauni Chowk of NH 205 for 4 Lane with Paved Shoulder (Design Chainage -Km 28+800 to Km 58+450, Design Length - 29.650 Km) Package-II in the State of Himachal Pradesh FINAL DETAILED PROJECT REPORT

LAYOUT PLAN

KUNIHAR FOREST DIVISION

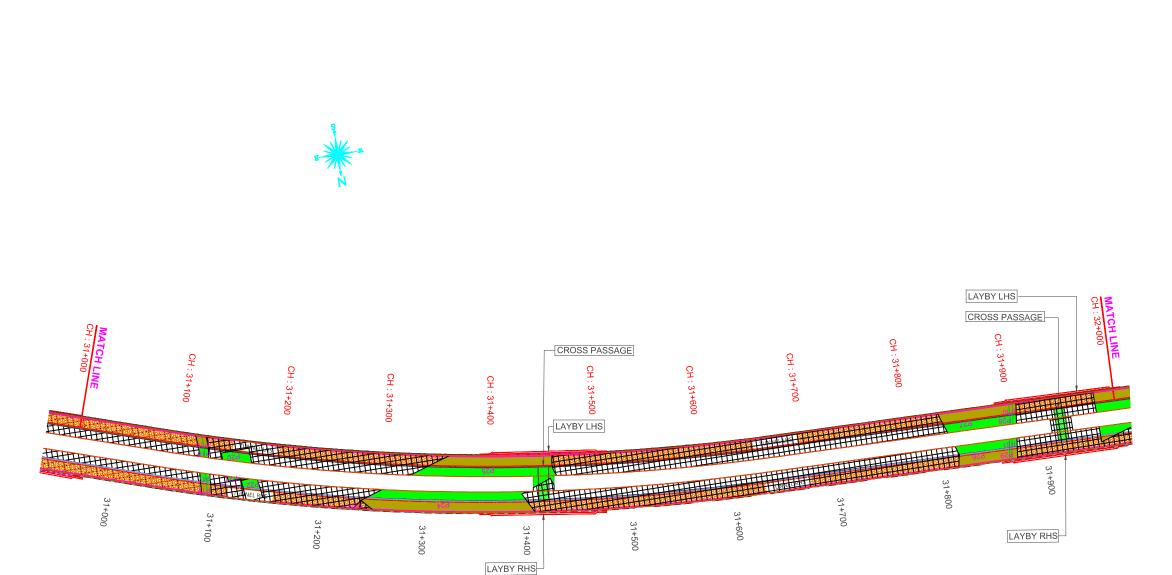
(Ch.-30+000 To Ch.-31+000)

PACKAGE-II



tercontinent	al Consultants &	Technocrats Pvt L	td.					
	rk, New Delhi - 11		,	R0	July, 2024	Layout Plan	Check	red by
: 011 4086-3000, Fax 2685-5252				Revisions	Date	Description		
Zunseil-	Biost Xdax	News	SB	Revisions				
i Cil-	3	Neoroi Choudhorn	O 1! Dl	DPAWING Not- NHAI/NH-88/SHIMI A - MATAIIP/I P/ 00				Rev

TO MATAUR



Proposed Median Proposed Carriageway Edg Proposed Service Road Proposed Toe Line Proposed Right of Way **Existing Right of Way** Proposed Culvert / Bridge /Underpass/Fly-over/ROB Gate Temporary/Per Temporary Bench Mark Religious Structures Telephone Box Pylon Tree - PT6 to PT0 Hand Pump Municipal Tap Kilometer Stone OFC Pillar Petrol Pump Road Sign Board Manhole GAS North Symbol Existing Paved Road **Existing Unpaved Road** Telephone Line High Tension Lines Low Tension Line Drain Top Drain Bottom HFL Line Water Pipe Line Fence Building Forest Area Non-Forest Area Muck Disposal Forest Area Muck Disposal Non Forest Area


R0

Project Director
NHAI PIU HAMIRPUR

Divisional Forest Officer Kunihar Forest Division



▼ TO SHIMLA



Scale on A2 Sheet

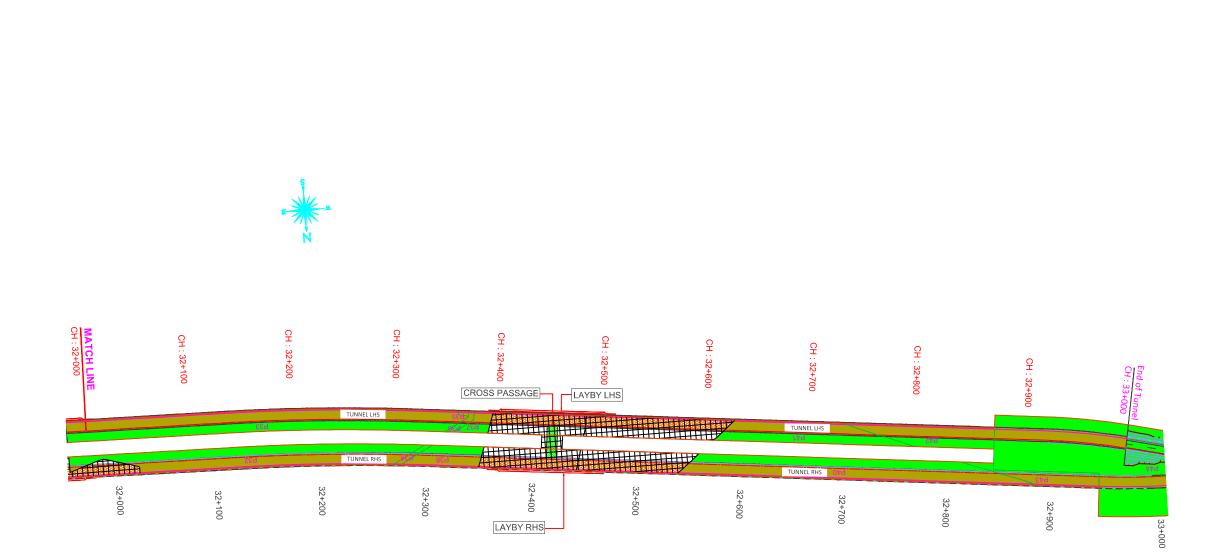
Project Title

Rehabilitation and Upgrading of Existing Road from Kolaka Village to Nauni Chowk of NH 205 for 4 Lane with Paved Shoulder (Design Chainage -Km 28+800 to Km 58+450 , Design Length - 29.650 Km) Package-II in the State of Himachal Pradesh

FINAL DETAILED PROJECT REPORT LAYOUT PLAN KUNIHAR FOREST DIVISION (Ch.-31+000 To Ch.-32+000) PACKAGE-II



		Technocrats Pvt L	td,	R0	July, 2024	Lavout Plan	Check	ced by
1-8, Green Pai	k, New Delhi - 11	0016		RU	0 diy, 202 i	Layout Haii	CITCU	icu by
Ph: 011 4086	-3000, Fax 2685-	5252		Revisions	Date	Description		
2 month	Rian Valor	New	Sta	Revisions				
Saniay Singh		Neerai Choudhary	Sandin Bhattacharva	DRAWING No:- NHAI/NH-88/SHIMLA - MATAUR/LP/ 0.3				Rev.



LEGEND Proposed Median Proposed Carriageway Edge Proposed Service Road Proposed Toe Line Proposed Right of Way **Existing Right of Way** Proposed Culvert / Bridge /Underpass/Fly-over/ROB Gate Temporary/Per Temporary Bench Mark Religious Structures Telephone Box Pylon Lamp Post Tree - PT6 to PT0 Tube Well, Well Hand Pump Municipal Tap Kilometer Stone OFC Pillar Petrol Pump Road Sign Board Manhole GAS North Symbol Existing Paved Road Existing Unpaved Road Telephone Line High Tension Lines Low Tension Line Drain Top Drain Bottom HFL Line Water Pipe Line Fence Building Forest Area Non-Forest Area Muck Disposal Forest Area Muck Disposal Non Forest Area

Divisional Forest Officer Kunihar Forest Division

Project Director
NHAI PIU HAMIRPUR

NATIONAL HIGHWAYS AUTHORITY OF INDIA

▼ TO SHIMLA

Scale on A2 Sheet

Project Title

Rehabilitation and Upgrading of Existing Road from Kolaka Village to Nauni Chowk of NH 205 for 4 Lane with Paved Shoulder (Design Chainage -Km 28+800 to Km 58+450 , Design Length - 29.650 Km) Package-II in the State of Himachal Pradesh

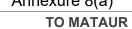
FINAL DETAILED PROJECT REPORT LAYOUT PLAN KUNIHAR FOREST DIVISION (Ch.-32+000 To Ch.-33+000) PACKAGE-II



A-8, Green Par	al Consultants & ' rk, New Delhi - 11 -3000, Fax 2685-	0016	td,
2 min	Rior Xday	New	SPa
Sanjay Singh	Ajay Yadav	Neeraj Choudhary	Sandip Bhatt

	R0	July, 2024	Layout Plan	Check	red by				
	Revisions	Date	Description						
B		Revisions							
attacharya	DRAWING No:-	NHAI/NH-88/SHI	MLA - MATAUR/LP	/ 04	Rev.				

R0



Proposed Median
Proposed Carriageway Ed
Proposed Service Road
Proposed Toe Line
Proposed Right of Way
Existing Right of Way
Proposed Culvert / Bridge
/Underpass/Fly-over/ROB

Religious Structures

Tree - PT6 to PT0

Hand Pump

Petrol Pump
Road Sign Board
Manhole
GAS
North Symbol

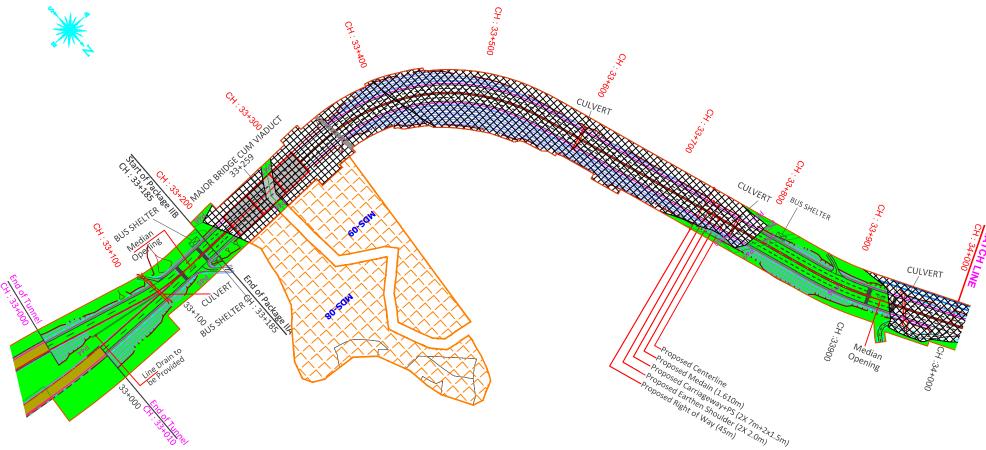
Existing Paved Road
Existing Unpaved Road
Telephone Line
High Tension Lines
Low Tension Line
Drain Top
Drain Bottom
HFL Line
Water Pipe Line
Fence
Building
Forest Area
Non-Forest Area

Muck Disposal Forest Area Muck Disposal Non Forest Area

R0

Pylon





Divisional Forest Officer Kunihar Forest Division

Project Director
NHAI PIU HAMIRPUR

Prepared by Designed by Checked by Approved by



▼ TO SHIMLA

Horizontal Scale 1 : 2500 0 20 40 60 80 100m

Scale on A2 Sheet

Project Title

Rehabilitation and Upgrading of Existing Road from Kolaka Village to Nauni Chowk of NH 205 for 4 Lane with Paved Shoulder (Design Chainage -Km 28+800 to Km 58+450 , Design Length - 29.650 Km) Package-II in the State of Himachal Pradesh FINAL DETAILED PROJECT REPORT

LAYOUT PLAN

KUNIHAR FOREST DIVISION


(Ch.-33+000 To Ch.-34+000)

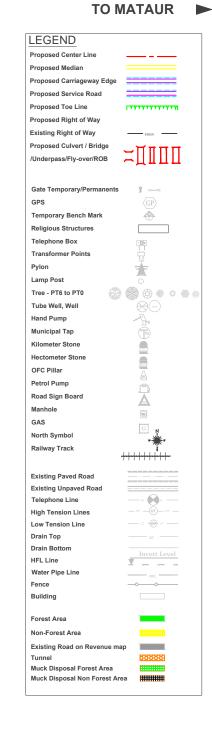
PACKAGE-II



Inter A-8, Ph:

ercontinenta	al Consultants &	Technocrats Pvt L	td.					
	k, New Delhi - 11		,	R0	July, 2024	Layout Plan	Check	ced by
: 011 4086-	3000, Fax 2685-	5252		Revisions	Date	Description		
Zww	Biox xdax	News	Sta	Revisions				
njay Singh	2	Neeraj Choudhary	Sandip Bhattacharya	DRAWING No:- NHAI/NH-88/SHIMLA - MATAUR/LP/ 05				





Divisional Forest Officer
Kunihar Forest Division

Median

Opening

CULVERT

Proposed Medain (1.610m)

Proposed Right of Way (45m)


— Proposed Medalli (1.610m)

— Proposed Carriageway+PS (2X 7m+2x1.5m)

— Proposed Earthen Shoulder (2X 2.0m)

Project Director
NHAI PIU HAMIRPUR





Project Title

Rehabilitation and Upgrading of Existing Road from Kolaka Village to Nauni Chowk of NH 205 for 4 Lane with Paved Shoulder (Design Chainage -Km 28+800 to Km 58+450, Design Length - 29.650 Km) Package-II in the State of Himachal Pradesh FINAL DETAILED PROJECT REPORT

LAYOUT PLAN

KUNIHAR FOREST DIVISION

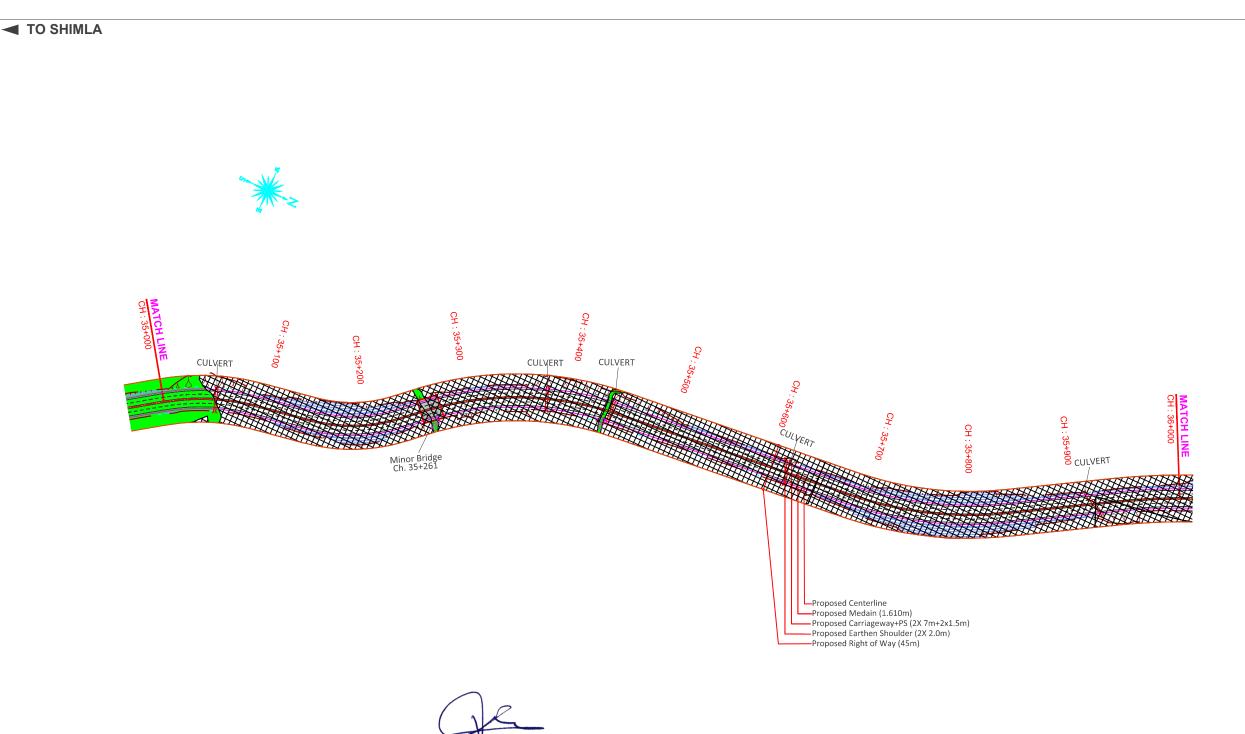
(Ch.-34+000 To Ch.-35+000)

PACKAGE-II



Prepared by Designed by Checked by

	A-8, Green Par	al Consultants & ' rk, New Delhi - 11 -3000, Fax 2685-		R0 Revisions	July, 2024 Date	Layout Plan Description	Check	ed by	
	Zmswl-	Giat salar	New	SB	Revisions				
Į	Sanjay Singh		Neerai Choudhary	Sandin Phattachamia	DRAWING No:- NHAI/NH-88/SHIMLA - MATAUR/LP/ 06				Rev.



LEGEND Proposed Median Proposed Carriageway Ed Proposed Service Road Proposed Toe Line Proposed Right of Way **Existing Right of Way** Proposed Culvert / Bridge /Underpass/Fly-over/ROB Gate Temporary/Pe Temporary Bench Mark Religious Structures Telephone Box Pylon Tree - PT6 to PT0 Tube Well, Well Hand Pump Municipal Tap Kilometer Stone OFC Pillar Petrol Pump Road Sign Board Manhole GAS North Symbol Existing Paved Road **Existing Unpaved Road** Telephone Line High Tension Lines Low Tension Line Drain Top Drain Bottom HFL Line Water Pipe Line Fence Building Forest Area Non-Forest Area Muck Disposal Forest Area Muck Disposal Non Forest Area

R0

Project Director
NHAI PIU HAMIRPUR

Divisional Forest Officer Kunihar Forest Division






Scale on A2 Sheet

Project Title

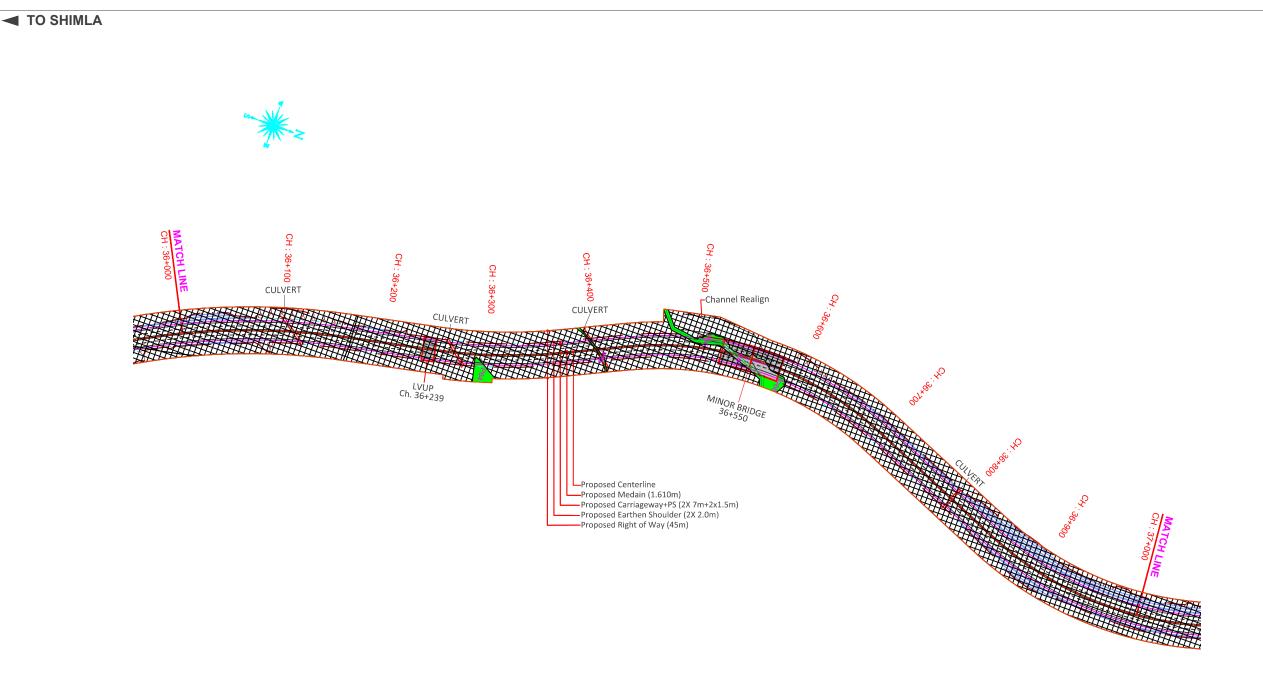
Rehabilitation and Upgrading of Existing Road from Kolaka Village to Nauni Chowk of NH 205 for 4 Lane with Paved Shoulder (Design Chainage -Km 28+800 to Km 58+450 , Design Length - 29.650 Km) Package-II in the State of Himachal Pradesh

FINAL DETAILED PROJECT REPORT LAYOUT PLAN KUNIHAR FOREST DIVISION (Ch.-35+000 To Ch.-36+000) PACKAGE-II



		Technocrats Pvt L	td,	R0	July, 2024	Lavout Plan	Check	ed by
1-8, Green Pai	k, New Delhi - 11	0016		KU	0 uly, 2024	Layout Flaii	CHECK	.eu by
Ph: 011 4086	-3000, Fax 2685-	5252		Revisions	Date	Description	1	
2 month	Rian Valor	New	Sta	Revisions				
Saniay Singh		Neerai Choudhary	Sandin Bhattacharva	DRAWING No:- NHAI/NH-88/SHIMLA - MATAUR/LP/ 07				Rev.

TO MATAUR



Proposed Median Proposed Carriageway Ed Proposed Service Road Proposed Toe Line Proposed Right of Way **Existing Right of Way** Proposed Culvert / Bridge /Underpass/Fly-over/ROB Gate Temporary/Pe Temporary Bench Mark Religious Structures Telephone Box Pylon Tree - PT6 to PT0 Tube Well, Well Hand Pump Municipal Tap OFC Pillar Petrol Pump Road Sign Board Manhole GAS North Symbol Existing Paved Road **Existing Unpaved Road** Telephone Line High Tension Lines Low Tension Line Drain Top Drain Bottom HFL Line Water Pipe Line Fence Building Forest Area Non-Forest Area Muck Disposal Forest Area Muck Disposal Non Forest Area

R0

Project Director
NHAI PIU HAMIRPUR

Divisional Forest Officer Kunihar Forest Division





Scale on A2 Sheet

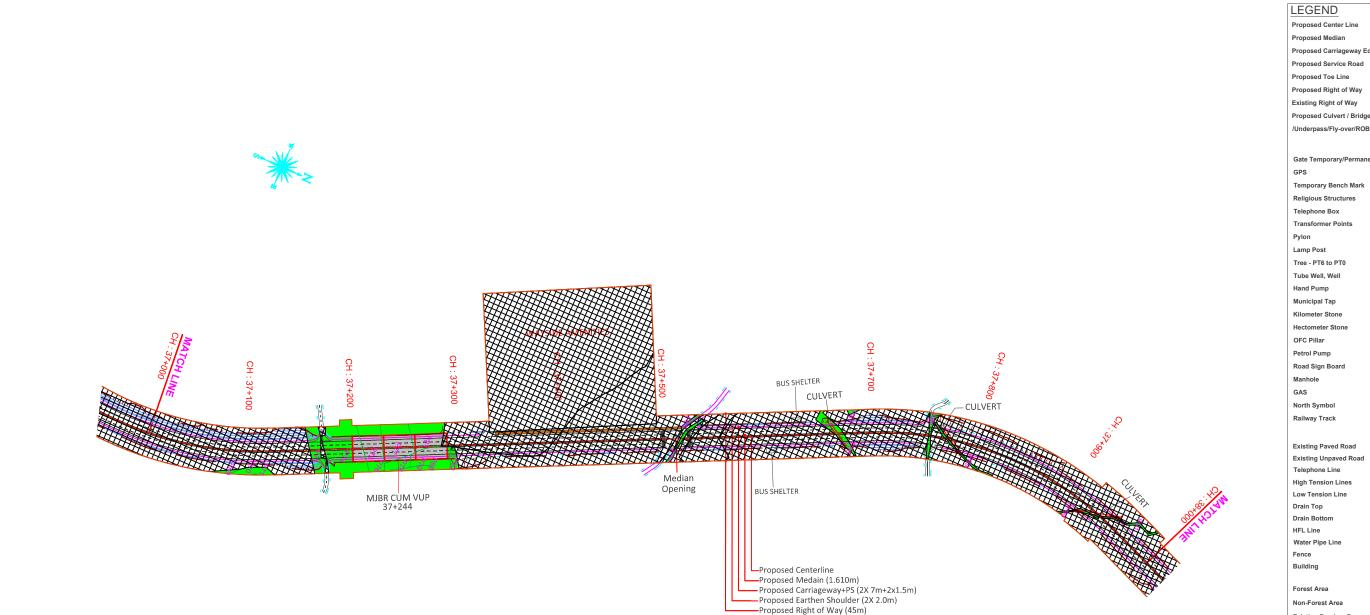
Project Title

Rehabilitation and Upgrading of Existing Road from Kolaka Village to Nauni Chowk of NH 205 for 4 Lane with Paved Shoulder (Design Chainage -Km 28+800 to Km 58+450 , Design Length - 29.650 Km) Package-II in the State of Himachal Pradesh

FINAL DETAILED PROJECT REPORT LAYOUT PLAN KUNIHAR FOREST DIVISION (Ch.-36+000 To Ch.-37+000) PACKAGE-II



Intercontinent	al Consultants &	Technocrats Pvt L	td.					
A-8, Green Par	rk, New Delhi - 11	0016	,	R0	July, 2024	Layout Plan	Check	red by
Ph : 011 4086-3000, Fax 2685-5252				Revisions Date Description				
Zurial.	Biot Valor	New	Sta	Revisions				
Sanjay Singh		Neerai Choudhary	Sandin Dhattachama	DRAWING No:- NHAI/NH-88/SHIMLA - MATAUR/LP/ 08				Rev



Proposed Culvert / Bridge /Underpass/Fly-over/ROB Temporary Bench Mark **Existing Unpaved Road** Muck Disposal Forest Area Muck Disposal Non Forest Area

Divisional Forest Officer Kunihar Forest Division

Project Director
NHAI PIU HAMIRPUR



▼ TO SHIMLA

Horizontal Scale 1 : 2500 0 20 40 60 80 100m

Scale on A2 Sheet

Project Title

Rehabilitation and Upgrading of Existing Road from
Kolaka Village to Nauni Chowk of NH 205 for 4 Lane with Paved Shoulder
(Design Chainage -Km 28+800 to Km 58+450, Design Length - 29.650 Km) Package-II
in the State of Himachal Pradesh

FINAL DETAILED PROJECT REPORT

LAYOUT PLAN

KUNIHAR FOREST DIVISION

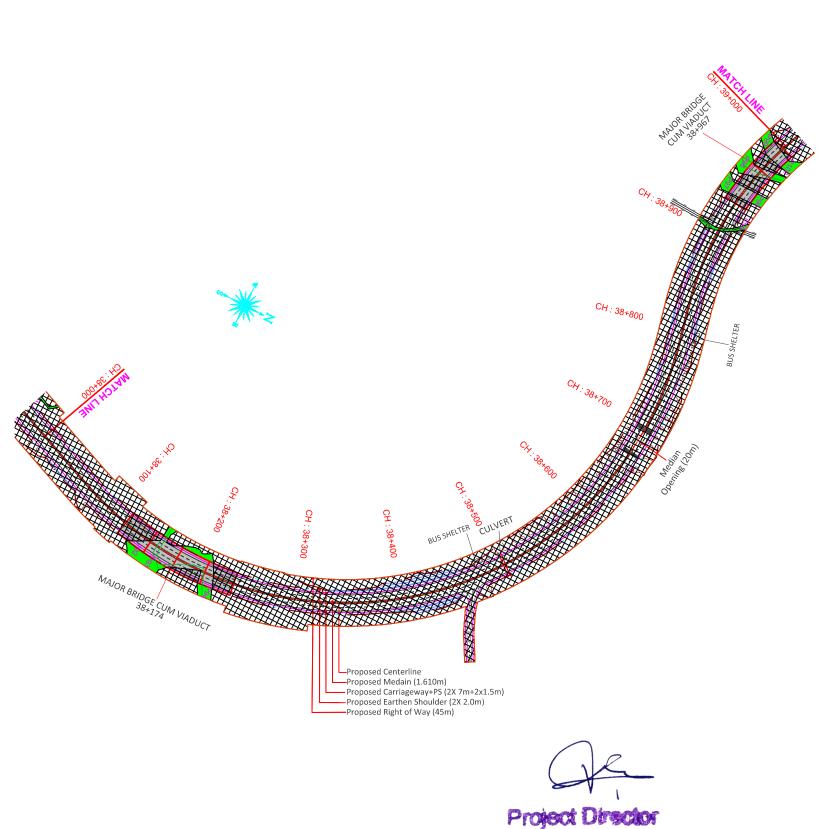
(Ch.-37+000 To Ch.-38+000)

PACKAGE-II



Intercontinent	tal Consultants &	Technocrats Pvt L	td.					
A-8, Green Pa	rk, New Delhi - 11	0016	,	R0	July, 2024	Layout Plan	Check	xed by
Ph: 011 4086	-3000, Fax 2685-	5252		Revisions	Date	Description		
Zmrist	Rian Xday	Newy	SB	Revisions				
Sanjay Singh		Neeraj Choudhary	Sandip Bhattacharya	rya DRAWING No:- NHAI/NH-88/SHIMLA - MATAUR/LP/ 09				
Prepared by	Designed by	Checked by	Approved by					R0

TO MATAUR



Proposed Median Proposed Carriageway Proposed Service Roa Proposed Toe Line Proposed Right of Way Existing Right of Way Proposed Culvert / Bridge /Underpass/Fly-over/ROB Religious Structures Pylon Tree - PT6 to PT0 Tube Well, Well Hand Pump OFC Pillar Petrol Pump Road Sign Board Manhole GAS North Symbol Existing Paved Road **Existing Unpaved Road** Telephone Line High Tension Lines Low Tension Line Drain Top Drain Bottom HFL Line Water Pipe Line Fence Building Forest Area Non-Forest Area Muck Disposal Forest Area

R0

Divisional Forest Officer

Muck Disposal Non Forest Area Kunihar Forest Division

Project Director NHAI PIU HAMIRPUR

NATIONAL HIGHWAYS AUTHORITY OF INDIA

▼ TO SHIMLA

Scale on A2 Sheet

Project Title

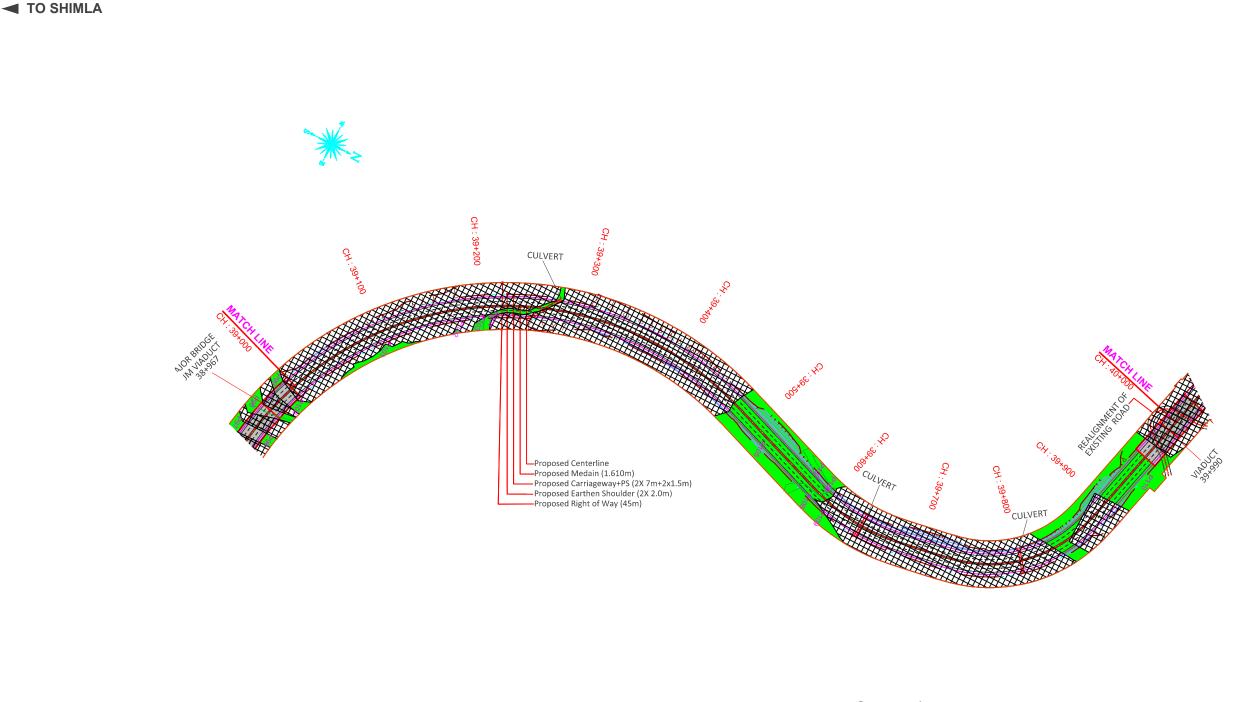
Rehabilitation and Upgrading of Existing Road from Kolaka Village to Nauni Chowk of NH 205 for 4 Lane with Paved Shoulder (Design Chainage -Km 28+800 to Km 58+450 , Design Length - 29.650 Km) Package-II in the State of Himachal Pradesh

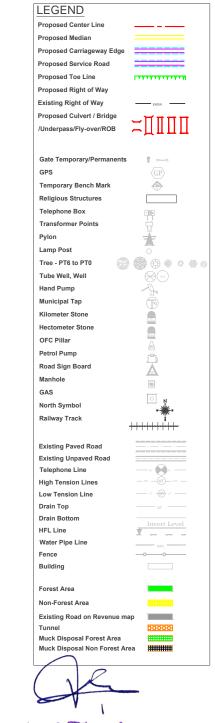
FINAL DETAILED PROJECT REPORT LAYOUT PLAN KUNIHAR FOREST DIVISION (Ch.-38+000 To Ch.-39+000) PACKAGE-II



Prepared by Designed by Checked by

tercontinent	al Consultants &	Technocrats Pvt L	td.					
8, Green Par	k, New Delhi - 11	0016	,	R0	July, 2024	Layout Plan	Check	ed by
: 011 4086-3000, Fax 2685-5252				Revisions	Date	Description		
Zunsul.	Rian Valor	New	SB	Revisions				
Sanjay Singh		Neerai Chaudhary	Cam dim Dhatta shama	DRAWING No:-	NHAI/NH-88/SHIM	MI.A - MATAUR/LP	/ 10	Rev





Divisional Forest Officer Kunihar Forest Division



R0





Project Title

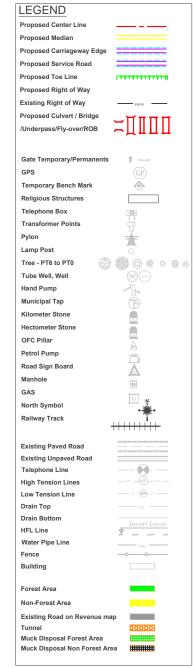
Rehabilitation and Upgrading of Existing Road from Kolaka Village to Nauni Chowk of NH 205 for 4 Lane with Paved Shoulder (Design Chainage -Km 28+800 to Km 58+450 , Design Length - 29.650 Km) Package-II in the State of Himachal Pradesh

FINAL DETAILED PROJECT REPORT LAYOUT PLAN KUNIHAR FOREST DIVISION (Ch.-39+000 To Ch.-40+000) PACKAGE-II



	al Consultants & k, New Delhi - 11	Technocrats Pvt L 0016	td,	R0	July, 2024	Layout Plan	Check	ed by	
h: 011 4086	-3000, Fax 2685-	5252		Revisions	Date	Description			
Zunal-	Bioth Holes	Newel	Sta	Revisions					
Soniov Singh	Aior Vodov	Nooroi Choudhorn	0 4: Dl	DRAWING No:-	NHAI/NH-88/SHIN	JI.A - MATAIIR/I.P	/ 11	Rev	





R0

Project Director
NHAI PIU HAMIRPUR

Proposed Centerline
Proposed Median (1.610m)
Proposed carriageway+PS (2X 7.0m+2x1.5m)
Proposed Earthen Shoulder (2X 2.0m)
Proposed Right of Way (53m)

Prepared by Designed by Checked by

Divisional Forest Officer
Kunihar Forest Division



Horizontal Scale 1 : 2500 0 20 40 60 80 100m

Scale on A2 Sheet

Project Title

Rehabilitation and Upgrading of Existing Road from
Kolaka Village to Nauni Chowk of NH 205 for 4 Lane with Paved Shoulder
(Design Chainage -Km 28+800 to Km 58+450, Design Length - 29.650 Km) Package-II
in the State of Himachal Pradesh

FINAL DETAILED PROJECT REPORT

LAYOUT PLAN

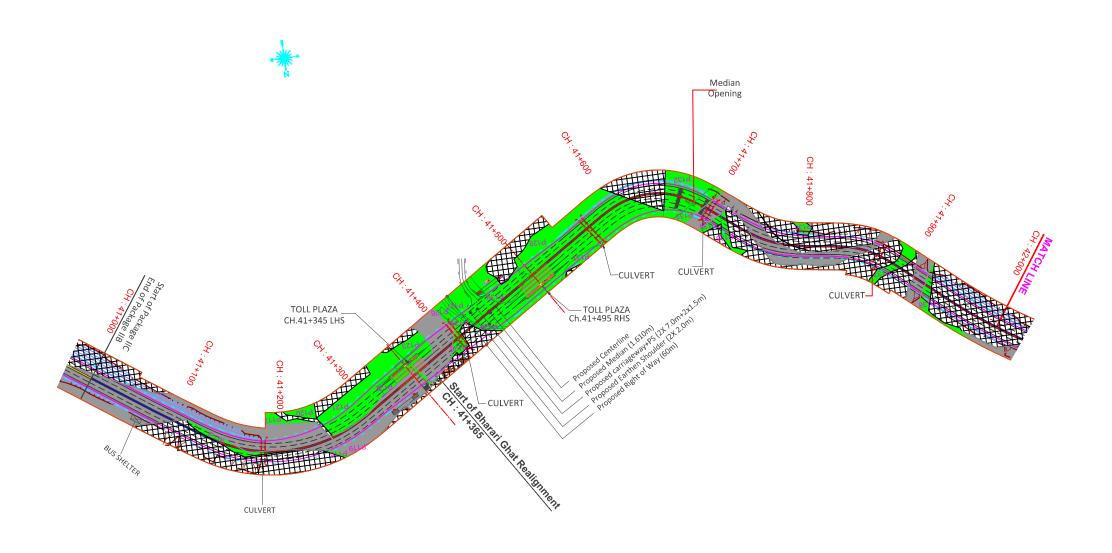
KUNIHAR FOREST DIVISION

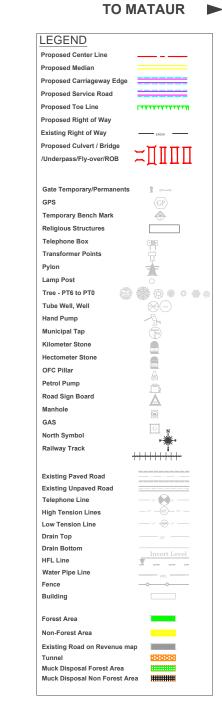
(Ch.-40+000 To Ch.-41+000)

PACKAGE-II



	al Consultants & k, New Delhi - 11	Technocrats Pvt L 0016	td,	R0	July, 2024	Layout Plan	Check	ed by	
h: 011 4086	-3000, Fax 2685-	5252		Revisions	Date	Description	Checked by		
Zunal-	Bioth Holes	Newej	SB		Revisions				
Soniov Singh	Aior Vodov	Nooroi Choudhorn	0 4: Dl	DRAWING No	NHAI/NH-88/SHIN	JI.A - MATAIIR/I.P	/ 12	Rev	





Project Director
NHAI PIU HAMIRPUR

Prepared by Designed by Checked by Approved by

Divisional Forest Officer Kunihar Forest Division



▼ TO SHIMLA

Scale on A2 Sheet

Project Title

Rehabilitation and Upgrading of Existing Road from Kolaka Village to Nauni Chowk of NH 205 for 4 Lane with Paved Shoulder (Design Chainage -Km 28+800 to Km 58+450 , Design Length - 29.650 Km) Package-II in the State of Himachal Pradesh


FINAL DETAILED PROJECT REPORT LAYOUT PLAN KUNIHAR FOREST DIVISION (Ch.-41+000 To Ch.-42+000) PACKAGE-II

|--|

Intercontinental Consultants & Technocrats Pvt Ltd.					
A-8, Green Park, New Delhi - 110016	R0	July, 2024	Layout Plan	Check	red by
Ph: 011 4086-3000, Fax 2685-5252	Revisions	Date	Description	escription	
Burney New Sta		Revi	sions		
Coming Circula Air V. day No. 1 Class 11 and	DRAWING No:-	NUAT/NU QQ/QUIT	ATTA MATATID/ID	/ 13	Dev







Project Title

Rehabilitation and Upgrading of Existing Road from Kolaka Village to Nauni Chowk of NH 205 for 4 Lane with Paved Shoulder (Design Chainage -Km 28+800 to Km 58+450 , Design Length - 29.650 Km) Package-II in the State of Himachal Pradesh

FINAL DETAILED PROJECT REPORT LAYOUT PLAN KUNIHAR FOREST DIVISION (Ch.-42+000 To Ch.-43+000) PACKAGE-II



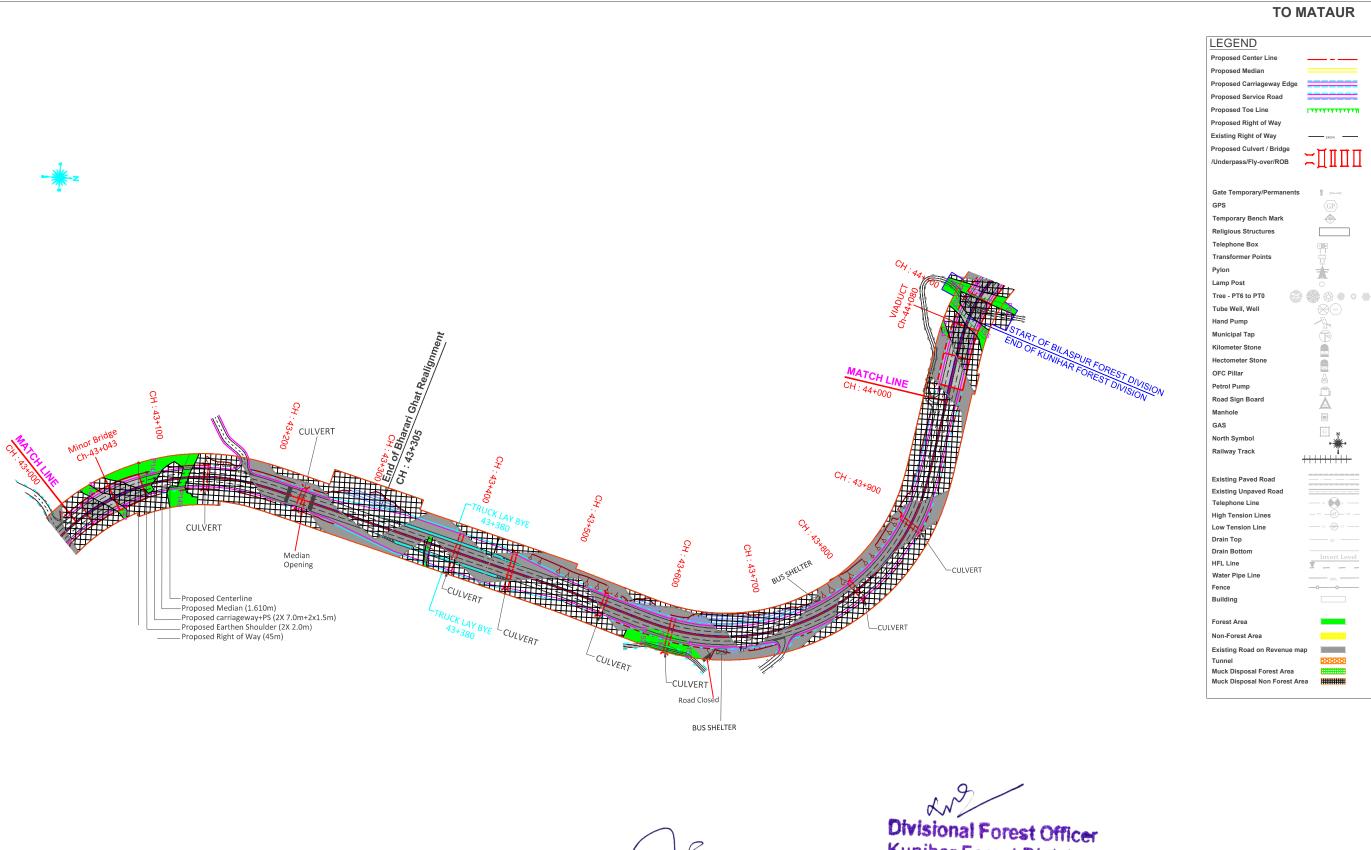
	Ph:	0
	Sar	2 1j:
20	l _	

Intercontinental Consultants & Technocrats Pvt Ltd, A-8, Green Park, New Delhi - 110016 Ph : 011 4086-3000, Fax 2685-5252							
2 minut	Bias solar	News					
Sanjay Singh	Ajay Yadav	Neeraj Choudhary	San				
Prepared by	Designed by	Checked by	1				

New	SPA
Neeraj Choudhary	Sandip Bhattachar
Checked by	Approved by

	R0	July, 2024	Layout Plan	Check	red by
	Revisions	Date	Description	1	
		Revi	sions		
ttacharya	DRAWING No:-	NHAI/NH-88/SHIN	MLA - MATAUR/LP	14	Rev.

R0



Project Director
NHAI PIU HAMIRPUR

Kunihar Forest Division

Prepared by Designed by Checked by



▼ TO SHIMLA

Scale on A2 Sheet

Project Title

Rehabilitation and Upgrading of Existing Road from Kolaka Village to Nauni Chowk of NH 205 for 4 Lane with Paved Shoulder (Design Chainage -Km 28+800 to Km 58+450 , Design Length - 29.650 Km) Package-II in the State of Himachal Pradesh

FINAL DETAILED PROJECT REPORT LAYOUT PLAN KUNIHAR FOREST DIVISION (Ch.-43+000 To Ch.-44+100) PACKAGE-II

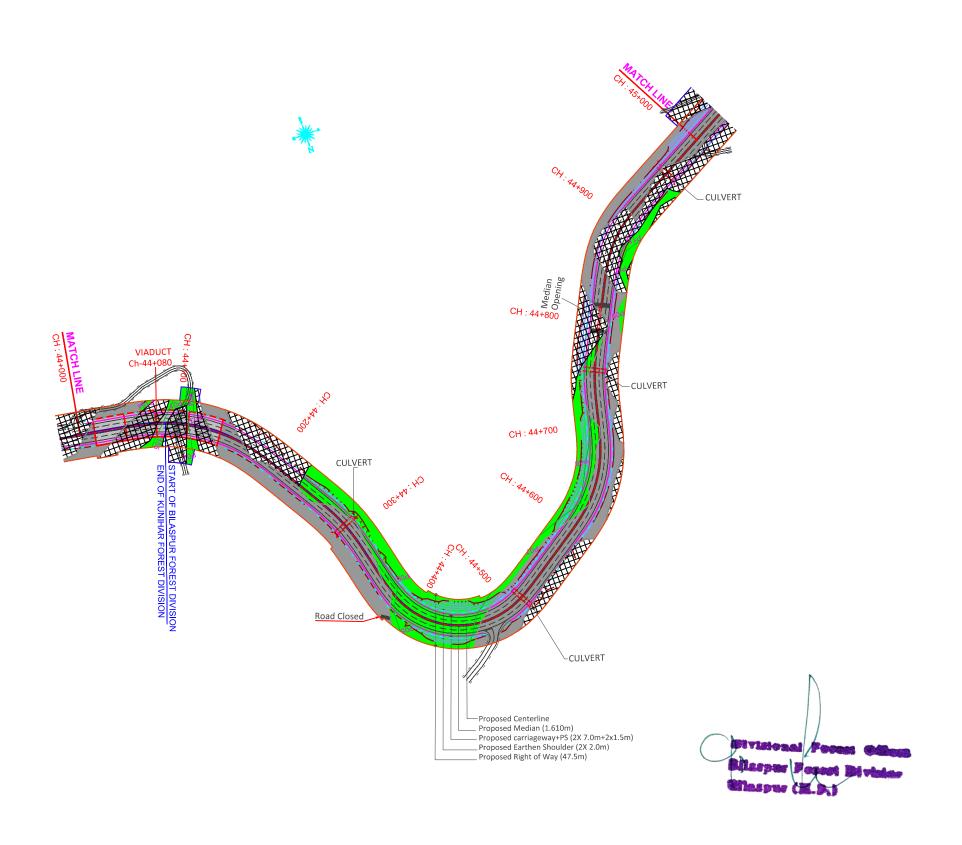


	al Consultants & ck, New Delhi - 11	Technocrats Pvt L 0016	td,	R0	July, 2024	Layout Plan	Check	ed by
: 011 4086	-3000, Fax 2685-	5252		Revisions	Date	Description		
Quvul-	B'ay xday	New	Sta		Revi	sions		
aniay Singh		Neerai Choudhary	Sandin Dhattachamia	DRAWING No:-	NHAI/NH-88/SHIN	/ILA - MATAUR/LP/	15	Rev.

Approved by

R0

TO MATAUR



Proposed Median Proposed Carriageway Ed Proposed Service Road Proposed Toe Line Proposed Right of Way **Existing Right of Way** Proposed Culvert / Bridge /Underpass/Fly-over/ROB Gate Temporary/Per Temporary Bench Mark Religious Structures Telephone Box Pylon Tree - PT6 to PT0 Tube Well, Well Hand Pump Municipal Tap Kilometer Stone OFC Pillar Petrol Pump Road Sign Board Manhole GAS North Symbol Existing Paved Road **Existing Unpaved Road** Telephone Line High Tension Lines Low Tension Line Drain Top Drain Bottom HFL Line Water Pipe Line Fence Building Forest Area Non-Forest Area Muck Disposal Forest Area Muck Disposal Non Forest Area

Project Director
NHAI PIU HAMIRPUR

R0

NATIONAL HIGHWAYS AUTHORITY OF INDIA

▼ TO SHIMLA

Scale on A2 Sheet

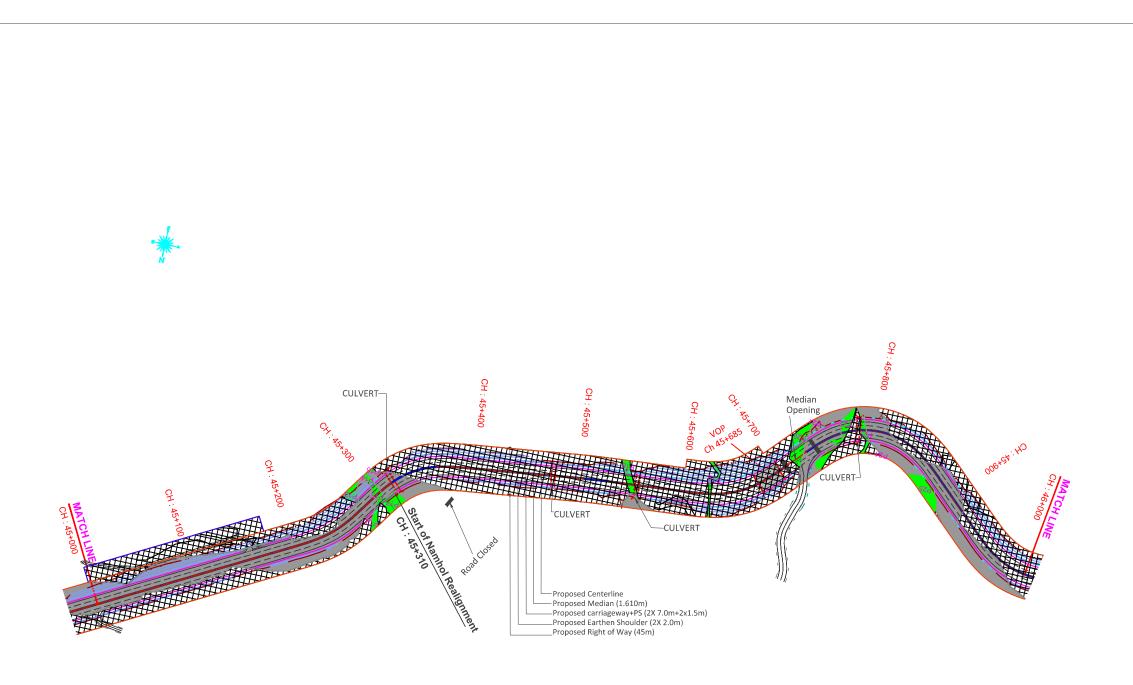
Project Title

Rehabilitation and Upgrading of Existing Road from Kolaka Village to Nauni Chowk of NH 205 for 4 Lane with Paved Shoulder (Design Chainage -Km 28+800 to Km 58+450 , Design Length - 29.650 Km) Package-II in the State of Himachal Pradesh

FINAL DETAILED PROJECT REPORT LAYOUT PLAN BILASPUR FOREST DIVISION (Ch.-44+100 To Ch.-45+000) PACKAGE-II



8, Green Par	al Consultants & 7 rk, New Delhi - 11 -3000, Fax 2685-	0016	td,	R0 Revisions	July, 2024 Date	Layout Plan Description	Check	ted by
Zmisel.	Giat Xalay	New	SB		Revi	sions		
Sanjay Singh		Neeraj Choudhary	Sandip Bhattacharya	DRAWING No:- NHAI/NH-88/SHIMLA - MATAUR/LP/ 16				Rev.



LEGEND Proposed Median Proposed Carriageway Ed Proposed Service Road Proposed Toe Line Proposed Right of Way Existing Right of Way Proposed Culvert / Bridge /Underpass/Fly-over/ROB Gate Temporary/Per Temporary Bench Mark Religious Structures Telephone Box Pylon Tree - PT6 to PT0 Tube Well, Well Hand Pump Municipal Tap Kilometer Stone OFC Pillar Petrol Pump Road Sign Board Manhole GAS North Symbol Existing Paved Road **Existing Unpaved Road** Telephone Line High Tension Lines Low Tension Line Drain Top Drain Bottom HFL Line Water Pipe Line Fence Building Forest Area Non-Forest Area Muck Disposal Forest Area Muck Disposal Non Forest Area

R0





Prepared by Designed by Checked by



▼ TO SHIMLA

Horizontal Scale 1 : 2500 0 20 40 60 80 100m

Scale on A2 Sheet

Project Title

Rehabilitation and Upgrading of Existing Road from
Kolaka Village to Nauni Chowk of NH 205 for 4 Lane with Paved Shoulder
(Design Chainage -Km 28+800 to Km 58+450, Design Length - 29.650 Km) Package-II
in the State of Himachal Pradesh

FINAL DETAILED PROJECT REPORT

LAYOUT PLAN

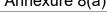
BILASPUR FOREST DIVISION

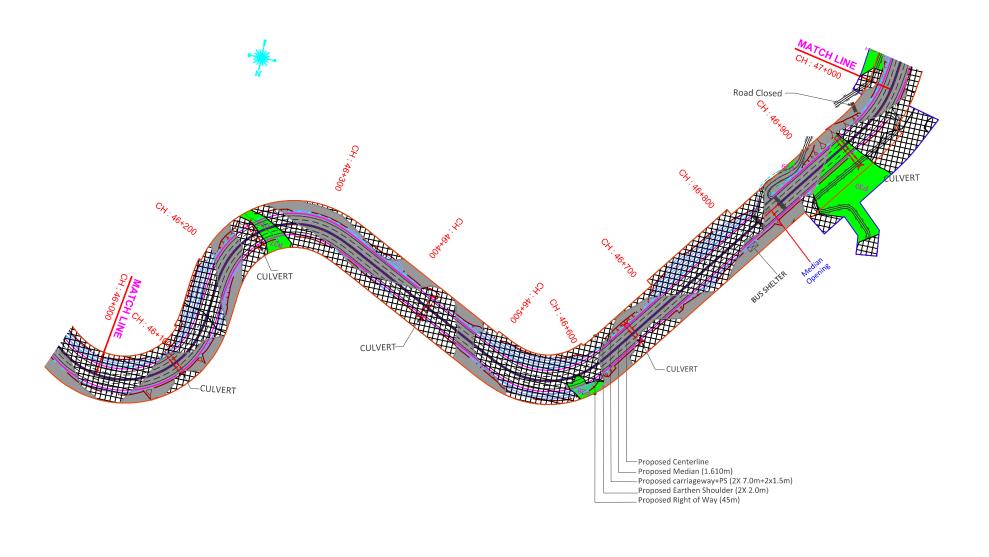
(Ch.-45+000 To Ch.-46+000)

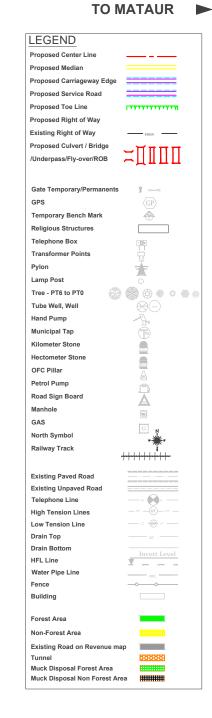
PACKAGE-II



	A-8, Green Par	al Consultants & k k, New Delhi - 11 -3000, Fax 2685-		td,	R0 Revisions	July, 2024 Date	Layout Plan Description	Check	ted by
	Zwied.	Rian valor	Newy	SB		Revi	sions		
1	Sanjay Singh		Neerai Chaudhary	Com dim Dhosteochomus	DRAWING No:-	NHAI/NH-88/SHIM	MI.A - MATAUR/LP	/ 17	Rev.













▼ TO SHIMLA



Project Title

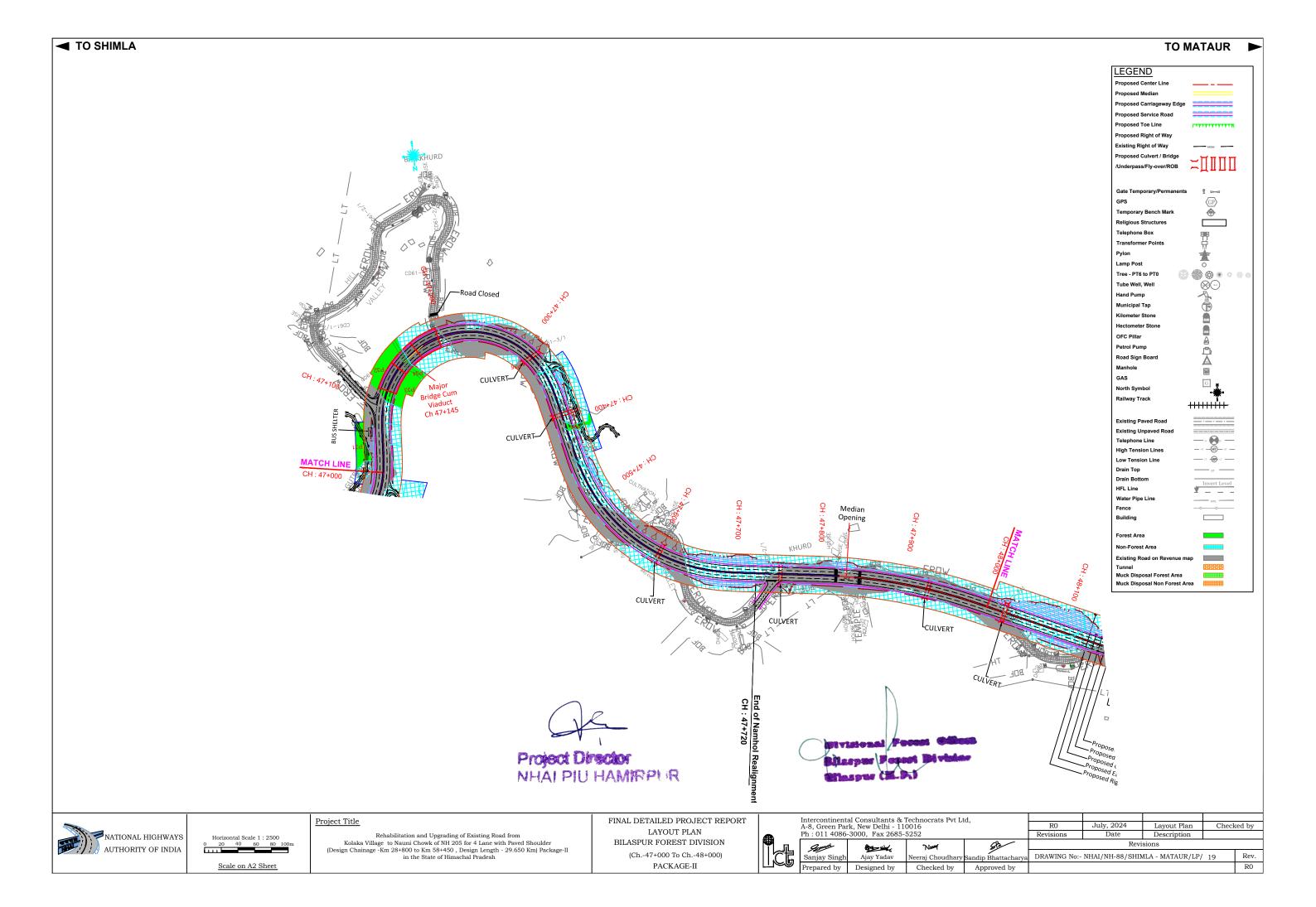
Rehabilitation and Upgrading of Existing Road from Kolaka Village to Nauni Chowk of NH 205 for 4 Lane with Paved Shoulder (Design Chainage -Km 28+800 to Km 58+450 , Design Length - 29.650 Km) Package-II in the State of Himachal Pradesh


FINAL DETAILED PROJECT REPORT LAYOUT PLAN BILASPUR FOREST DIVISION (Ch.-46+000 To Ch.-47+000) PACKAGE-II




Prepared by Designed by Checked by

	Intercontinent	al Consultants &	Technocrats Pvt L	td					
	A-8, Green Park, New Delhi - 110016				R0	July, 2024	Layout Plan	Check	red by
	Ph: 011 4086	-3000, Fax 2685-	1685-5252 N=4 Sf3		Revisions	Date	Description		
	Zunsul	Giat salar	New	SB		Revi	sions		
ĺ	Conjoy Cingh		Namai Chandham	2 11 72 11	DRAWING No:-	NHAI/NH-88/SHIN	ΛΙ Δ _ ΜΑΤΔΙΙΡ/Ι ΡΑ	1 1 0	Rev







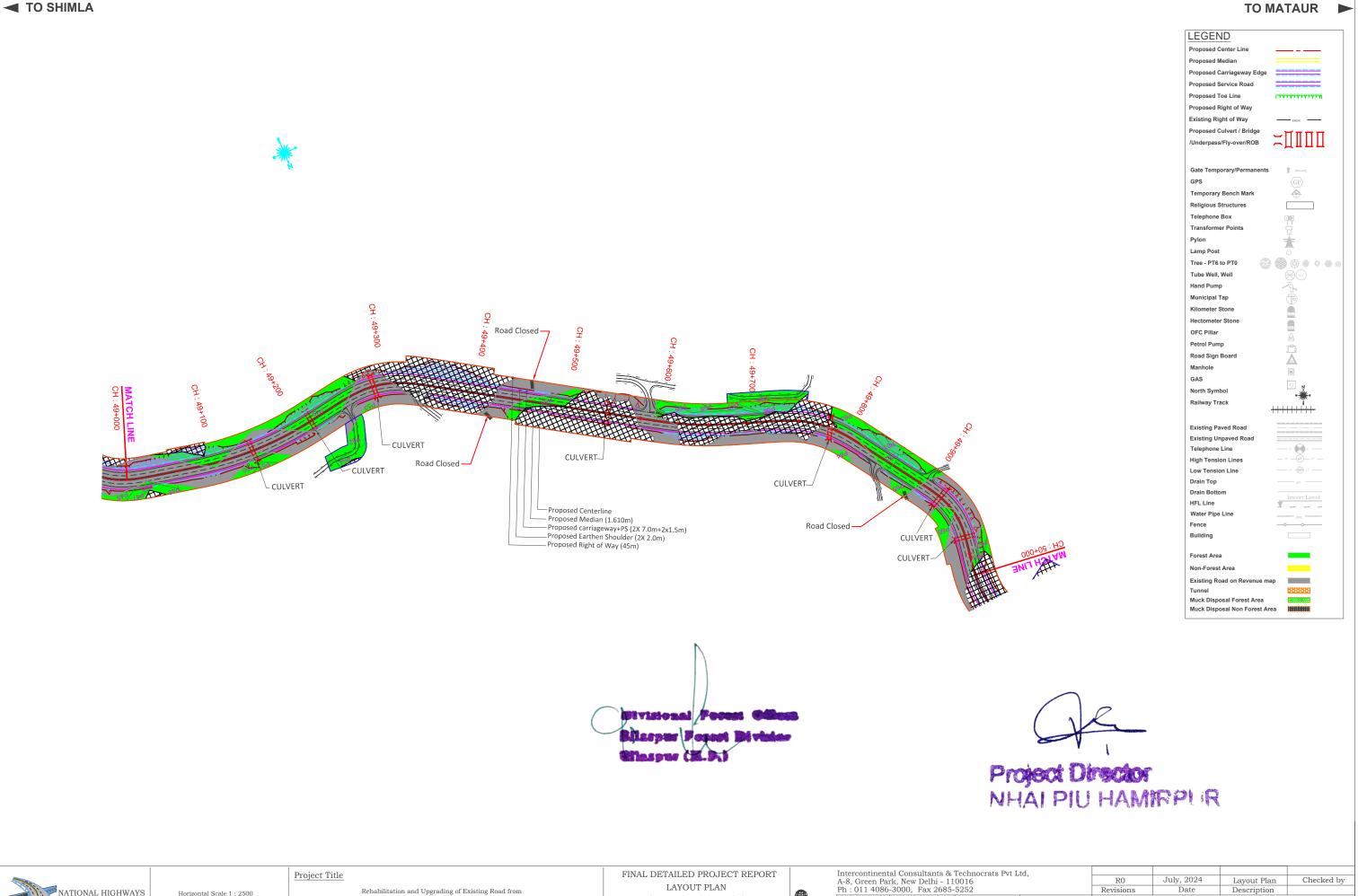


Project Title


Rehabilitation and Upgrading of Existing Road from Kolaka Village to Nauni Chowk of NH 205 for 4 Lane with Paved Shoulder (Design Chainage -Km 28+800 to Km 58+450, Design Length - 29.650 Km) Package-II in the State of Himachal Pradesh FINAL DETAILED PROJECT REPORT LAYOUT PLAN BILASPUR FOREST DIVISION (Ch.-48+000 To Ch.-49+000) PACKAGE-II



	A-8, Green Par	k, New Delhi - 11		d,	R0	July, 2024	Layout Plan	Check	ced by
	Ph: 011 4086-	-3000, Fax 2685-	5252		Revisions	Date	Description		
	2 min	By She	New	Sta		Revi	sions		
•	Sanjay Singh		Neeraj Choudhary	Sandip Bhattacharya	DRAWING No:-	NHAI/NH-88/SHIN	ILA - MATAUR/LP/	20	Rev.
'	Prepared by	Designed by	Checked by	Approved by					R0







Rehabilitation and Upgrading of Existing Road from Kolaka Village to Nauni Chowk of NH 205 for 4 Lane with Paved Shoulder (Design Chainage -Km 28+800 to Km 58+450 , Design Length - 29.650 Km) Package-II in the State of Himachal Pradesh

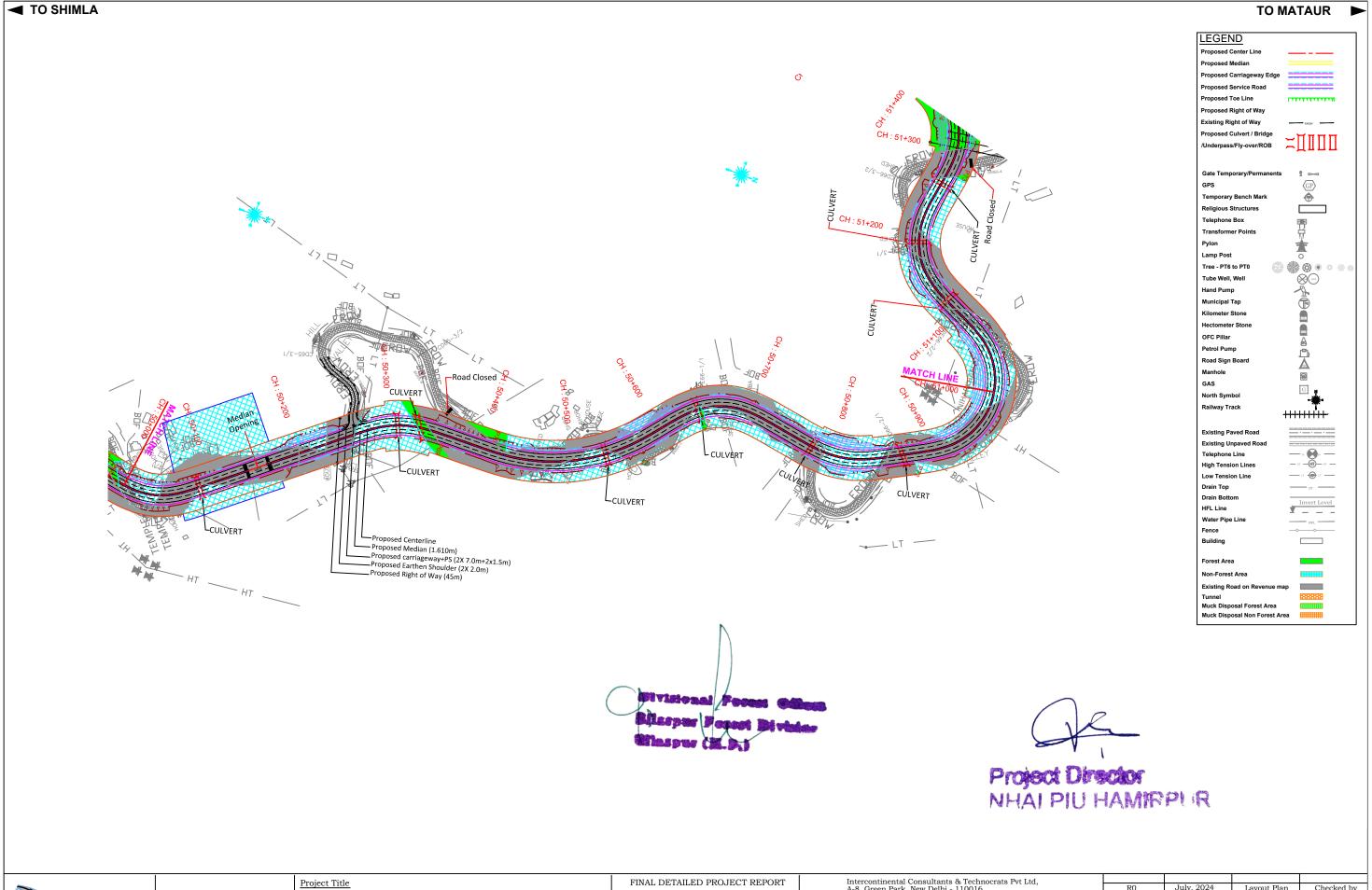
BILASPUR FOREST DIVISION (Ch.-49+000 To Ch.-50+000) PACKAGE-II



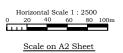
een Par	rk, New Delhi - 11	0016	*	R0
1 4086	-3000, Fax 2685-	5252		Revisions
w.	Riay Way.	New	SB	
Cinah	Aior Vodov	Neoroi Choudhorn		DRAWING No.

R0	July, 2024	Layout Plan	Checked by
Revisions	Date	Description	
	Revi	sions	

11.011 4000	-3000, Pax 2005-	3232		Revisions	Date	Description		
Zmrsell.	Riay Xday	New	Sta		Revi	sions		
Sanjay Singh	Ajay Yadav	Neeraj Choudhary	Sandip Bhattacharya	DRAWING No:-	NHAI/NH-88/SHIN	ILA - MATAUR/LP/	21	Rev.
Prepared by	Designed by	Checked by	Approved by					R0








Rehabilitation and Upgrading of Existing Road from Kolaka Village to Nauni Chowk of NH 205 for 4 Lane with Paved Shoulder (Design Chainage -Km 28+800 to Km 58+450, Design Length - 29.650 Km) Package-II in the State of Himachal Pradesh FINAL DETAILED PROJECT REPORT
LAYOUT PLAN
BILASPUR FOREST DIVISION
(Ch.-50+000 To Ch.-51+000)
PACKAGE-II



	k, New Delhi - 11	0016	,	R0	July, 2024	Layout Plan	Check	red by	
Ph: 011 4086-	3000, Fax 2685-	5252		Revisions	Date	Description			
2 min	Control Market	News	SB	Revisions					
Sanjay Singh		Neeraj Choudhary	Sandip Bhattacharya	DRAWING No:- NHAI/NH-88/SHIMLA - MATAUR/LP/ 22					
Prepared by	Designed by	Checked by	Approved by					R0	

▼ TO SHIMLA TO MATAUR LEGEND Proposed Carriageway Ed Proposed Toe Line roposed Right of Way Existing Right of Way Proposed Culvert / Bridge (GP) Temporary Bench Mark Transformer Points Lamp Post Tree - PT6 to PT0 Tube Well, Well Hand Pump CULVERT Municipal Tap _CULVERT OFC Pillar Petrol Pump Road Sign Board CULVERT ++++++++ North Symbol Railway Track Existing Paved Road CULVERT-Existing Unpaved Road Telephone Line **High Tension Lines** Low Tension Line Drain Top Drain Bottom HFL Line Non-Forest Area Existing Road on Rev — Proposed Centerline
— Proposed Median (1.610m)
— Proposed carriageway+PS (2X 7.0m+2x1.5m)
— Proposed Earthen Shoulder (2X 2.0m)
— Proposed Right of Way (52m) Muck Disposal Forest Area Muck Disposal Non Forest Area \Diamond Project Director NHAI PIU HAMIRPUR Project Title FINAL DETAILED PROJECT REPORT LAYOUT PLAN NATIONAL HIGHWAYS Horizontal Scale 1:2500





Rehabilitation and Upgrading of Existing Road from Kolaka Village to Nauni Chowk of NH 205 for 4 Lane with Paved Shoulder (Design Chainage -Km 28+800 to Km 58+450, Design Length - 29.650 Km) Package-II in the State of Himachal Pradesh FINAL DETAILED PROJECT REPORT

LAYOUT PLAN

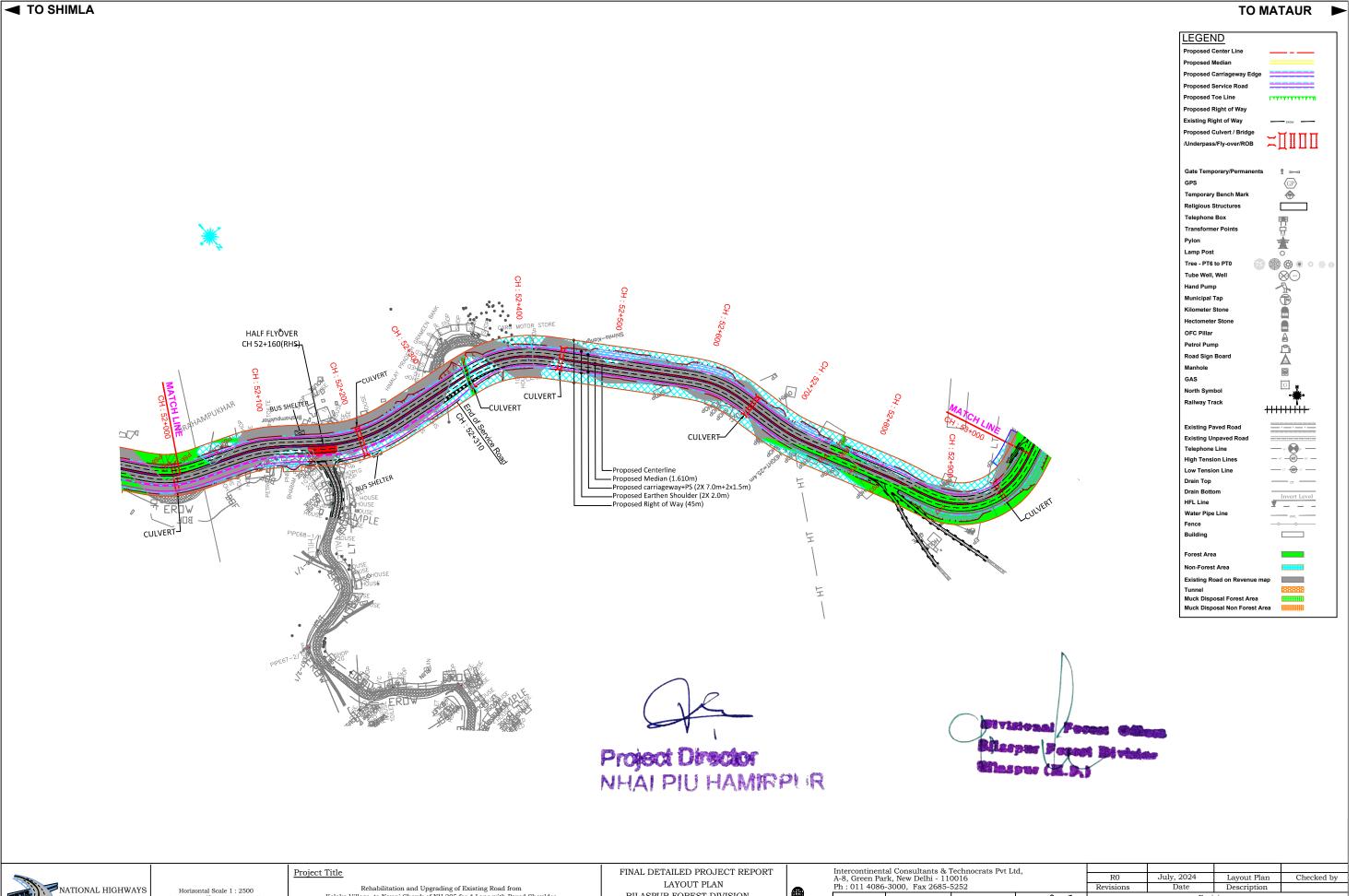
BILASPUR FOREST DIVISION

(Ch.-51+000 To Ch.-52+000)


PACKAGE-II



A-8, Green Par	al Consultants & k, New Delhi - 11 -3000, Fax 2685-		ia,	R0 Revisions	July, 2024 Date	Layout Plan Description	Check	ed by	
Smed.	Mary Shale	News	Sta	Revisions					
Sanjay Singh		Neeraj Choudhary	Sandip Bhattacharya	DRAWING No:-	NHAI/NH-88/SHIN	ILA - MATAUR/LP/	23	Rev.	
Prepared by	Designed by	Checked by	Approved by					R0	





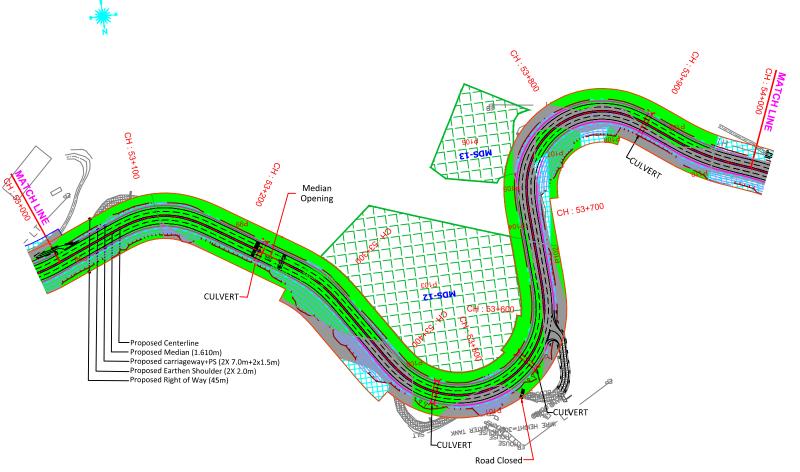


Rehabilitation and Upgrading of Existing Road from Kolaka Village to Nauni Chowk of NH 205 for 4 Lane with Paved Shoulder (Design Chainage -Km 28+800 to Km 58+450, Design Length - 29.650 Km) Package-II in the State of Himachal Pradesh LAYOUT PLAN
BILASPUR FOREST DIVISION
(Ch.-52+000 To Ch.-53+000)
PACKAGE-II



	k, New Delhi - 11	0016	,	R0	July, 2024	Layout Plan	Check	red by	
Ph: 011 4086-	-3000, Fax 2685-	5252		Revisions	Date	Description			
2 min	Control Market	News	SB	Revisions					
Sanjay Singh	-	Neeraj Choudhary	Sandip Bhattacharya	DRAWING No:- NHAI/NH-88/SHIMLA - MATAUR/LP/ 24					
Prepared by	Designed by	Checked by	Approved by					R0	






Pivisional Fo







Project Title

Rehabilitation and Upgrading of Existing Road from Kolaka Village to Nauni Chowk of NH 205 for 4 Lane with Paved Shoulder (Design Chainage -Km 28+800 to Km 58+450, Design Length - 29.650 Km) Package-II in the State of Himachal Pradesh

FINAL DETAILED PROJECT REPORT LAYOUT PLAN BILASPUR FOREST DIVISION (Ch.-53+000 To Ch.-54+000) PACKAGE-II



	Intercontinent	al Consultants &	Technocrats Pvt Lt	hd					
		k, New Delhi - 11		,	R0	July, 2024	Layout Plan	Check	ced by
	Ph: 011 4086-	-3000, Fax 2685-	5252		Revisions	Date	Description		
	Samuel.	Mary Shale	New	Sa		Revi	sions		
	Sanjay Singh		' '	Sandip Bhattacharya	DRAWING No:-	NHAI/NH-88/SHIN	ILA - MATAUR/LP/	25	Rev.
	Prepared by	Designed by	Checked by	Approved by					R0

(GP)

++++++++

Temporary Bench Mark

Transformer Points

Tree - PT6 to PT0 Tube Well, Well Hand Pump Municipal Tap

Lamp Post

OFC Pillar

GAS

Petrol Pump

North Symbol Railway Track

Drain Top Drain Bottom HFL Line

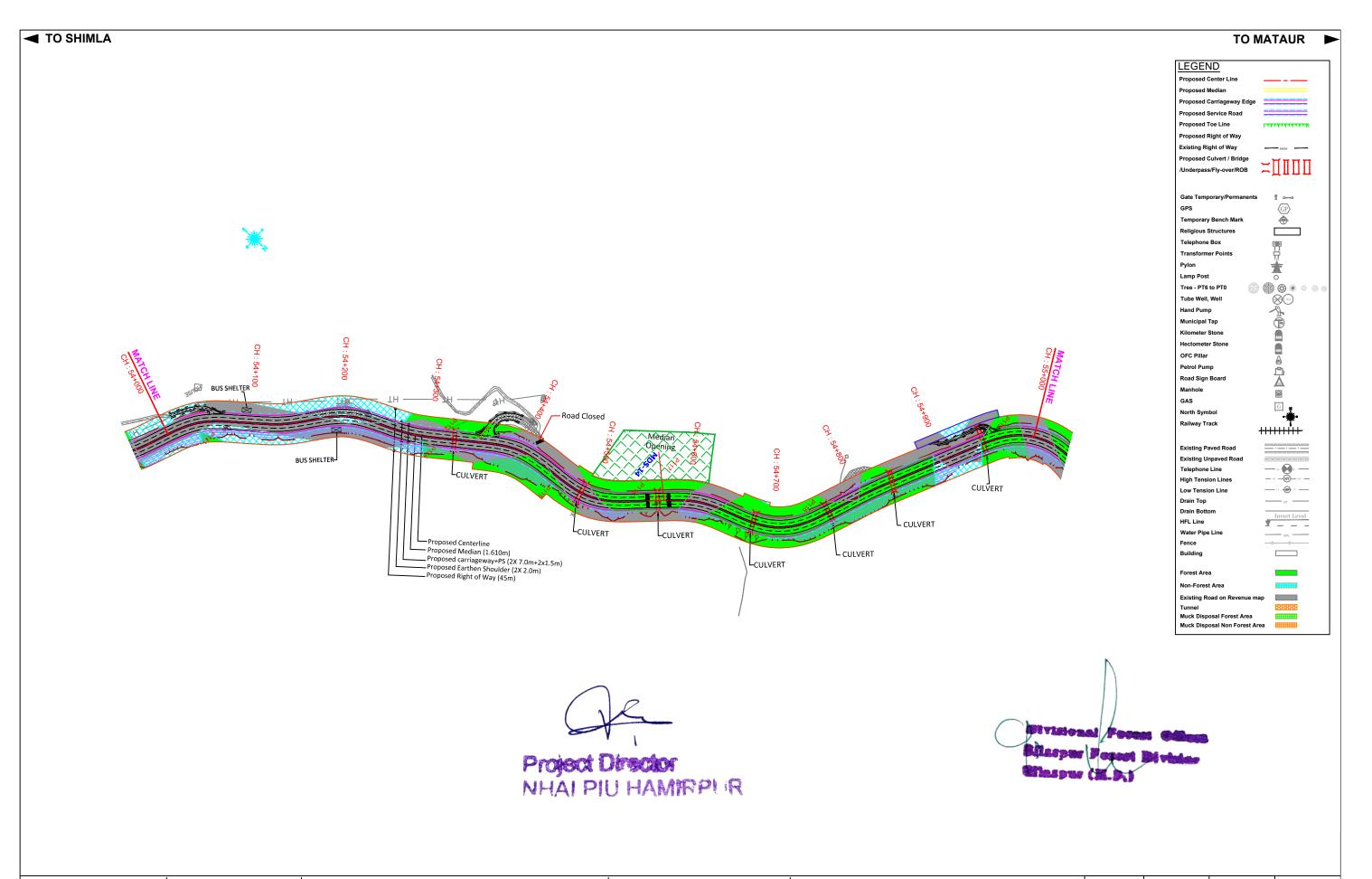
Non-Forest Area

Existing Road on Rev Muck Disposal Forest Area Muck Disposal Non Forest Area

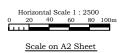
Existing Paved Road

Existing Unpaved Road Telephone Line **High Tension Lines** Low Tension Line

Road Sign Board







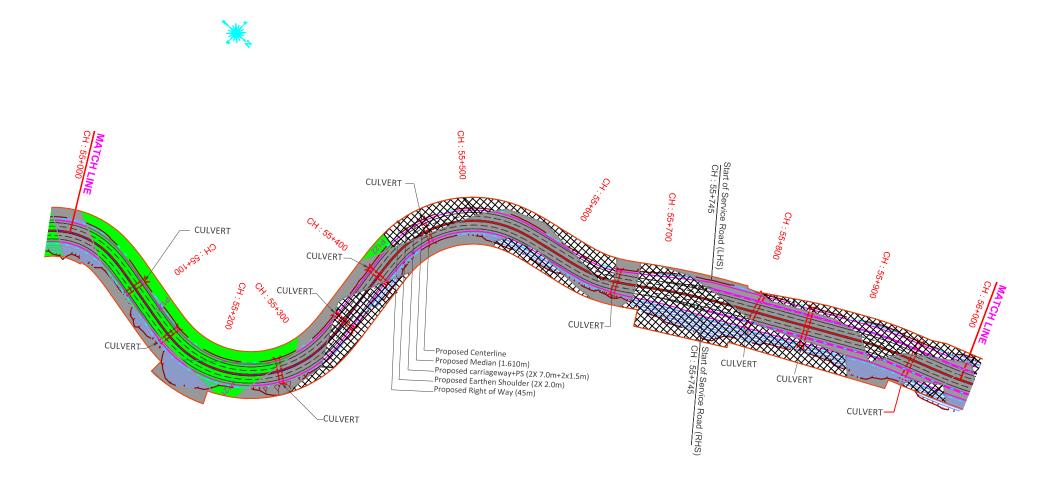
Project Title

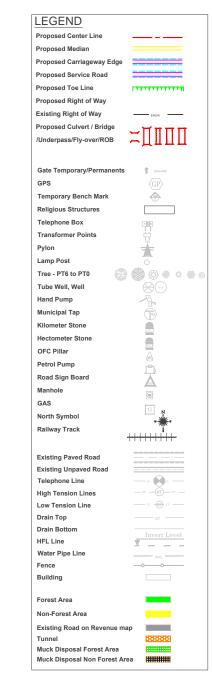
Rehabilitation and Upgrading of Existing Road from Kolaka Village to Nauni Chowk of NH 205 for 4 Lane with Paved Shoulder (Design Chainage -Km 28+800 to Km 58+450, Design Length - 29.650 Km) Package-II in the State of Himachal Pradesh FINAL DETAILED PROJECT REPORT
LAYOUT PLAN
BILASPUR FOREST DIVISION
(Ch.-54+000 To Ch.-55+000)
PACKAGE-II




A-8, Green Par	k, New Delhi - 11		d,	R0	July, 2024	Layout Plan	Checl	ked by
Ph: 011 4086-	-3000, Fax 2685-	5252		Revisions	Date	Description		
2mm	By She	New	SPA		Revi	sions		
Sanjay Singh		Neeraj Choudhary	Sandip Bhattacharya	DRAWING No:-	NHAI/NH-88/SHIN	ILA - MATAUR/LP/	26	Rev.
Prepared by	Designed by	Checked by	Approved by					R0











Prepared by Designed by Checked by Approved by



▼ TO SHIMLA



Project Title

Rehabilitation and Upgrading of Existing Road from Kolaka Village to Nauni Chowk of NH 205 for 4 Lane with Paved Shoulder (Design Chainage -Km 28+800 to Km 58+450, Design Length - 29.650 Km) Package-II in the State of Himachal Pradesh FINAL DETAILED PROJECT REPORT

LAYOUT PLAN

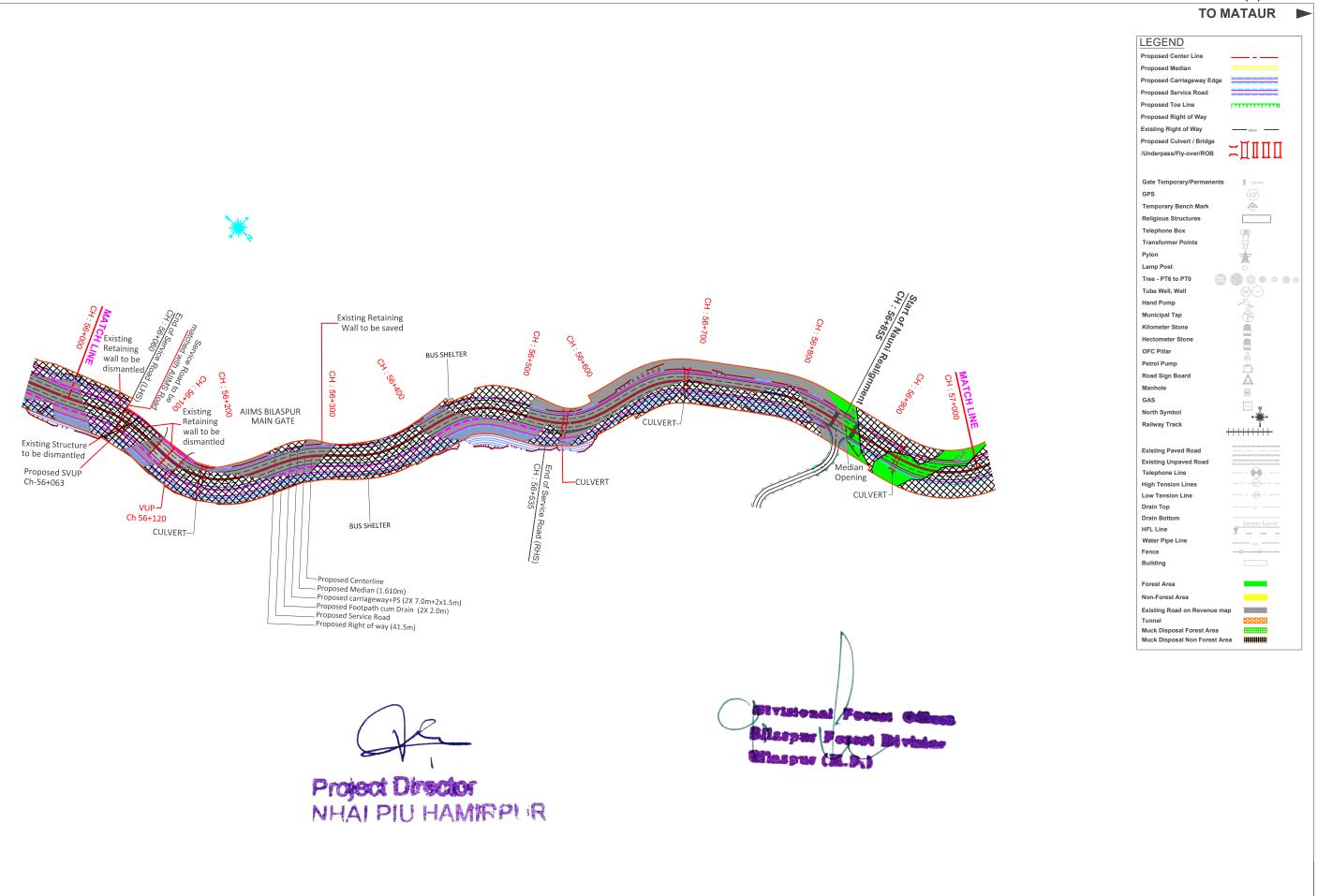
BILASPUR FOREST DIVISION

(Ch.-55+000 To Ch.-56+000)

PACKAGE-II




-8, Green Par	al Consultants & ' rk, New Delhi - 11 -3000, Fax 2685-	0016	td,	R0 Revisions	July, 2024 Date	Layout Plan Description	Check	red by
Zursul-	Giot Valor	New	SB	Revisions				
Sanjay Singh		Neeraj Choudhary	Sandip Bhattacharya	rya DRAWING No:- NHAI/NH-88/SHIMLA - MATAUR/LP/ 27				
	D : 11	61 1 11						DO





▼ TO SHIMLA



Project Title

Rehabilitation and Upgrading of Existing Road from Kolaka Village to Nauni Chowk of NH 205 for 4 Lane with Paved Shoulder (Design Chainage -Km 28+800 to Km 58+450, Design Length - 29.650 Km) Package-II in the State of Himachal Pradesh FINAL DETAILED PROJECT REPORT

LAYOUT PLAN

BILASPUR FOREST DIVISION

(Ch.-56+000 To Ch.-57+000)

PACKAGE-II

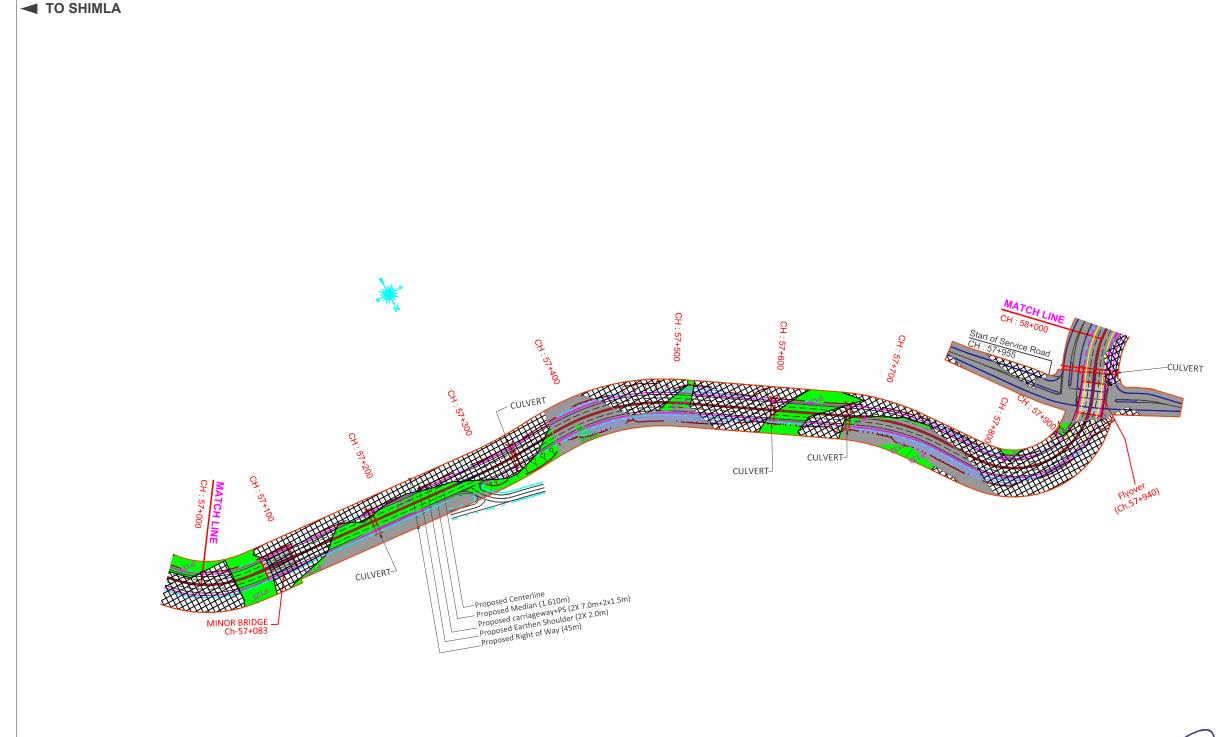


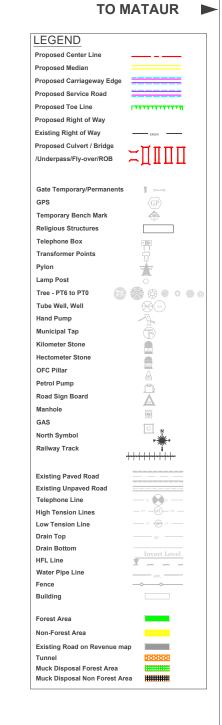
Prepared by Designed by Checked by

tercontinent	al Consultants &	Technocrats Pvt L	td.					
	rk, New Delhi - 11		,	R0	July, 2024	Layout Plan	Check	ed by
1:011 4086	-3000, Fax 2685-	5252		Revisions	Date	Description		
Zmr. wi	Giat Valor	New	SB	Revisions				
i Ci1-		N		DDAWING No. NUAL/NU 88/SUIMLA MATALID/LD/ 00			0.00	Day

Approved by

R0







Project Director
NHAI PIU HAMIPPUR



Horizontal Scale 1: 2500 0 20 40 60 80 100m Scale on A2 Sheet Project Title

Rehabilitation and Upgrading of Existing Road from Kolaka Village to Nauni Chowk of NH 205 for 4 Lane with Paved Shoulder (Design Chainage -Km 28+800 to Km 58+450, Design Length - 29.650 Km) Package-II in the State of Himachal Pradesh FINAL DETAILED PROJECT REPORT

LAYOUT PLAN

BILASPUR FOREST DIVISION

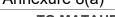
(Ch.-57+000 To Ch.-58+000)

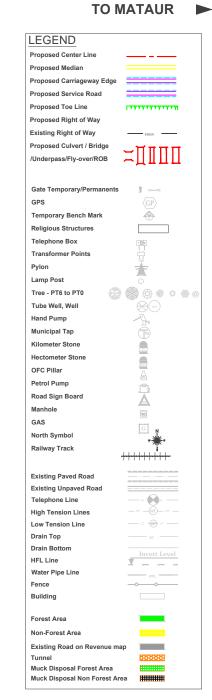
PACKAGE-II

|--|

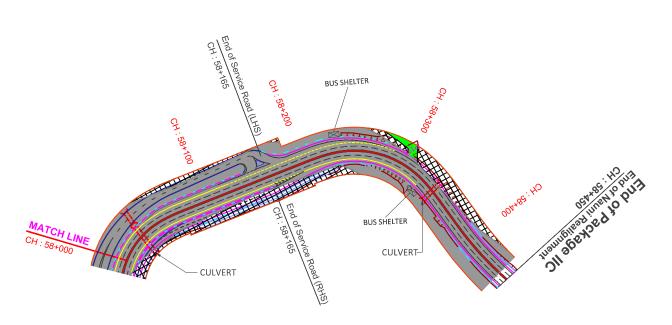
	Intercontinent	al Consultants &	Technocrats Pvt L	td.					
		k, New Delhi - 11		,	R0	July, 2024	Layout Plan	Check	ced by
	Ph: 011 4086	-3000, Fax 2685-	5252		Revisions	Date	Description		
	Zwill.	Biox sodor	Newed	SB		Revi	sions		
i	Conjoy Cingh		Name: Charadham	0 11 70 11	DRAWING No:-	NHAI/NH-88/SHIN	ΛΙ Δ _ ΜΑΤΔΙΙΡ/Ι ΡΑ	/ 20	Pev

Prepared by Designed by Checked by Approved by















▼ TO SHIMLA

Horizontal Scale 1 : 2500 0 20 40 60 80 100m

Scale on A2 Sheet

Project Title

Rehabilitation and Upgrading of Existing Road from Kolaka Village to Nauni Chowk of NH 205 for 4 Lane with Paved Shoulder (Design Chainage -Km 28+800 to Km 58+450, Design Length - 29.650 Km) Package-II in the State of Himachal Pradesh FINAL DETAILED PROJECT REPORT

LAYOUT PLAN

BILASPUR FOREST DIVISION

(Ch.-58+000 To Ch.-58+450)

PACKAGE-II



tercontinental Consultants & Technocrats Pvt Ltd, 8, Green Park, New Delhi - 110016 1: 011 4086-3000, Fax 2685-5252								
				R0	July, 2024	Layout Plan	Checked by	
				Revisions	Date	Description		
Zwint C: 1	Gat solar	New	SPa	Revisions				
				DRAWING No. MILAL/MIL 00 /CHIMI A MATALID /LD/ 20 D				

Prepared by Designed by Checked by Approved by