भारत पेट्रोलियम कॉर्पोरेशन लिमिटेड

भारत सरकार का उपक्रम रेवाड़ी टेरिटरी



BHARAT PETROLEUM CORPORATION LTD.
A Govt. of India Enterorises

Rewari Territory

Ref:- NHAI/NOCINH-718 | 51.020 |

Date- 12/07/2019

To,

The Project Director NHAI, PIU Gurgaon

Subject: - NOC CASE FOR ACCESS PERMISSION FOR PROPOSED FUEL STATION OF M/S BHARAT PETROLEUM CORPORATION LTD. AT KM 51.020 (LHS) ON NH- 71B (NEW NH- 919) IN VILLAGE- KHORI KALAN, TEHSIL - TAURU, DISTRICT- NUH (HARYANA).

Respected Sir,

The NOC case has been prepared as per new guidelines issued by MORT&H vide his circular No- RW/NH-33023/19/99-DO-III Dated the 24-07-2013. We would like to go into a License Agreement with MORT&H for the use of approach road for our Proposed site at Km 51.020 (LHS) on NH- 71B (New NH- 919).

For the same we are attaching the following documents:-

- 1. License Agreement in approved format of MORT&H.
- 2. The necessary undertaking as applicable.
- 3. Necessary land documents.

Thanking you,

Your faithfully,

for Bharat Petroleum Corporation Limited

Slan

Vikram Singh Thakur Territory Manager (Retail) Rewari

Encl:-

1) 4 sets of proposals

2) DD amount of Rs. 10,000/-

15/04/10

ग्राम करनावास, बावल रोड़, रेबाड़ी (हरियाणा)-123401 फोन : 01274-269540/269558, फैक्स : 01274-269667 रजिस्टर्ड ऑफिस : भारत भवन, 4 एवं 6 करीमभाँय रोड़, बालार्ड इस्टेट, मुम्बई-400 001 फैक्स : 22713874 दूरभाष : 22713000, 22714000



[E-Payment Receipt]

(To be retained by applicant)

Case Type	CLU	Application Type	Grant of CLU
Charges Type	Scrutiny Fee		

Case Id		Application Id	
Name	NISHA KUMARI	Purpose	Commercial
		District	Mewat
Mobile No.	9050532328	Email Id	prao00101@gmail.com

(1.)Transaction No. TCP215321197263733

(2.)Transaction Date. 26/07/2019 14:13:40 (3.)GR No / Txn. No 55008247

(4.)Status Success

(5.)Total Amount 32628.00 (6.)Remarks

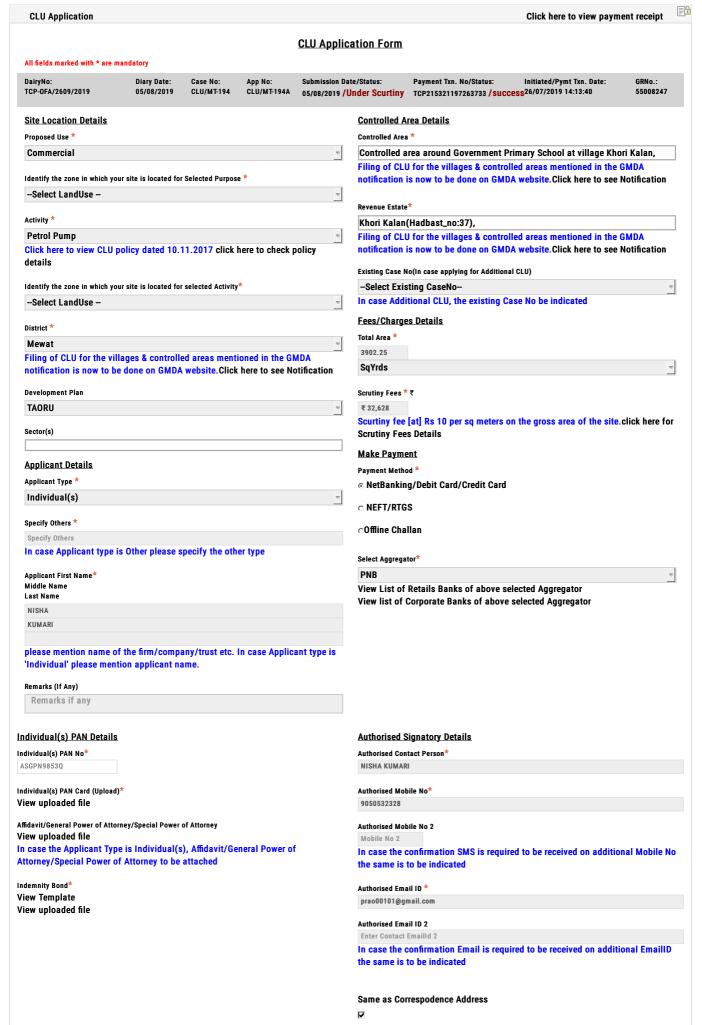
NISHA KUMARI e-CLU Scrutiny fees against Transaction No :TCP215321197263733

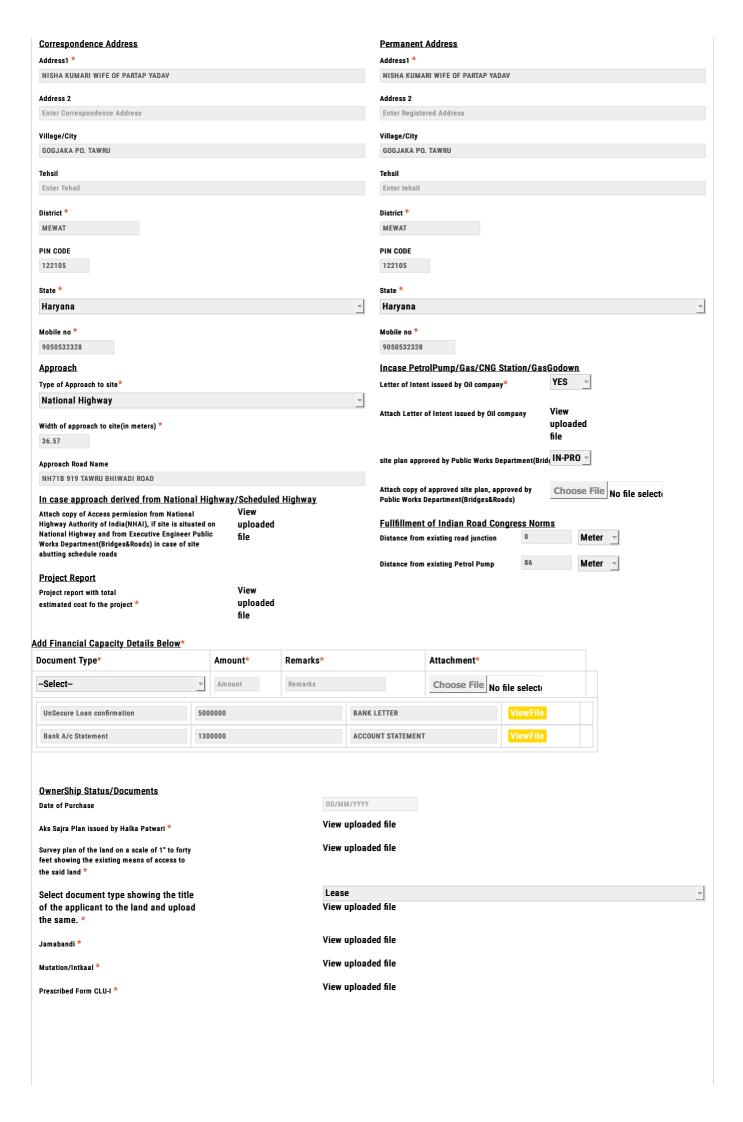
NOTE1: This is subjected to realization/credit of the payment to Department Account.












Ownership Status of Applied Land

NOTE:

- 1. Enter complete land details of all land parcels in the grid given below. Any incomplete /incorrect information may lead to appropriate action against the applicant.
- 2. Each land parcel is to be entered in a separate row.
- 3. Please refer the EXAMPLE, to check how to enter the land details. Click here
- 4. All fields marked with * are mandatory



Declaration: I hereby declare that the details furnished above are true and correct to the best of my knowledge and belief and I undertake to inform you of any changes therein, In case any of the above information is found to be false or untrue or misleading or misrepresenting, I am aware that I may be held liable for it.

I Agree: 🔽

Once application has been finally saved, You will not be allowed to change the contents of the application.

 $In \ case \ of \ any \ support \ required \ in \ filing \ the \ Application, \ please \ contact \ Sh. \ Deepak \ Bisht \ (dev.dbit.tcp[at]gmail.com)$

Developed & Maintained By IT CELL, Town and Country Planning Department, Government of Haryana.

