

CONCENTRIC WIDENING AND OVERLAYING FOR TWO LANE WITH PAVED SHOULDER IN OPEN AREAS (TCS- 2) FOR PLAIN TERRAIN

S.NO	DESIGN CHAINAGE		LENGTH	TCS TYPE
	FROM	TO	(m)	
1	149+650	153+140	3490	TCS-2
2	153+950	154+850	900	TCS-2
3	155+300	158+150	2850	TCS-2
4	159+350	165+050	5700	TCS-2
5	166+900	167+350	450	TCS-2
6	168+100	168+450	350	TCS-2
7	169+000	170+250	1250	TCS-2
8	171+000	171+650	650	TCS-2
9	172+000	174+150	2150	TCS-2
10	175+500	178+150	2650	TCS-2
11	178+700	181+000	2300	TCS-2
12	181+850	182+750	900	TCS-2
TOTAL LENGTH			23640	

Project Title:

Consultancy services for feasibility study and preparation of DPR for improvement and up- gradation of in principle declared National Highways in the state of Uttar Pradesh.

Section: Bewar - Farrukhabad - Miranpur Katra - Bisalpur - Pilibhit

CLIENT

MINISTRY OF ROAD TRANSPORT & HIGHWAYS

Drawing Title:			
Drawing No. :-	Sheet :		
Scale :- NTS			01 OF 06
Drn	Dgn.	Appd	Dete
PRADEEP RAWAT	LOVISH	M.P.S	Date NOV - 2018

CONSULTANT:

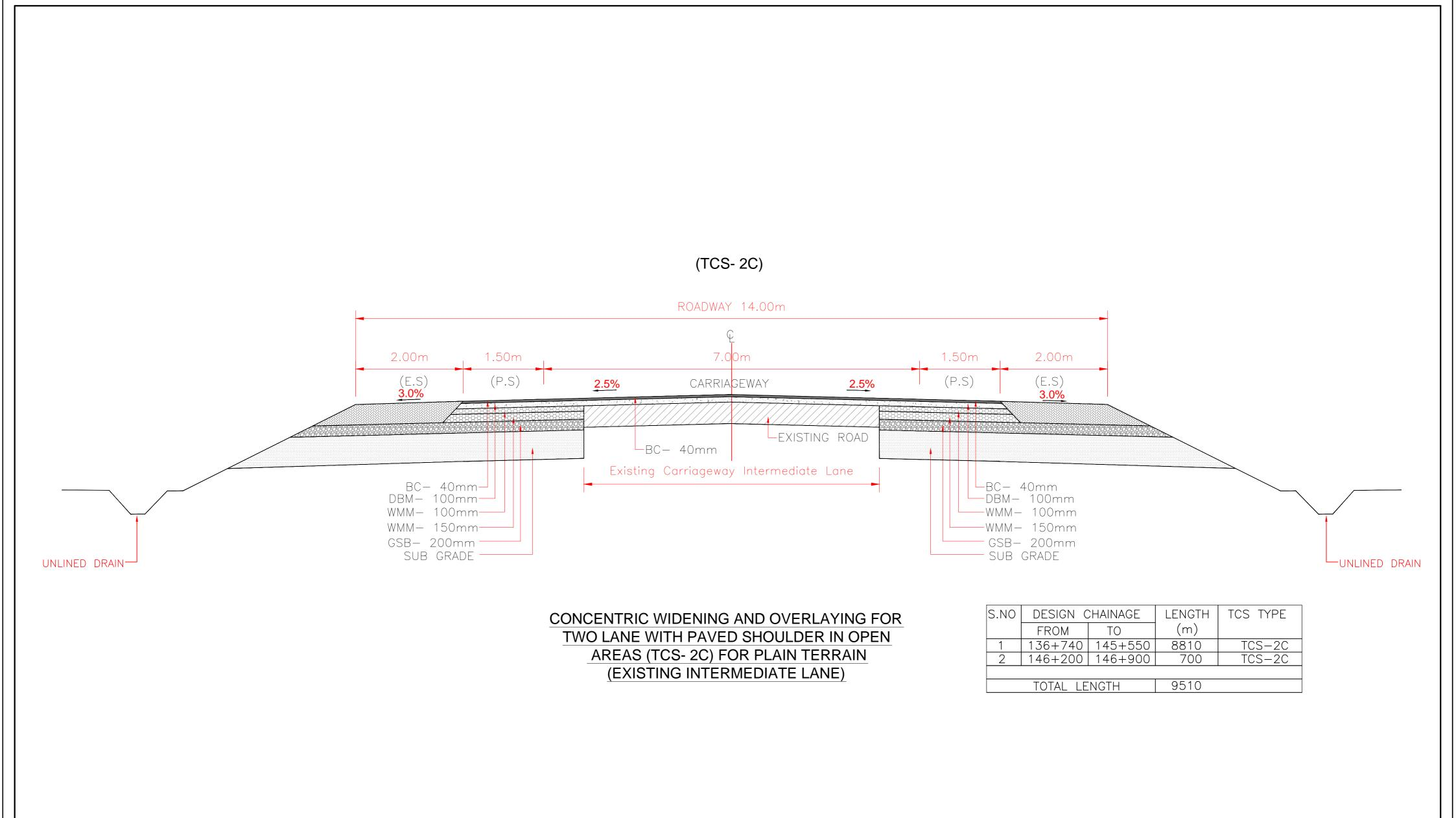
Chaitanya Projects Consultancy Pvt. Ltd.

in association with

Agnitio Infrastructure Projects Pvt. Ltd.

RN-73, Sector-62, Noida, Gautam Budh Nagar, Uttar

Pradesh-201309



Project Title:

Consultancy services for feasibility study and preparation of DPR for improvement and up- gradation of in principle declared National Highways in the state of Uttar Pradesh. Section : Bewar - Farrukhabad - Miranpur Katra - Bisalpur - Pilibhit

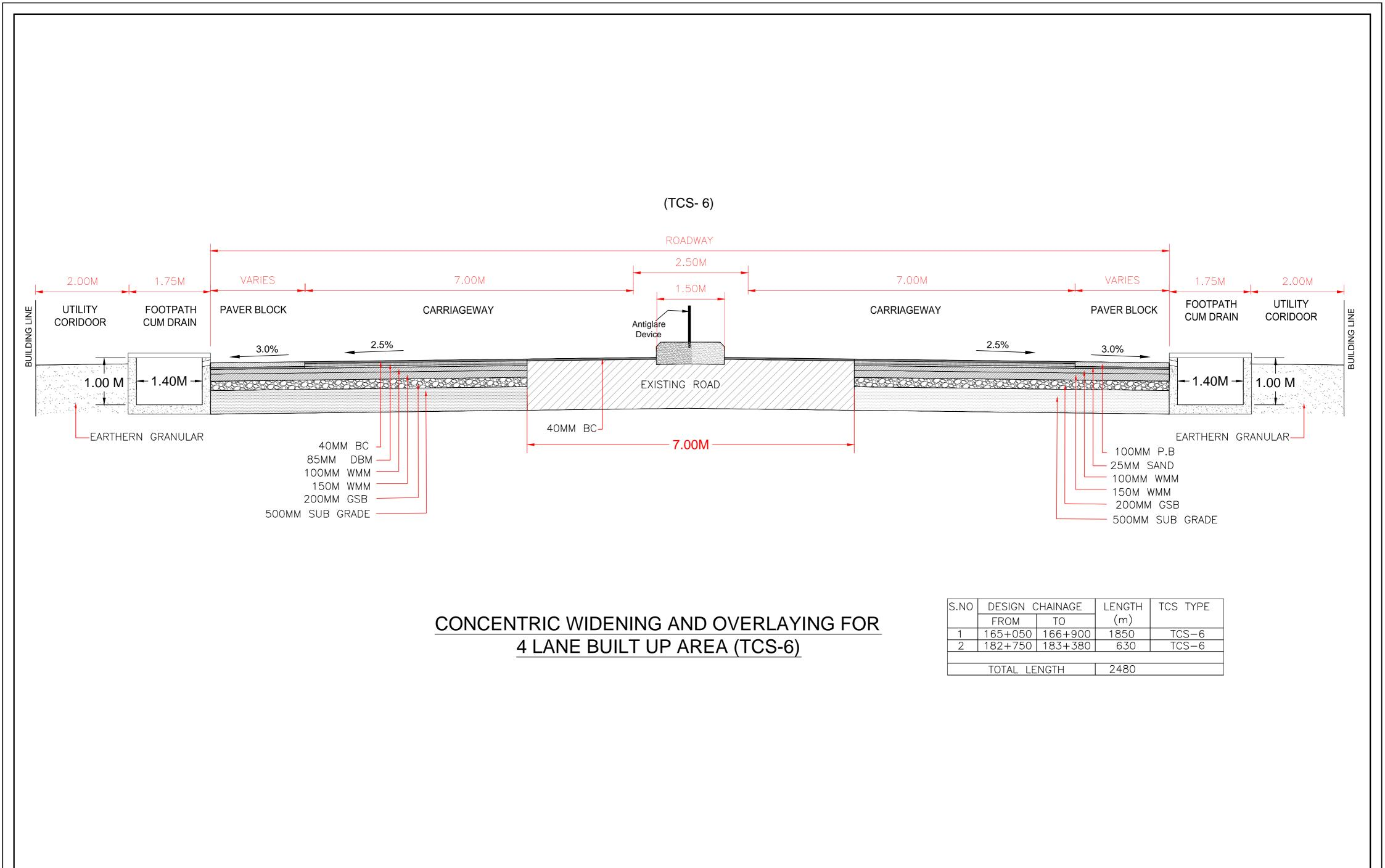
CLIENT

MINISTRY OF ROAD TRANSPORT & HIGHWAYS

Drawing Title: TYPICAL CROSS SECTION				CONSULTANT:
Drawing No. :-	Sheet :	1		
Scale :- N		NTS	02 OF 06	
Drn	Dgn.	Appd	Data	
PRADEEP RAWAT	LOVISH	M.P.S	Date NOV - 2018	

in association with

Chaitanya Projects Consultancy Pvt. Ltd. Agnitio Infrastructure Projects Pvt. Ltd. RN-73, Sector-62, Noida, Gautam Budh Nagar, Uttar Pradesh-201309



Project Title:

Consultancy services for feasibility study and preparation of DPR for improvement and up- gradation of in principle declared National Highways in the state of Uttar Pradesh.

Section : Bewar - Farrukhabad - Miranpur Katra - Bisalpur - Pilibhit

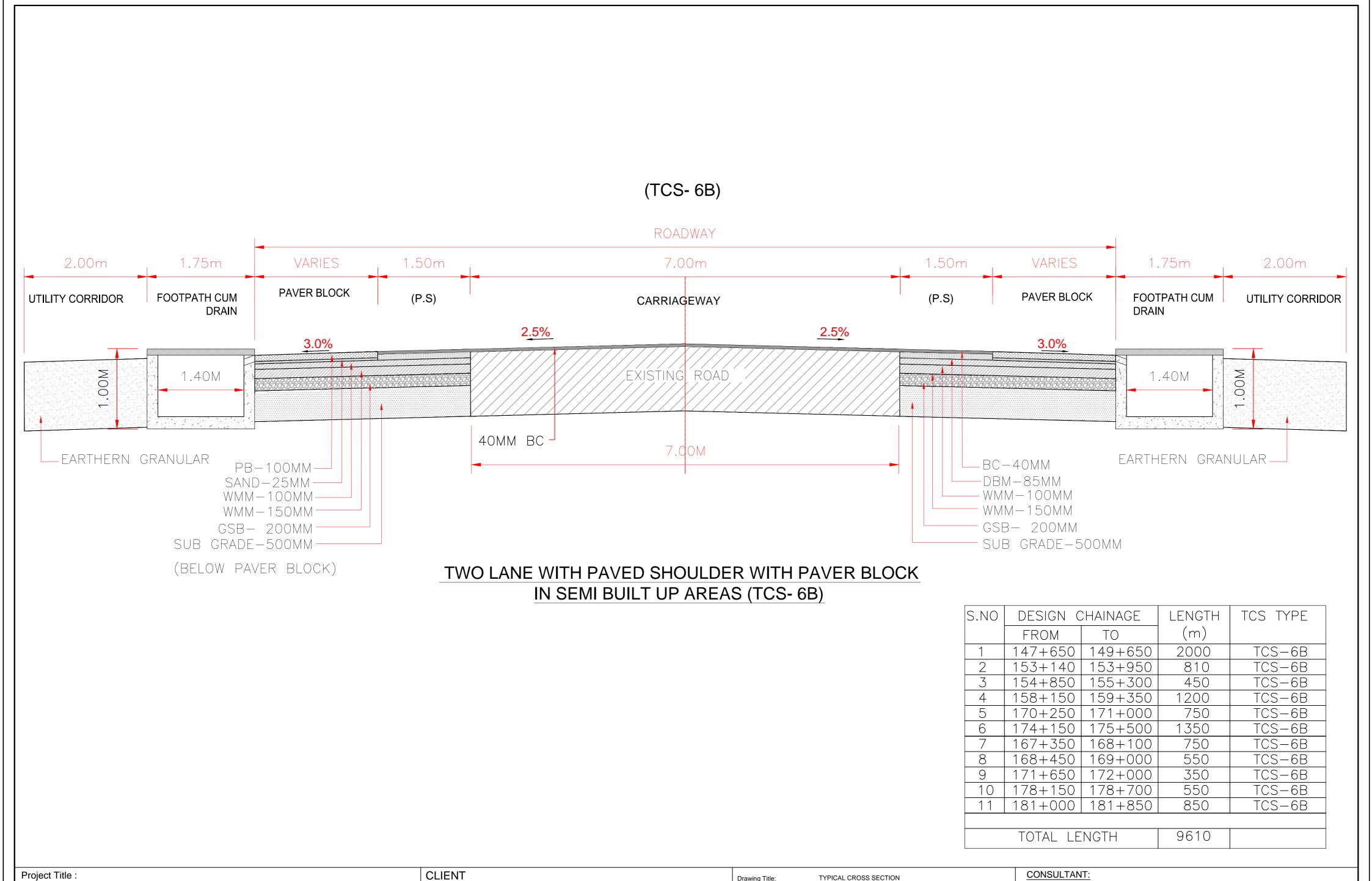


CLIENT

MINISTRY OF ROAD TRANSPORT & HIGHWAYS

Drawing Title:	CONSULTANT:			
Drawing No. :-	Sheet :			
Scale :-		NTS	03 OF 06	
Drn	Dgn.	Appd	Data	
PRADEEP RAWAT	LOVISH	M.P.S	Date NOV - 2018	

Chaitanya Projects Consultancy Pvt. Ltd. in association with Agnitio Infrastructure Projects Pvt. Ltd. RN-73, Sector-62, Noida, Gautam Budh Nagar, Uttar Pradesh-201309



e:
Consultancy services for feasibility study and preparation of DPR for improvement and up- gradation of in principle declared National Highways in the state of Uttar Pradesh.

Section: Bewar - Farrukhabad - Miranpur Katra - Bisalpur - Pilibhit



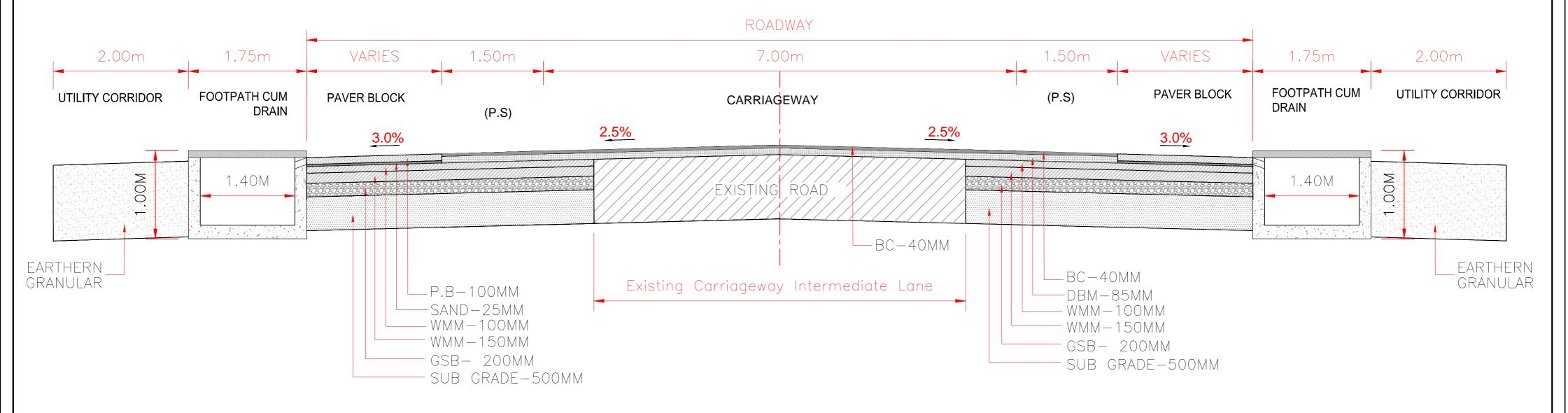
MINISTRY OF ROAD TRANSPORT & HIGHWAYS

Drawing Title:			
Drawing No. :-	Sheet:		
Scale :- NTS			05 OF 06
Drn	Dgn.	Appd	Date
PRADEEP RAWAT	LOVISH	M.P.S	NOV - 2018

Chaitanya Projects Consultancy Pvt. Ltd.
in association with
Agnitio Infrastructure Projects Pvt. Ltd.
RN-73, Sector-62, Noida, Gautam Budh Nagar, Uttar

Pradesh-201309

(TCS-6H)



TWO LANE WITH PAVED SHOULDER WITH PAVER BLOCK IN SEMI BUILT UP AREAS (TCS- 6H) (EXISTING INTERMEDIATE LANE)

S.NO	DESIGN CHAINAGE		LENGTH	TCS TYPE		
	FROM	ТО	(m)			
1	145+550	146+200	650	TCS-6H		
2	146+900	146+900 147+650		TCS-6H		
	TOTAL LE	NGTH	1400			

Project Title:

Consultancy services for feasibility study and preparation of DPR for improvement and up- gradation of in principle declared National Highways in the state of Uttar Pradesh.

Section: Bewar - Farrukhabad - Miranpur Katra - Bisalpur - Pilibhit

CLIENT

MINISTRY OF ROAD
TRANSPORT & HIGHWAYS

 Drawing Title:
 TYPICAL CROSS SECTION

 Drawing No. : Sheet :

 Scale : NTS
 06 OF 06

 Drn
 Dgn.
 Appd

 PRADEEP RAWAT
 LOVISH
 M.P.S
 NOV - 2018

CONSULTANT:

Chaitanya Projects Consultancy Pvt. Ltd.

in association with

Agnitio Infrastructure Projects Pvt. Ltd.

RN-73, Sector-62, Noida, Gautam Budh Nagar, Uttar

Pradesh-201309

Detailed Project Report

Chapter00:: Executive Summary

Consultancy Services for feasibility study and preparation of Detailed Project Report for improvement and up-gradation of in principle declared National Highways in the State of Uttar Pradesh- <u>Package No. III.</u>Bewar (on NH-34) - Fatehgarh - MiranpurKatra (on NH-30) - Bisalpur - Pilibhit on NH-730.

Package-IV (From Design Chainage Km 136+740 (Radhaita) to Km 183+380 (Pilibhit))

0.12.3 Horizontal Design of Project road

Horizontal Alignment

The proposed details of Horizontal curves and speed are tabulated as shown in Annexure of Horizontal report.

0.13 Road Junctions/ Intersections

There are 3 Major Junctions & 65 minor junctions that exists on the project road and detail of junctions are presented in table shown below –

The detail of Major Junctions are as follows:

S. No.	Location	At grade	At grade Sanarated		Category of Cross Road		
S. NO.	Existing Chainage		Separated	NH	SH	MDR	Others
1.	147+900	3-Arm ("T")	-	-	SH	-	-
2.	166+950	3-Arm ("T")	-	-	-	-	ODR
3.	183+682	4-Arm ("+")	-	NH	-	-	-

(NH: National Highway, SH: State Highway, MDR: Major District Road)

The detail of the Minor Junctions are as follows:

S. No.	Location	Type		
	From km	T-junction	Cross road	
1	138+000	T	-	
2	138+220	T		
3	139+200	T		
4	140+950	T		
5	141+000	T		
6	144+350	T		
7	146+300	T		
8	147+350	T		
9	147+895	T		
10	148+350		+	
11	148+780		+	
12	148+950		+	
13	148+310	T		
14	148+580	T		
15	148+660	T		
16	151+720	T		
17	152+000	T		
18	153+270	Y		



