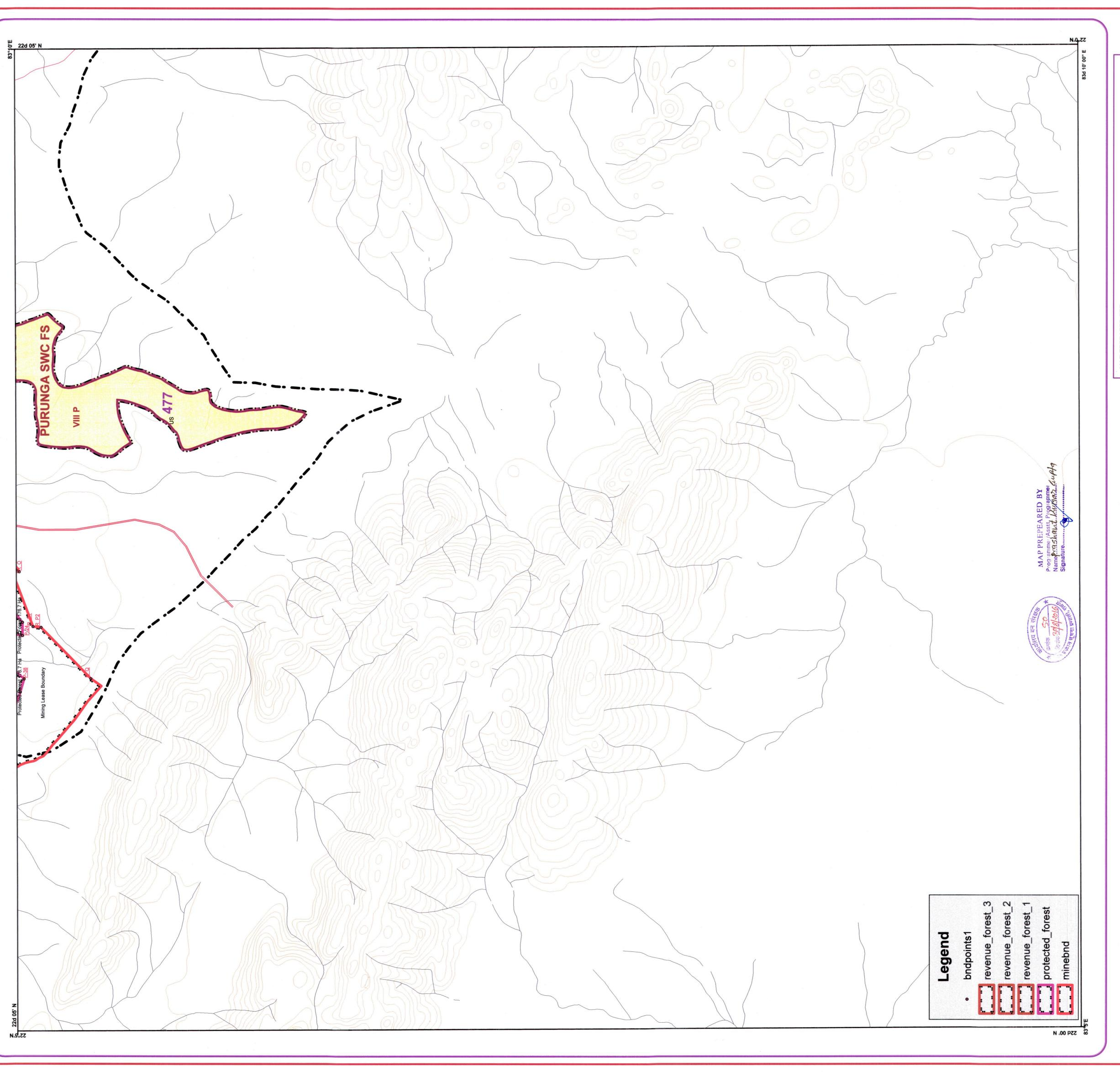
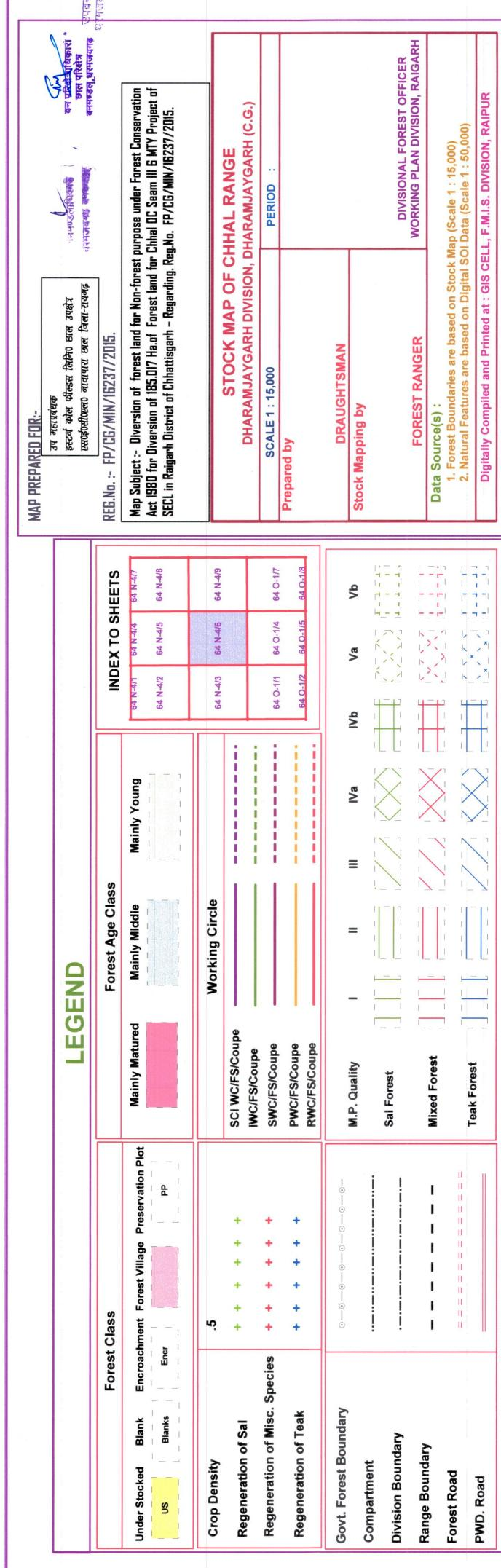
## Stock Map of Dharamjaygarh Division CHHAL RANGE

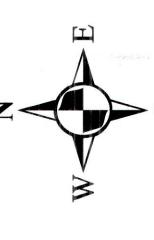
M M

SCALE 1: 15,000





## Map



22d 10' N mjaygarh NGE 507P Stock 1:15,000

वनमण्डल् धरमजनात	rpose under Forest Conservation hal OC Seam III 6 MTY Project of No. FP/CG/MIN/16237/2015.		PERIOD :		DIVISIONAL FOREST OFFICER	WORKING PLAN DIVISION, RAIGARH  ip (Scale 1: 15,000)	Data (Scale 1 : 50,000)  F.M.I.S. DIVISION. RAIPUR
MAP PREPARED FOR:- उप महाप्रबंधक इस्टर्ज कोल फील्डस सिमिए छाल उपक्षेत्र एस0ई0सीण्टल नावापारा छाल जिला-रायगढ़	ct :- Diver or Diversi igarh Dist	STOCK MAP OF CHHAL RANGE DHARAMJAYGARH DIVISION, DHARAMJAYGARH (C.G.)	SCALE 1: 15,000  Prepared by	DRAUGHTSMAN	Stock Mapping by	Data Source(s):  1. Forest Boundaries are based on Stock Map (Scale 1 : 15,000)	2. Natural Features are based on Digital SOI Data (Scale 1:50,000)  Digitally Compiled and Printed at: GIS CELL, F.M.I.S. DIVISION. RAIPUR
wp4q	64 N-4/7	64 N-4/8	64 N-4/9	Ş			
		64 N-4/2 64 N-4/5	64 N-4/3 64 N-4/6	,		K - 7	
MAP PREPEARED BY Programm Name Pressure. Signature.	- 64	64	49	<u> </u>			
	Mainly Young			N N			
END STREET WITH THE FOLK STREET WITH THE PROPERTY OF THE PROPE	Mainly Middle	Working Circle		=			
LEGEN	Mainly Matured	SCI WC/FS/Coupe	SWC/FS/Coupe PWC/FS/Coupe RWC/FS/Coupe	M.P. Quality	Sal Forest	Mixed Forest	Teak Forest
SS	int Forest Village Preservation Plot	+ + + + + + + + + + + + + + + + + + + +	+ + + + + + + + + + + + + + + + + + + +	-0-0-0-0-0-0-0		 	
Forest Class	Encroachment  Encr				•	•	- 11
	Under Stocked Blank US Blanks	Crop Density Regeneration of Sal	Regeneration of Misc. Species Regeneration of Teak	Govt. Forest Boundary	Compartment Division Boundary	Range Boundary Forest Road	PWD. Road