भारतीय राष्ट्रीय राजमार्ग प्राधिकरण



(सडक परिवहन एवं राजमार्ग मंत्रालय)

National Highways Authority of India (Ministry of Road Transport & Highways)

परियोजना 'कार्यान्वयन इकाई–मंगलूर/ Project Implementation Unit - Mangalore. डॊर नं. 3-29, 'बेतेल', तारेतॊटा, पंपवेल के पास (NH.66), मंगलूर – 575005. Door No. 3-29, "Bethel", Tharethota, Near Pumpwell (NH.66), Mangalore - 575005.

टेलिफोन / Telephone : 91-824-4264499 टेलिफैक्स / Telefax : 91-824-4254499 ई–मेल /e-mail: man@nhai.org

Собрански конструктичение и конструктичение и конструктичение и конструктичение и конструкти. Конструктичение и конструкти и конструкти. Конструкти и конструкти и конструкти. Конструкти и конструкти и конструкти. Конструкти.

No.12014/1/2011/PIU (Mnglr)/ 3

July 5, 2019

To **The Deputy Conservator of Forests** Karwar Division Karwar Uttara Kannada Dist

Sub: Diversion of 26.590 Ha forest land additional to 163.283 Ha for slope protection in the project 4 laning of Goa Karnataka Border - Kundapur Section of NH-66 (formerly NH-17) (Km.93.700 to Km. 283.300) (NHAI/DBFOII/DPR/01) to be executed as BOT (Toll) Project on DBFO Pattern under NHDP IV – Demarcation of Forest land proposed for diversion - reg.

Ref: 1) Proposal No : FP/KA/ROAD/34601/2018

2) Your office letter no B4/GFL/FCA/SR-11/2011-12 Dated 22-05-2019

3) Concessionaire Letter no IRBWTL/CTO/KKBOT/4309/2019 dated 05/07/2019

Sir,

With reference to the above subject and as requested vide your letter 2nd cited above, our Concessionaire has been instructed to demark the forest area proposed for diversion with boundary stones.

2. Accordingly, the Concessionaire vide letter No.4309 dt 05.07.19 has confirmed that the boundary stones are fixed to demark the additional land required for slope protection and this office confirms the same (Photographs attached).

3. In view of the above, it is requested to kindly process the proposal so that clearance may be obtained at the earliest from MoEF & FC.

Thanking you,

Yours faithfully

(Shishu Mohan) Project Director

Copy to:

The Deputy Commissioner, Karwar – for information please
Regional Officer, NHAI, Bengaluru – for information please
The Project Manager, M/s. IRBWTPL, Kumta – for information and n/a
The TL, M/s. Aecom-Rodic Honnavar – for information

Mumbai Office:

B-301, Universal Business Park, Kamani Oil Mill Road, Chandivli Estate, Andheri (E), Mumbai-400 072 = Tel: 91-22-6733 5900 = Fax: 91-22-6733 5905 = www.irb.co.in CIN: U45400MH2012PTC234786



IRBWTPL/CTO/KKBOT/4309/2019 05/07/2019

To,

The Project Director, National Highways Authority of India, (Ministry of Road Transport and Highways), **Project Implementation Unit- Mangalore,** Door No.3-29, Bethel, Tharethota, Near Pumpwell (NH-66), Mangalore-575005.

Project:-Four Laning of Goa / Karnataka Border to Kundapur section of NH-17 from Km.93.700 to Km. 283.300 in the state of Karnataka under NHDP Phase IV on Design, Build, Operate, Transfer (DBFOT) toll basis.

Subject:- Demarcation of additional forest land required for Slope Protection.

Ref :- 1] Your office letter no. 12019/1/2012/PIU(Mnglr)/67, dated: 22.04.2019. 2] IE letter no. AECOM/HWH/2019-20/GOA/4264, dated: 28.05.2019. 3] Your office letter no. 12019/1/2014/PIU(Mnglr)/173, dated: 31.05.2019.

Dear Sir,

This is with reference to the subject and letters cited above. Referring to the contents of your office letter referred at Sr no. (3) above, this is to inform you that the boundary pillars are fixed to demark the boundary of additional forest land required for slope protection. The photographs of the same is enclosed for ready reference.

This is submitted for your kind information and record please.

Thanking you, Cours faithfully,

Mohanadoss . S (Chief General Manager

Encl: As stated above.

CC .:- The Team Leader, M/s. AECOM Asian Company Ltd., Honnavar - For information please.

Registered Office : IRB Complex, Chandivli Farm, Chandivli Village, Andheri (E), Mumbai - 400 072. Tel: 91 - 22 - 6640 4220 • Fax: 91 - 22 - 6675 1024 • e-mail: info@irb.co.in • www.irb.co.in

Scanned by CamScanner

IRBWTPL/CTO/KKBOT/4309/2019 05/07/2019

IRB Westcoast Tollway Pvt Ltd

Four Laning of Goa/Karnataka Border to Kundapur Section of NH-17 From Km:93+700 to Km:283+300 In The State of Karnataka Under NHDP Phase-IV On Design, Build, Finance, Operate, Transfer (DBFOT) Toll Basis.

Photographs for Demarcation of Forest boundary Stone for Additional Forest Land Required

107+220 LHS



107+240 LHS



For IRB West Coast follway Pvt. Ltd. Authorised Signatory

Four Laning of Goa/Karnataka Border to Kundapur Section of NH-17 From Km:93+700 to Km:283+300 In The State of Karnataka Under NHDP Phase-IV On Design, Build, Finance, Operate , Transfer (DBFOT) Toll Basis.

Photographs for Demarcation of Forest boundary Stone for Additional Forest Land Required

107+400 RHS

107+420 RHS





For IRB West Coast follway Pyt. Ltd. Authorised Signatory

23

Four Laning of Goa/Karnataka Border to Kundapur Section of NH-17 From Km:93+700 to Km:283+300 In The State of Karnataka Under NHDP Phase-IV On Design, Build, Finance, Operate , Transfer (DBFOT) Toll Basis.

Photographs for Demarcation of Forest boundary Stone for Additional Forest Land Required

107+455 RHS



107+820 LHS



For IRB West Coast followay Prt. Ltd Authorised Signatory

23

Four Laning of Goa/Karnataka Border to Kundapur Section of NH-17 From Km:93+700 to Km:283+300 In The State of Karnataka Under NHDP Phase-IV On Design, Build, Finance, Operate , Transfer (DBFOT) Toll Basis.

Photographs for Demarcation of Forest boundary Stone for Additional Forest Land Required

109+960 LHS

110+060 LHS



For IRB West Coast Tollin av Bvt. Etd.

Authorised Signatory

23

Four Laning of Goa/Karnataka Border to Kundapur Section of NH-17 From Km:93+700 to Km:283+300 In The State of Karnataka Under NHDP Phase-IV On Design, Build, Finance, Operate , Transfer (DBFOT) Toll Basis.

Photographs for Demarcation of Forest boundary Stone for Additional Forest Land Required

110+160 LHS

110+260 LHS



For IRB West Coast Tollway Pvt. Ltd. Authorised Signatory

23

Four Laning of Goa/Karnataka Border to Kundapur Section of NH-17 From Km:93+700 to Km:283+300 In The State of Karnataka Under NHDP Phase-IV On Design, Build, Finance, Operate, Transfer (DBFOT) Toll Basis.

Photographs for Demarcation of Forest boundary Stone for Additional Forest Land Required

110+340 LHS

110+480 LHS



For IRB West Coast Tollway Pvt. Ltd. Authorised Signatory

23

Four Laning of Goa/Karnataka Border to Kundapur Section of NH-17 From Km:93+700 to Km:283+300 In The State of Karnataka Under NHDP Phase-IV On Design, Build, Finance, Operate , Transfer (DBFOT) Toll Basis.

Photographs for Demarcation of Forest boundary Stone for Additional Forest Land Required

111+830 LHS

111+860 LHS





For IRB West Coast Tollway Pvt. Ltd.

Authorised Signatory

23

Four Laning of Goa/Karnataka Border to Kundapur Section of NH-17 From Km:93+700 to Km:283+300 In The State of Karnataka Under NHDP Phase-IV On Design, Build, Finance, Operate , Transfer (DBFOT) Toll Basis.

Photographs for Demarcation of Forest boundary Stone for Additional Forest Land Required

111+880 LHS



111+890 LHS



For IRB West Coast Jollway Prt. Ltd Authorised Signatory

8 23

Four Laning of Goa/Karnataka Border to Kundapur Section of NH-17 From Km:93+700 to Km:283+300 In The State of Karnataka Under NHDP Phase-IV On Design, Build, Finance, Operate , Transfer (DBFOT) Toll Basis.

Photographs for Demarcation of Forest boundary Stone for Additional Forest Land Required

111+900 LHS



136+520 LHS



For IRB West Coast Jollway Prt. Ltd

Authorised Signatory

23

Four Laning of Goa/Karnataka Border to Kundapur Section of NH-17 From Km:93+700 to Km:283+300 In The State of Karnataka Under NHDP Phase-IV On Design, Build, Finance, Operate , Transfer (DBFOT) Toll Basis.

Photographs for Demarcation of Forest boundary Stone for Additional Forest Land Required

147+760 LHS



147+780 LHS



For IRB West Coast Tollway Pvt Etd Authorised Signatory

10 23

Four Laning of Goa/Karnataka Border to Kundapur Section of NH-17 From Km:93+700 to Km:283+300 In The State of Karnataka Under NHDP Phase-IV On Design, Build, Finance, Operate , Transfer (DBFOT) Toll Basis.

Photographs for Demarcation of Forest boundary Stone for Additional Forest Land Required

147+790 LHS

147+820 LHS



For IRB West Coast Tokway Pvt. Ltd Authorised Signatory

Four Laning of Goa/Karnataka Border to Kundapur Section of NH-17 From Km:93+700 to Km:283+300 In The State of Karnataka Under NHDP Phase-IV On Design, Build, Finance, Operate, Transfer (DBFOT) Toll Basis.

Photographs for Demarcation of Forest boundary Stone for Additional Forest Land Required



147+860 LHS

For IRB West Coast Tolly avort Ltd. Authorised Signatory

Four Laning of Goa/Karnataka Border to Kundapur Section of NH-17 From Km:93+700 to Km:283+300 In The State of Karnataka Under NHDP Phase-IV On Design, Build, Finance, Operate, Transfer (DBFOT) Toll Basis.

Photographs for Demarcation of Forest boundary Stone for Additional Forest Land Required



147+960 LHS



For IRB West Coast Tollway Pvt_Ltd

Four Laning of Goa/Karnataka Border to Kundapur Section of NH-17 From Km:93+700 to Km:283+300 In The State of Karnataka Under NHDP Phase-IV On Design, Build, Finance, Operate , Transfer (DBFOT) Toll Basis.

Photographs for Demarcation of Forest boundary Stone for Additional Forest Land Required

148+000 LHS

148+800 LHS



For IRB West Coast Tony av Pvt Ltd. Authorised Signatory

Four Laning of Goa/Karnataka Border to Kundapur Section of NH-17 From Km:93+700 to Km:283+300 In The State of Karnataka Under NHDP Phase-IV On Design, Build, Finance, Operate , Transfer (DBFOT) Toll Basis.

Photographs for Demarcation of Forest boundary Stone for Additional Forest Land Required



148+840 LHS



For IRB West Coast Tonway Pvt Ltd

15 23

Four Laning of Goa/Karnataka Border to Kundapur Section of NH-17 From Km:93+700 to Km:283+300 In The State of Karnataka Under NHDP Phase-IV On Design, Build, Finance, Operate, Transfer (DBFOT) Toll Basis.

Photographs for Demarcation of Forest boundary Stone for Additional Forest Land Required

148+860 LHS

148+880 LHS



For IRB West Coast Vollway Pvt. Ltd. Authorised Signatory

Four Laning of Goa/Karnataka Border to Kundapur Section of NH-17 From Km:93+700 to Km:283+300 In The State of Karnataka Under NHDP Phase-IV On Design, Build, Finance, Operate, Transfer (DBFOT) Toll Basis.

Photographs for Demarcation of Forest boundary Stone for Additional Forest Land Required



148+950 LHS


For IRB West Coast Tollway Pvt. Ltd Authorised Signatory

17


Four Laning of Goa/Karnataka Border to Kundapur Section of NH-17 From Km:93+700 to Km:283+300 In The State of Karnataka Under NHDP Phase-IV On Design, Build, Finance, Operate, Transfer (DBFOT) Toll Basis.

Photographs for Demarcation of Forest boundary Stone for Additional Forest Land Required

167+700 LHS



167+730 LHS



For IRB West Coast Tollway Pvt. Ltd. Authorised Signatory

18

Four Laning of Goa/Karnataka Border to Kundapur Section of NH-17 From Km:93+700 to Km:283+300 In The State of Karnataka Under NHDP Phase-IV On Design, Build, Finance, Operate, Transfer (DBFOT) Toll Basis.

Photographs for Demarcation of Forest boundary Stone for Additional Forest Land Required

167+760 LHS



167+780 LHS



For IRB West Coast Towway Pvt. Ltd. Authorised Signatory

19


Four Laning of Goa/Karnataka Border to Kundapur Section of NH-17 From Km:93+700 to Km:283+300 In The State of Karnataka Under NHDP Phase-IV On Design, Build, Finance, Operate, Transfer (DBFOT) Toll Basis.

Photographs for Demarcation of Forest boundary Stone for Additional Forest Land Required

167+800 LHS



167+860 LHS



For IAB West Deastorollway Pvt. Ltd

20


Four Laning of Goa/Karnataka Border to Kundapur Section of NH-17 From Km:93+700 to Km:283+300 In The State of Karnataka Under NHDP Phase-IV On Design, Build, Finance, Operate, Transfer (DBFOT) Toll Basis.

Photographs for Demarcation of Forest boundary Stone for Additional Forest Land Required

168+100 LHS



168+150 LHS



For IRB West Coast Tollway Pvt. Ltd

21


Four Laning of Goa/Karnataka Border to Kundapur Section of NH-17 From Km:93+700 to Km:283+300 In The State of Karnataka Under NHDP Phase-IV On Design, Build, Finance, Operate, Transfer (DBFOT) Toll Basis.

Photographs for Demarcation of Forest boundary Stone for Additional Forest Land Required

168+120 LHS



168+140 LHS



For IRB West Coast Tollway Pvt_Ltd.

Four Laning of Goa/Karnataka Border to Kundapur Section of NH-17 From Km:93+700 to Km:283+300 In The State of Karnataka Under NHDP Phase-IV On Design, Build, Finance, Operate, Transfer (DBFOT) Toll Basis.

Photographs for Demarcation of Forest boundary Stone for Additional Forest Land Required



168+180 LHS

168+220 LHS



For IRB West Coase Tollway Pvt. Ltd