CHECK LIST SERIAL NO. 6

Muck Disposal Plan for Dubling – Rishi Dogri – Lamche Dogri Road (25.00 km)

Brief Summary of Project:

Recognizing the need for the development of border road connectivity in Northern Region of the country, Ministry of Home Affairs, Department of Border Management, Govt. of India has entrusted The Central Public Works Department (CPWD) for the construction of high altitude hill roads to Indo – China Border under phase – II in the states of Uttarakhand, Himachal Pradesh & Jammu & Kashmir (now UT of Ladakh). This work is of National importance having strategic in nature from Border Security aspect.

The Road Dubling — Rishi Dogri — Lamche Dogri is a vital link road which is being constructed for ITBP to reach and to protect Indian Territory up to Line of Actual Control. Hence, this will be a very important road to transport ammunitions and Military personals up to border of India. Therefore diversion of required forest land will be essential for constructing the road. In addition to above forest patrolling will also be easy on this road. The Road Dubling — Rishi Dogri — Lamche Dogri passed through hilly mountainous terrain area of the Kinnaur Forest Division in the State of Himachal Pradesh. This is cold desert type area the weather is cold and harsh. Oxygen level is low. The road passes between altitudes of 14000 — 19000 ft. from **Above Mean Sea Level (AMSL)**. The proposal for construction of Road Dubling — Rishi Dogri — Lamche Dogri from Km- 0+000 to Km- 25+000 has been prepared as per Forest Conservation Act, 1980 for obtaining forest clearance from Govt. of India.

Necessity of Project:

The road proposed along the approved alignment is required by ITBP in order to establish connectivity between its Border Outposts at Dubling – Rishi Dogri – Lamche Dogri. The military preparedness and security benefits are particularly critical in this region given the long – standing border and territorial issues with India's Eastern neighbor, China which makes road connectivity of paramount importance so as to ensure easy mobilization of troops, artillery etc. as and when required.

Muck Disposal Plan

Approximately 354674 cum of muck are to be disposed off. Out of this 19836 cum muck will be utilized for side filling and raising the level of the road in fill sections and Hard rock quantity (Rebate are consider in Estimation) is 205090 cum. Hence the quantity of unusable muck which is to be disposed off = 334838. For the disposal, 4.9715 Ha of land is being requisitioned in addition to the land required for construction of road. Locations of this muck disposal sites totaling for 49715 sqm is marked on Georeference Map and Toposheet.

CHECK LIST SERIAL NO. 6

Geo Reference of Muck Disposal Area with location

	•	Longitude (E)			Latitude (N)			
S.No	Area	a 4im		Sec	Deg	Min	Sec	
	Sqm	Deg		1.56	31	44	43.51	
1	2000	78	34	14.01	31	44	31.72	
2	2000	78	34	32.64	31	44	23.39	
3	2000	78	34	9.40	31	44	29.33	
4	2000	78	34	31.82	31	44	20.13	
5	2000	78	34	53.71	31	43 44	52.74 12.41	
6	1715	78	34	47.82	31			
7	2000	78	34	43.75	31	44	32.33	
8	2000	78	34	52.91	31	44	12.80	
9	2000	78	34	1.58	31	43	52.62	
10	2000	78	35	58.67	31	43	34.92	
11	2000	78	34	56.77	31	44	6.51	
12	2000	78	34	1.69	31	44	25.33	
13	2000	78	35	2.18	31	44	7.21	
14	2000	78	35	7.43	31	43	39.23	
15	2000	78	35	20.89	31	43	12.63	
16	2000	78	35 35	12.88	31	43	42.92	
17	2000	78	35	11.50	31	44	10.85	
18	2000	78	35	20.99	31	44	2.91	
19	2000	78	35	20.05	31	43	32.47	
20	2000	78	35	38.88	31	43	7.39	
21	2000	78	35	47.36	31	42	39.88	
22	2000	78 78	36	9.82	31	42	24.40	
	25 2000		35	48.21	31	42	49.06	
24	24 2000		35	43.30	31	43	17.61	

Date: - 05/08/2021

Place: - Reckong Peo

Date: - 01/12/2021

Place: - Reckong Peo

Adarsh Kumar Mishra

Executive Engineer

ICBRPD-III, Reckong Peo

आदर्श कुमार मिश्रा

भा.बी.सी.स.परि.मंडल—॥,के.लो.नि.वि. रिकांग पिओ, किन्नीर, हिमाचल प्रदेश—172187

(Paginald Royston/A)

Counter Signed

Deputy Conservator of Forests,

Kinnaur Forest Divisions

Office Sealur Forest Division

Full Title of Project: Construction of high link road between Dubling – Rishi dogri – Lamche dogri Road Indo-China Border roads under Phase 2 in the state of Himachal Pradesh.

RECLAMATION PLAN FOR MUCK DUMPING

Approximately 354674 cum of muck are to be disposed off. Out of this 19836 cum muck will be utilized for side filling and raising the level of the road in fill sections and Hard rock quantity (Rebate are consider in Estimation) is 205090 cum. Hence the quantity of unusable muck which is to be disposed off = 334838. For the disposal, 4.9715 Ha of land is being requisitioned in addition to the land required for construction of road. After leveling, dumping sites will be rehabilitated by planting OBL plants. The reclamation plan for the dumping sites is prepared as under.

Area	Area in Hect.	Rate/ Ha.	Total Amount			
Oth Year (Plantation + Fencing)	4.9715	60150.00	299036			
1th Maint.	4.9715	6350.00	31569			
2nd Maint	4.9715	4300.00	21377			
3rd Maint.	4.9715	2250.00	11186			
4th Maint.	4.9715	2250.00	11186			
5th Maint.	4.9715	2250.00	11186			
6th Maint.	4.9715	2250.00	11186			
7th Maint.	4.9715	2250.00	11186			
8th Maint.	4.9715	2250.00	11186			
9th Maint.	4.9715	2250.00	11186			
10th Maint.	4.9715	2250.00	11186			
	TOTAL C.A SCHEME	441470				
DEPART	MENTAL CHARGES @1	77257				
CONT	INGENCY CHARGES @	22073				
GST FOR TH	E COST OF F/POST 1380	79464				
NSY CO	ST FOR PLANTS 838@	19274				
	GRAND TOTAL	639538				

Muck Dumping Certificate:-

It is certified that there is no trees/ shrub growth on the proposed land for dumping site. It is also certified that the said area will be developed by user agency.

(Adarsh Kumar Mishra)

Executive Engineer (CPWD)

Deputy Conservator of Forests,

Kinnaur Forest Division

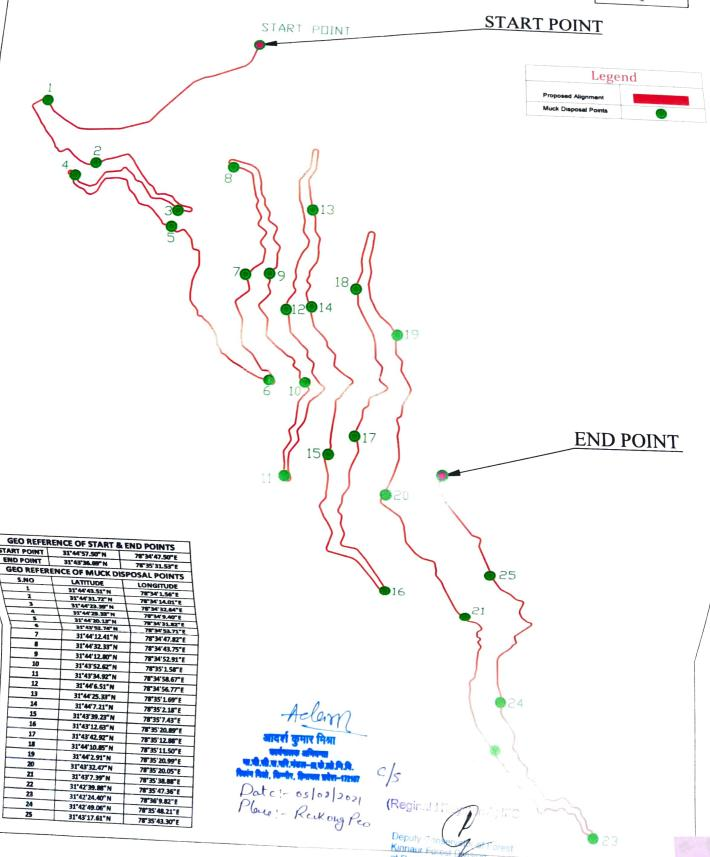
भा.ची.सी.स.परि. मंडल—॥, के.लो.नि.वि. रिकांग पिओ, किन्नौर, हिमाचल प्रदेश—172107

Date: 01/2/2021 /S
Place: Reckong Peo

Deputy Conservator of Forests, Kinnaur Forest Division at R/Peo HP

DUBLING-RISHI DOGRI-LAMCHE DOGRI GEO REFERENCE OF MUCK DISPOSL POINT TOTAL :-25K.M. LENGTH

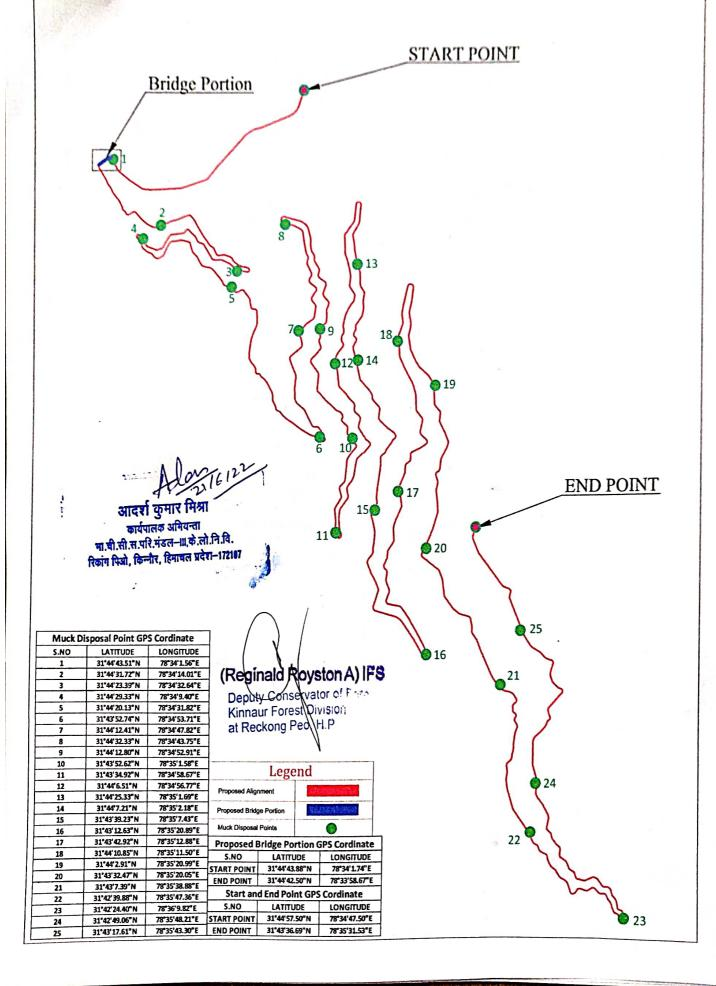




01/12/2021

DUBLING-RISHI DOGRI-LAMCHE DOGRI GEO REFERENCE OF MUCK DISPOSL POINT TOTAL :-25K.M. LENGTH





Pa Vi	NAME OF THE ROAD Description Total Cutting in Board	:- DUBLING	DIEW DOS						
	Description	Holt	MISHI DOG	RI-GANGT	ANG BRALA	M(Length-	25 Km)	methic - 1	es and the same of
	Total Cutting in Road	Cum		1/4	Oty.		1		
	Reuse of material	Cum		-	559741				
	Reuse of stone (hard rock) material for	1.(11)			205000				
	making breast wall and retaining wall	Cum							
	Total	Cum			75621.28				
	Add for Swelling factor 20 %	Cum			279031.7			4	
	Total Dumping material in Cum	Cum			55806.34				
				Sau 2 24	334838.1				
	Muck Dumping Site = 25 nos.			Say 3,34,838.00 cum					
SR. NO		UNIT	No. of Structure	Length	Breadth	Height	QTY.	RATE (IN	AMOUNT (in RS.)
1	Cost of Surveying and Investigation	Lump sum		1			1	25000	25000.00
2	Earthwork in excavation of foundation	Cum	25	100	2.60	0.5	3250	226	
3	Providing Stone Filled Gabion Wire Crates for protection works	Cum	25	100	Area =	9.33	23325	1955	734500.00 45600375.00
AE	Plantation of Plants	per plant	25	-100	Alea-	9.33	5000	30	150000.00
4	Digging of pit for plantation	Nos	25				5000	40	200000.00
5	Cost of Barbed Wire Fencing for protection of Plants @Rs/ 25-per plant	Nos	. 25				5000	25	125000.00
6	Salary for Gardener for 5 years @ Rs. 3500 -per month	Months					60	3500	210000.00
1	years @ Rs.100/-per day	Year 					2.5	36500	91250.00
8	Reclamation and Restoration	Lump sum		1	- 15a V	^ -	1	75000	75000.00
9	Landscaping and Beautification.	Lumpsum					1	75000	75000.00
	and the second s						Total Am		47286125.00

Note:-

1) Biological measures cost for stablization of muck dumping at site

2) Cost of engineeering measures 46334875.00

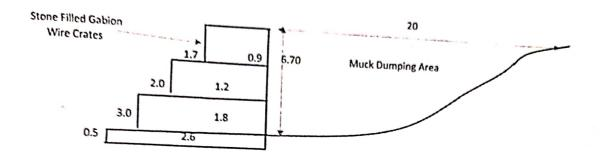
951250.00 US NO. 346334875.00 US NO. 346334875.00

आदर्श कुमार मिश्रा कार्यपासक समियन्ता भा.भी.सी.स.परि.मंडल-॥.के.लो.नि.वि. रिकांग पिओ, किन्नीर, हिमाचल प्रदेश-172187

(Reginald Royston A) IFS
Deputy Conservator of Forests,
Kinnaur Forest Division at R/Peo HP.

Area of Muck disposal (Sketch not to Scale)

	Length	Width	Height	
Meter	100	20	6.70	



आदर्श कुमार मिश्रा कार्यपासक अभियन्ता मा.बी.ती.ता.पारे.मंडल-मा.के.सो.नि.वि. रिकांन पिखी, किन्नीर, हिमाचल प्रदेश-112181

आहर्य छुमार मिहा श्राहेषण्ड शरीपना श्राहीती पनारितं

(Reginald Royston A) IFS
Deputy Conservator of Forests,
Kinnaur Forest Division at R/Peo HP,