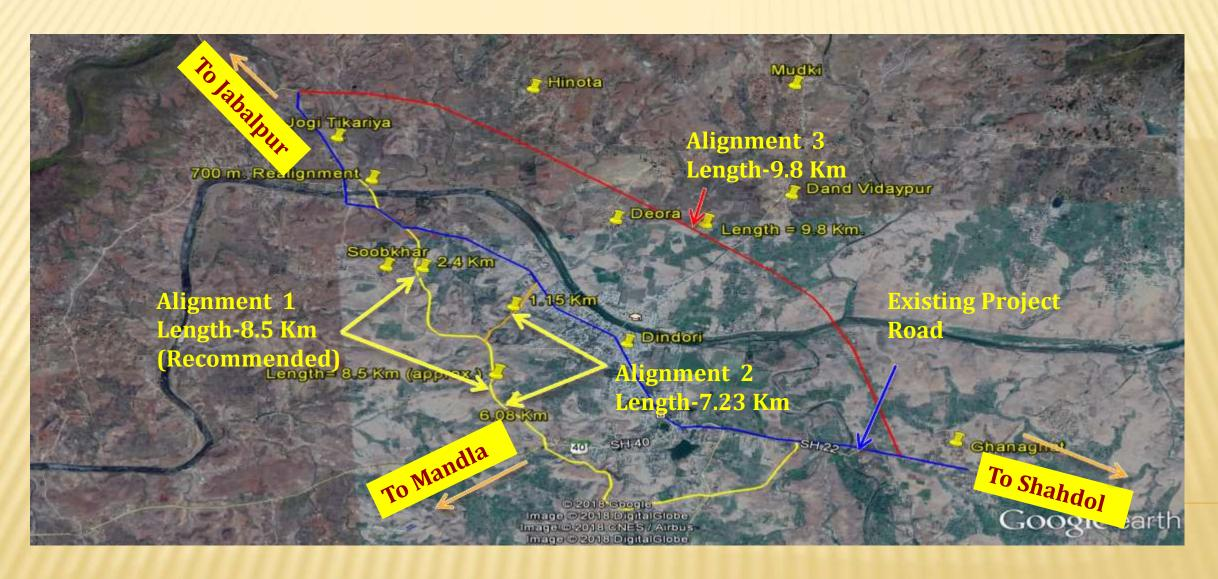
PROPOSED DINDORI BYPASS



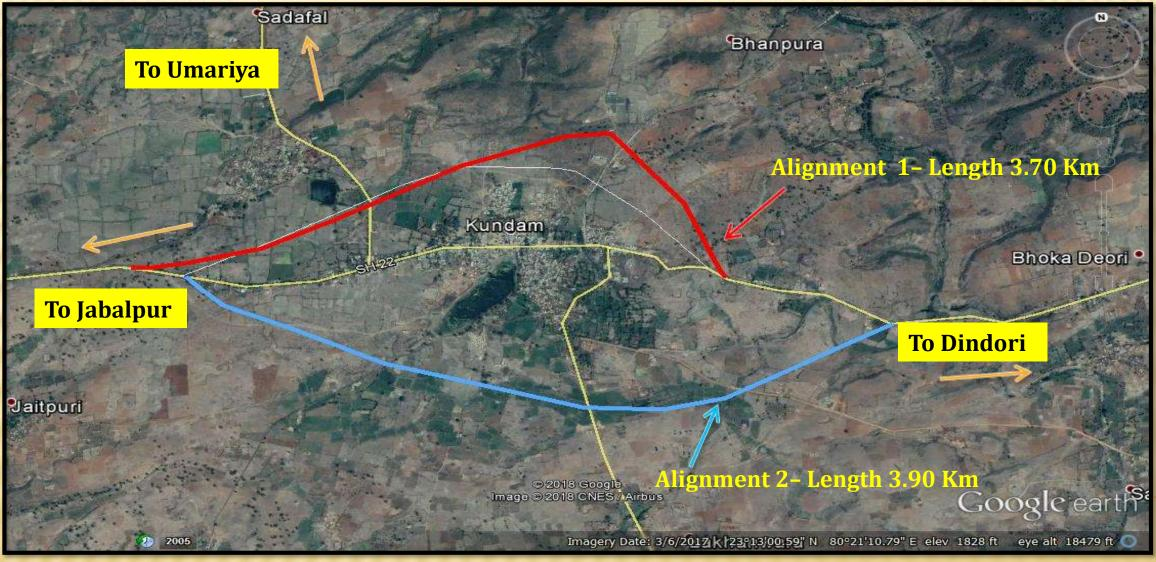
Project Road Passes through Dindori Town which is densely Populated & there is no Right of way Available. So, Dindori Bypass is proposed.



Comparative Study for Dindori Bypass

Option	Alignment -I (Recommended) (Yellow)	Alignment –II (Orange)	Alignment -III (Red)
Length Along Alignment	8.50 Km	7.23 Km	9.80 Km
CD Structures	26	22	29
ROB			
Type of Land Acquistion	Agriculture	Agriculture	Agriculture
Land Required	38.2 Hectare	32.54 Hectare	44.1 Hectare

PROPOSED KUNDAM BYPASS



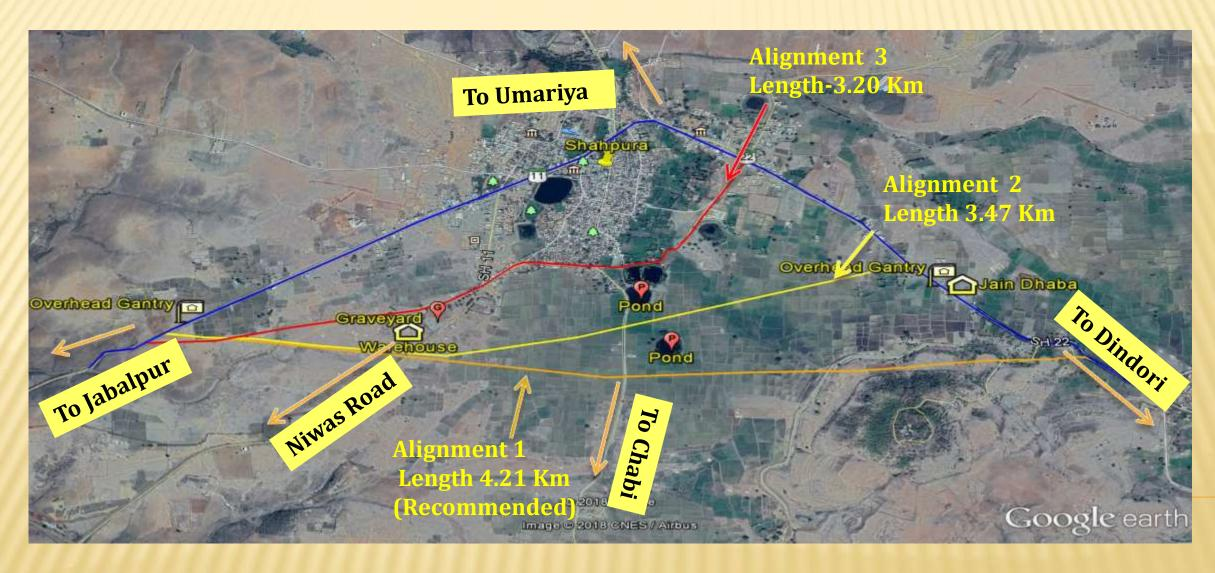
Project Road Passes through Kundam Town which is densely Populated & there is no Right of way Available. So, Kundam Bypass is proposed.



Comparative Studies for Kundam Bypass

Option	Alignment -I (Recommended) (Red)	Alignment –II (Blue)	
Start/End Existing Chainage	Start at Km 35+000 & Ends at Km 38+700	Start at Km 35+400 & Ends at Km 39+3x00	
Length Along Alignment	3.70 Km	3.90 Km	
CD Structures	10	11	
ROB			
Type of Land Acquistion	Agriculture	Agriculture	
Land Required	16.7 Hectare	17.5 Hectare	
Cost	28 Crore	30 Crore	

PROPOSED SHAHPURA BYPASS



Project Road Passes through Shahpura Town which is densely Populated & there is no Right of way Available. So, Shahpura Bypass is proposed.



Comparative Studies for Shahpura Bypass

Option	Alignment –I (Recommended) (Yellow)	Alignment –II (Orange)	Alignment –III (Red)
Length Along Alignment	4.21 Km	3.47 Km	3.20 Km
CD Structures	13	11	10
ROB			
Type of Land Acquistion	Agriculture	Agriculture	Agriculture
Land Required	18.95 Hectare	15.6 Hectare	14.4 Hectare