


CONFIDENTIAL
FOR DEPARTMENTAL USE ONLY
NOT FOR EXPORT







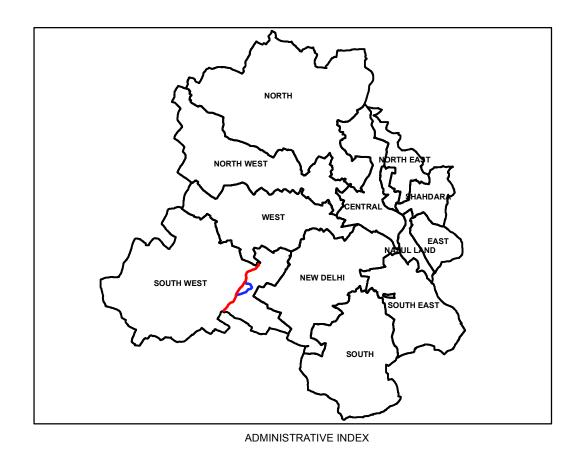
Legend

O Reference Point

400 KV Line (Original Route)Path Measure

220KV D/C Line

Pocket inside Forest Land



ONLY LIMITED DETAILS HAVE BEEN SHOWN

Projection - UTM Datum - WGS 84

1.5 3 4.5 6

1:50,000

For further details about this map, please contact

Managing Director

Geospatial Delhi Limited

(A Govt. of NCT of Delhi Company)

3rd Level, 'C' Wing, Vikas Bhawan - II,

Civil Lines, New Delhi - 110054

www.gsdl.org.in

Reproduction in whole or part by any means is prohibited without the written permission of GSDL.

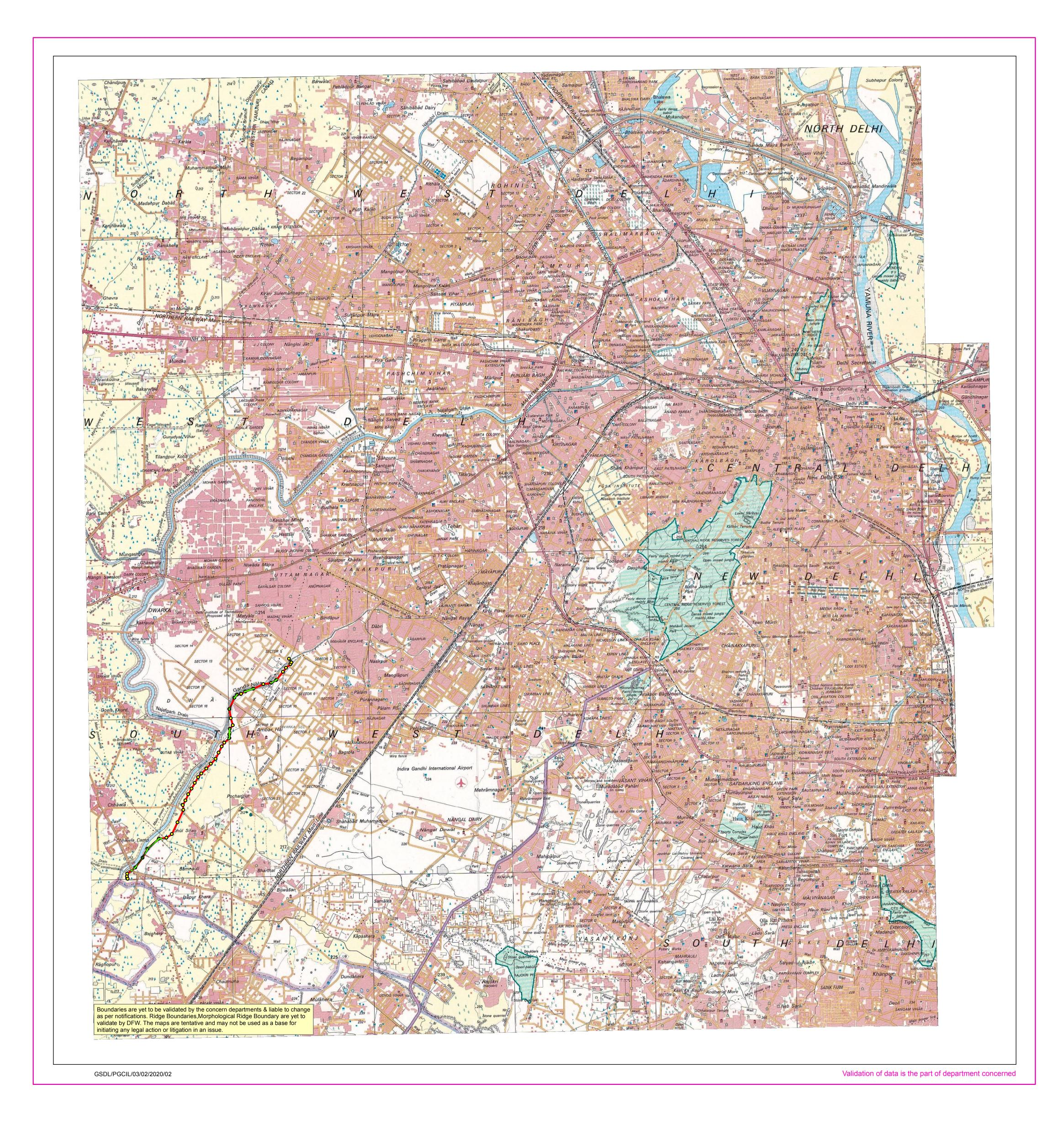
GSDL is providing the map/data which is generated through technological means and

accurate to a particular extent only.

The responsibility of validation lies with the department concerned.

C DELHI GOVERNMENT COPYRIGHT, 2012

Map of Original Route of LILO of 400KV Bamnauli - Jhatikara T/L at Dwarka



Area Details falling Inside Forest Land (Original Route)	
Α	3997.776
В	37940.1283
С	4452.9182
D	5088.7171
Е	439.3329
F	134.2978
G	259.5451
Н	17315.2506
1	3420.0684
J	712.015
K	8110.3149
L	15726.9026
М	4703.6126
N	5880.091
0	730.8485
Р	824.3923
Total Area	109736.2113