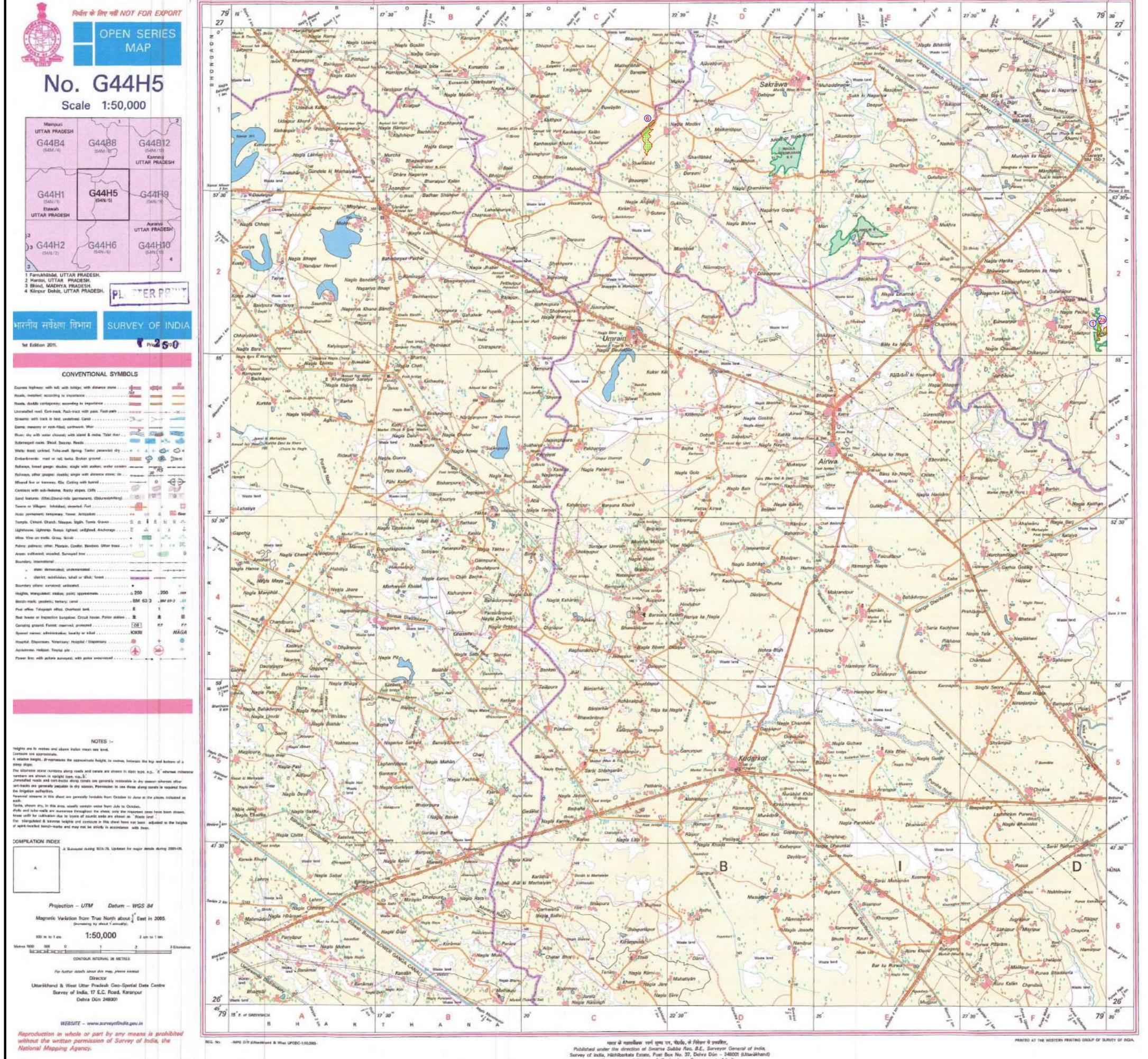
Land Identified in Kannauj Forest Division and Showing on Topo Sheet "For Compensatory Afforestation in lieu of Protected Forest Land Proposed for Diversion in Kannauj Forest Division for "Construction of Aligarh to Kanpur Section of NH-91 at km 289.000 to km 356.000 in the state of Uttarpradesh"



Kannauj Forest Division

C GOVERNMENT OF INDIA COPYRIGHT, 2016

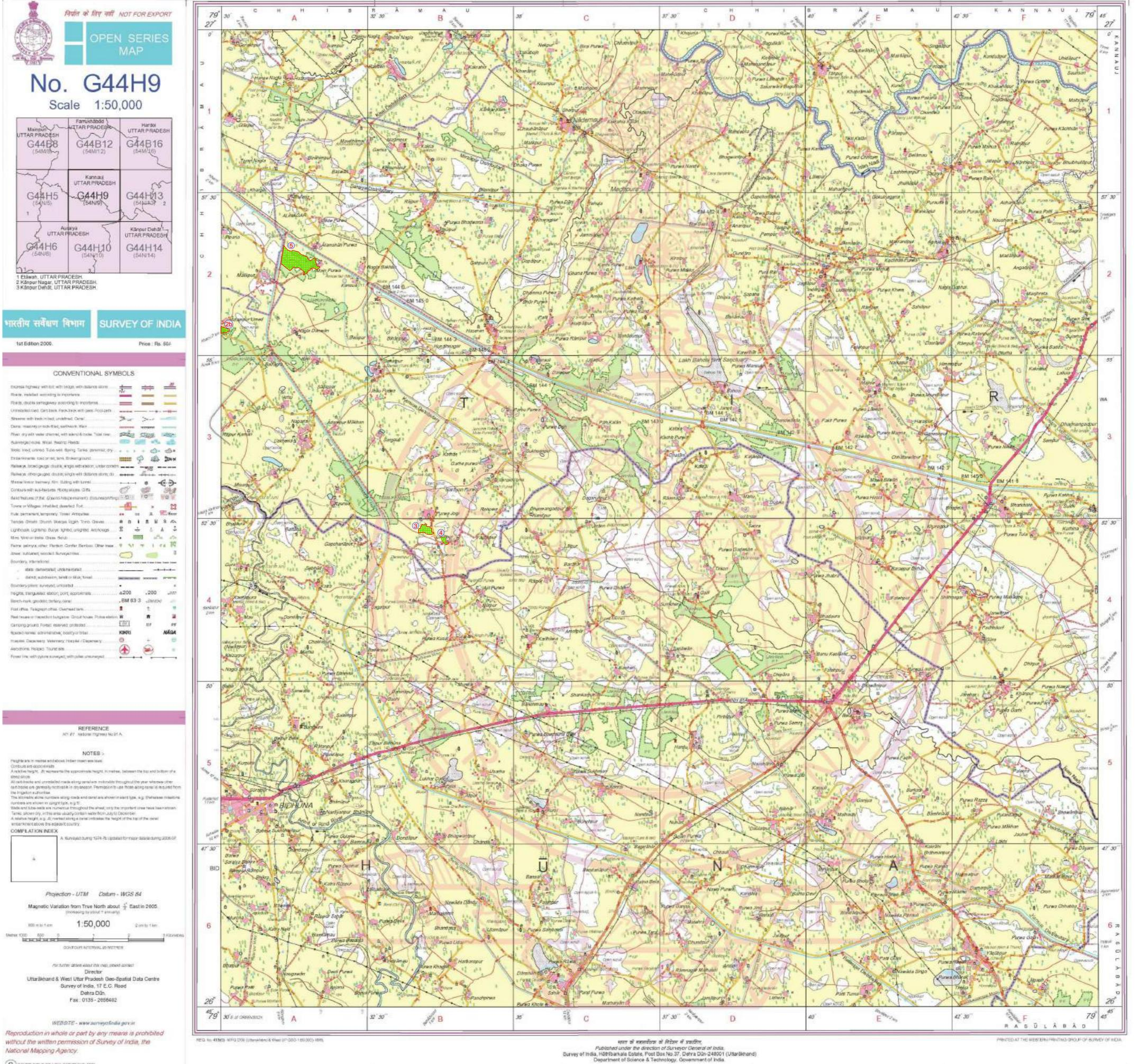
Department of Science & Technology, Government of India.

Legend **Compensatory Afforestation Location** * * * * * * * * * *

Location

- (1) Adampur Forest Block-1 (2a) Adampur Forest Block-2
- (6) Sharifabad Forest Block
- Area
- = 04.000 hectare (Chhibramau Forest Range)
- = 01.800 hectare (Chhibramau Forest Range)
- = 15.656 hectare (Chhibramau Forest Range)


Land Identified in Kannauj Forest Division and Showing on Topo Sheet "For Compensatory Afforestation in lieu of Protected Forest Land Proposed for Diversion in Kannauj Forest Division for "Construction of Aligarh to Kanpur Section of NH-91 at km 289.000 to km 356.000 in the state of Uttarpradesh"




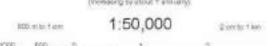
Kannauj Forest Division













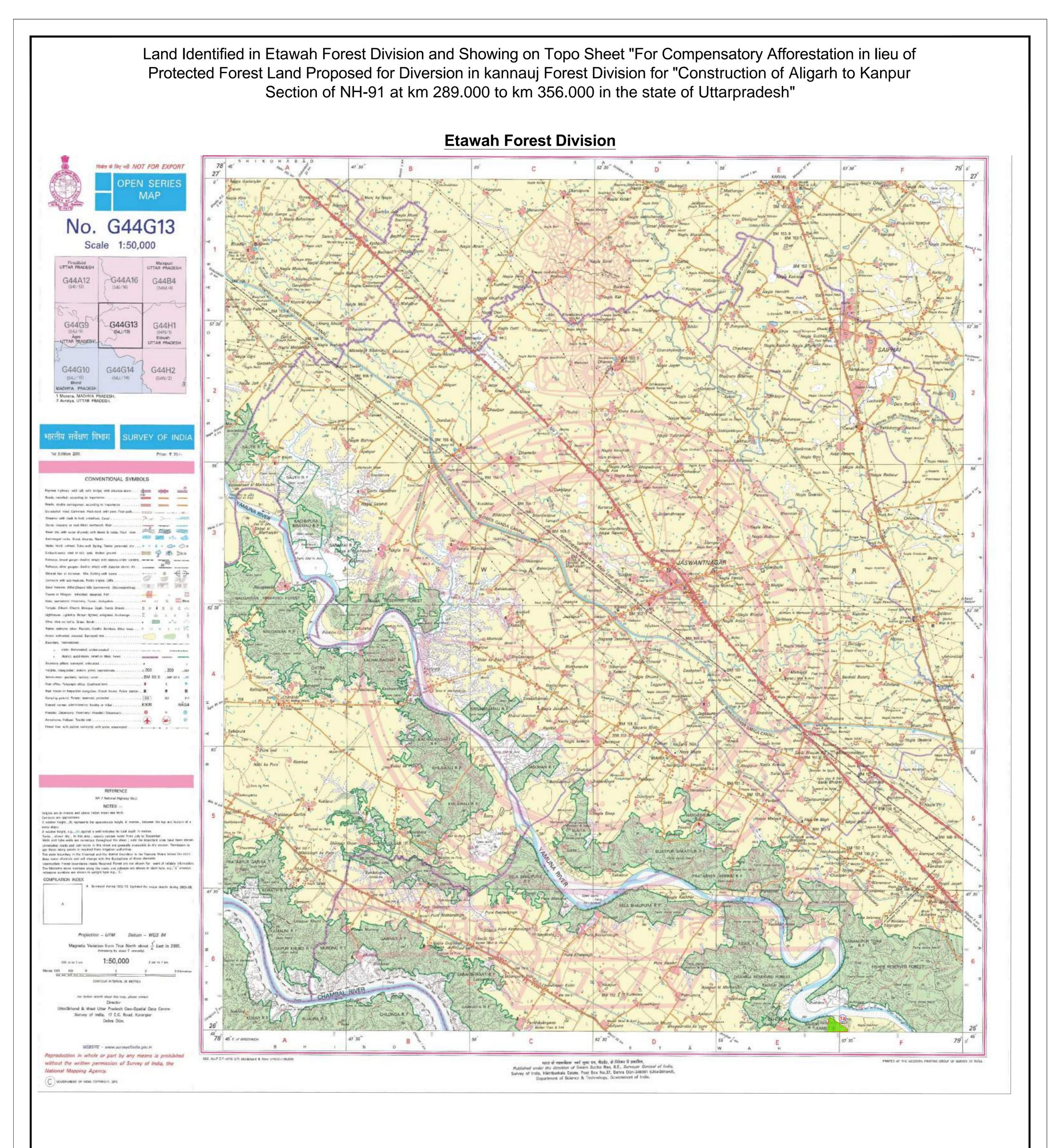
National Mapping Agency.



Legend **\$ \$ \$ \$ \$** ◊ ◊ ◊ ◊ ◊ Compensatory Afforestation Location \$ \$ \$ \$ \$ \$ \$

Location Area (3) Banganwa Forest Block-1 = (4) Banganwa Forest Block-2 = (5) Kansuaa Forest Block

(2b) Adampur Forest Block-1 = 03.200 hectare (Chhibramau Forest Range) 08.000 hectare (Chhibramau Forest Range) 02.000 hectare (Chhibramau Forest Range) = 44.000 hectare (Chhibramau Forest Range)

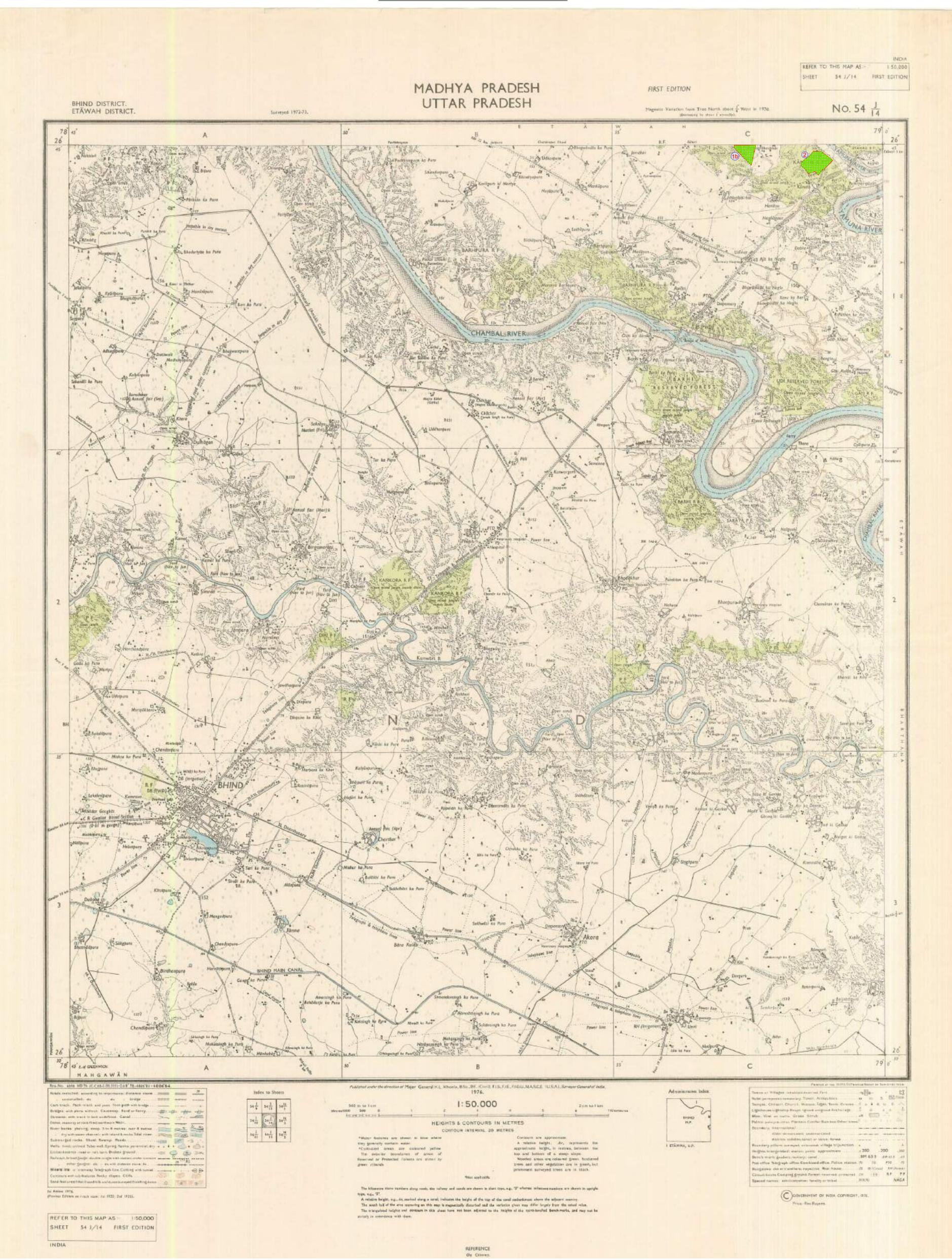


Legend Compensatory Afforestation Location

LocationArea(1a) Bhaguati Nagla Kachar = 18.5 hectare (Badhapura Forest Range)

Sheet-01

Land Identified in Etawah Forest Division and Showing on Topo Sheet "For Compensatory Afforestation in lieu of Protected Forest Land Proposed for Diversion in kannauj Forest Division for "Construction of Aligarh to Kanpur Section of NH-91 at km 289.000 to km 356.000 in the state of Uttarpradesh"



Etawah Forest Division

Legend

Location

Area

(1b) Bhaguati Nagla Kachar = 21.5 hectare (Badhapura Forest Range)

(2) Kamet

= 40.0 hectare (Badhapura Forest Range)



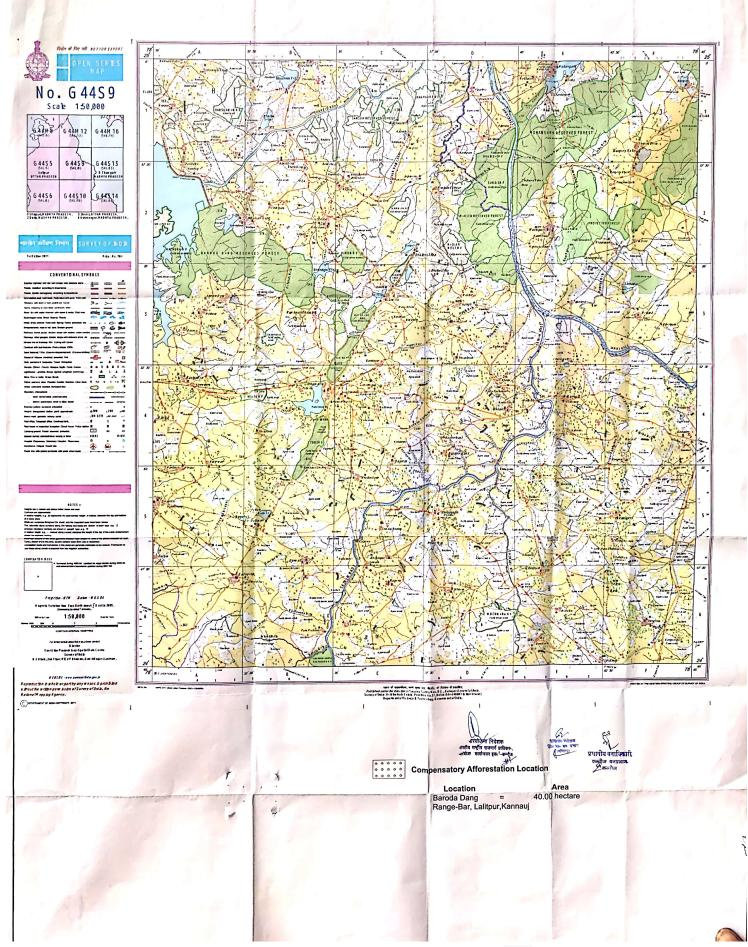
भारत के नडलर्वेक्षक सामें सुम्बा वय, बीठ ईठ, के सिवेक्षन में प्रकाशित, Published under the direction of Swama Subba Rso, B.E., Surveyor General of India.

Sheet-03

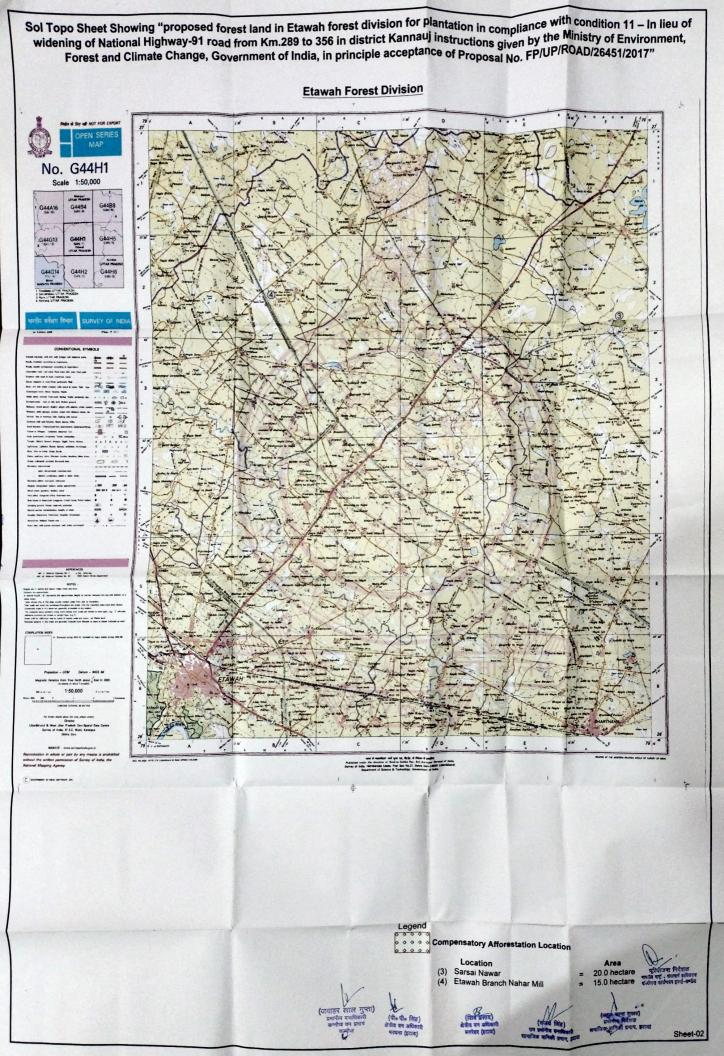
National Mapping Agency.				ala Estata, Post Box No. 37, Dehra Dün - 248001 (Uttaräkhand), t of Solence & Technology, Government of India.
C DOVERNMENT OF MOXA COMMENT, SET.	Υ.		l.	1

Legend **** ♦ ♦ ♦ ♦ Compensatory Afforestation Location **\$ \$ \$ \$** \$ \$

Location Area 40.0 hectare (Badhapura Forest Range) Jarhouli = (3)




Scanned with OKEN Scanner



SOI TOPO SHEET SHOWING PROPOSED COMPENSATORY AFFORESTATION LAND IDENTIFIED IN PAI VAN BLOCK AND KHILAWALI VAN BLOCK IN AGRA FOREST DIVISION FOR COMPENSATORY AFFORESTATION FOR 'DIVERSION OF PROTECTED FOREST LAND FOR REHABILITATION AND UP-GRADATION TO 4-LANE WITH PAVED SHOULDERS CONFIGURATION FROM NAVI GANJ TO MITRASEN SECTION (KM 289.000 TO KM 356.000) PACKAGE-IV SECTION OF NATIONAL HIGHWAY-91 IN KANNAUJ DISTRICTS IN THE STATE OF UTTAR PRADESH'







Reproduction in whole or part by any means is prohibited without the written permission of Survey of India, the National Mapping Agency.

(C) GOVERNMENT OF INDIA COPYRIGHT, 2011.

REG. No.P D F-WPG D 11 (Utträkhand & West UPGDC-1:50,000)

भारत के महासर्वेक्षक स्वर्ण सब्वा राव, बी०ई०, के निदेशन में प्रकाशित, Published under the direction of Swarn Subba Rao, B.E., Surveyor General of India, Survey of India, Häthibarkala Estate, Post Bcx No.37, Dehra Dün-248001 (Uttaräkhand), Department of Science & Technology, Government of India.

PRINTED AT THE WESTERN PRINTING GROUP OF SURVEY OF INDIA.

ঢ়	ঢ়	ঢ়	لأ	
<₽	<₹	<₽	<₽	
<₽	<₽	夺	<≄	

Compensatory Afforestation Location

Location Pai Van Block, Range-Jaitpur, Kannauj	=	Area 10.00 hectare
Khilawali Van Block, Range-Jaitpur, Kannauj	=	10.00 hectare