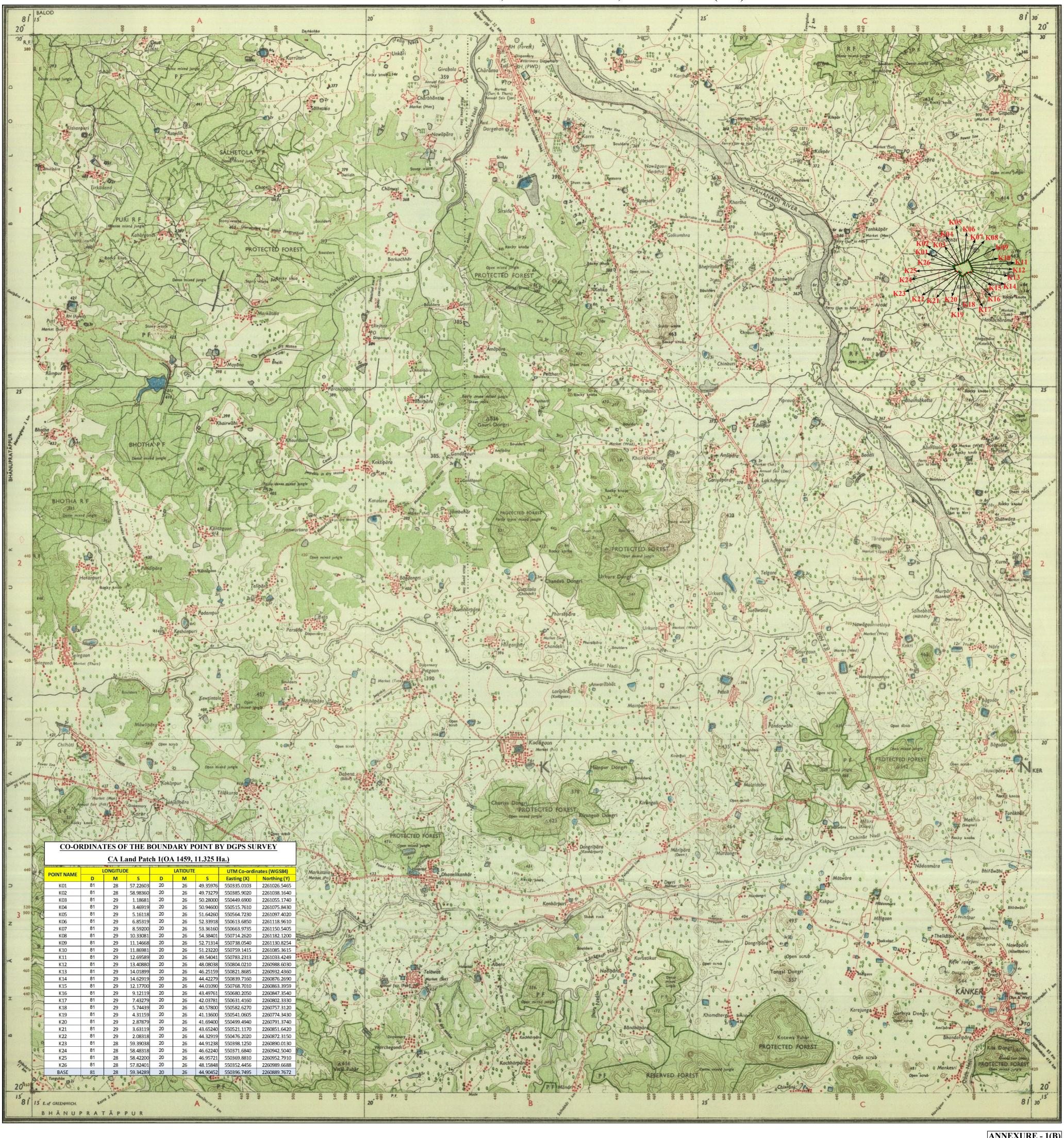

SUPERIMPOSED DGPS SURVEYED CA LAND AREA PATCH NO.-1 (OA-1459) ON TOPOSHEET MAP (Map No.- 64H/7) FOR FOREST LAND DIVERSION PROPOSAL OF GOVERNMENT MEDICAL COLLEGE BUILDING OF HEALTH DEPARTMENT LOCATION AT VILLAGE- KOTELA, TEHSIL-CHARAMA, DIST. -KANKER (C.G.)






do. : bridge

talled: according to importance: distance stone .

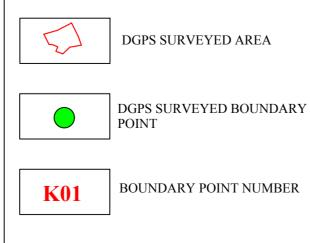
Pack-track and pass. Foot-path with bridge ...

rith piers: without. Causeway. Ford or Ferry....

ures:(I)flet/2) sand-hills and dunes (surveyed)(3) shifting dunes








INDEX



VILLAGE - KOTELA

TEHSIL - CHARAMA, DISTRICT - KANKER (C.G.) CA LAND SURVEYED AREA - 11.325 Ha.



[GEOLOGIST]

ALOK VERMA [SR. MANAGER]

CHECKED BY **EMPANELMENT** OUR FIRM SIDDHARTH GEO CONSULTANTS AUTHORIZED



CHEIF MEDICAL AND HEALTH OFFICER

Uttar Bastar, Disrict - Kanker Chhattisgarh

FOR DGPS SURVEY IN CHHATTISGARH UNDER VIDE

THEIR LETTER NUMBER F7 - 14/2013/12, DATED 10/11/2014



VINOD MARKAM

SIDDHARTH GEO CONSULTANTS 621/3, BEHIND LIFEWORTH HOSPITAL RAMKUND SAMTA COLONY RAIPUR (C.G.)