

26

Full Title of the Project: Diversion of 0.0124 ha. Forest land for access to Gyan Ganga Polytechnic at village Salpani Khurd on Thanesar Jhansa Road between Km 13-14 L/Side, under Forest Division & Distt. Kurukshetra, Haryana.

File No. : FP/HR/ROAD/15378/2015

Date of Proposal: 8.12.2015

CHECK LIST SERIAL NUMBER: 17
LOCATION MAP



Location Map of Non Forest/Degraded Forest Area identified for Compensatory Afforestation in lieu of proposal for diversion of **0.0124** Ha. of forest land for access to Gyan Ganga Polytechnic at village Salpani Khurd on Thanesar Jhansa Road between Km 13-14 L/Side, under Forest Division & Distt. Kurukshetra, Haryana.

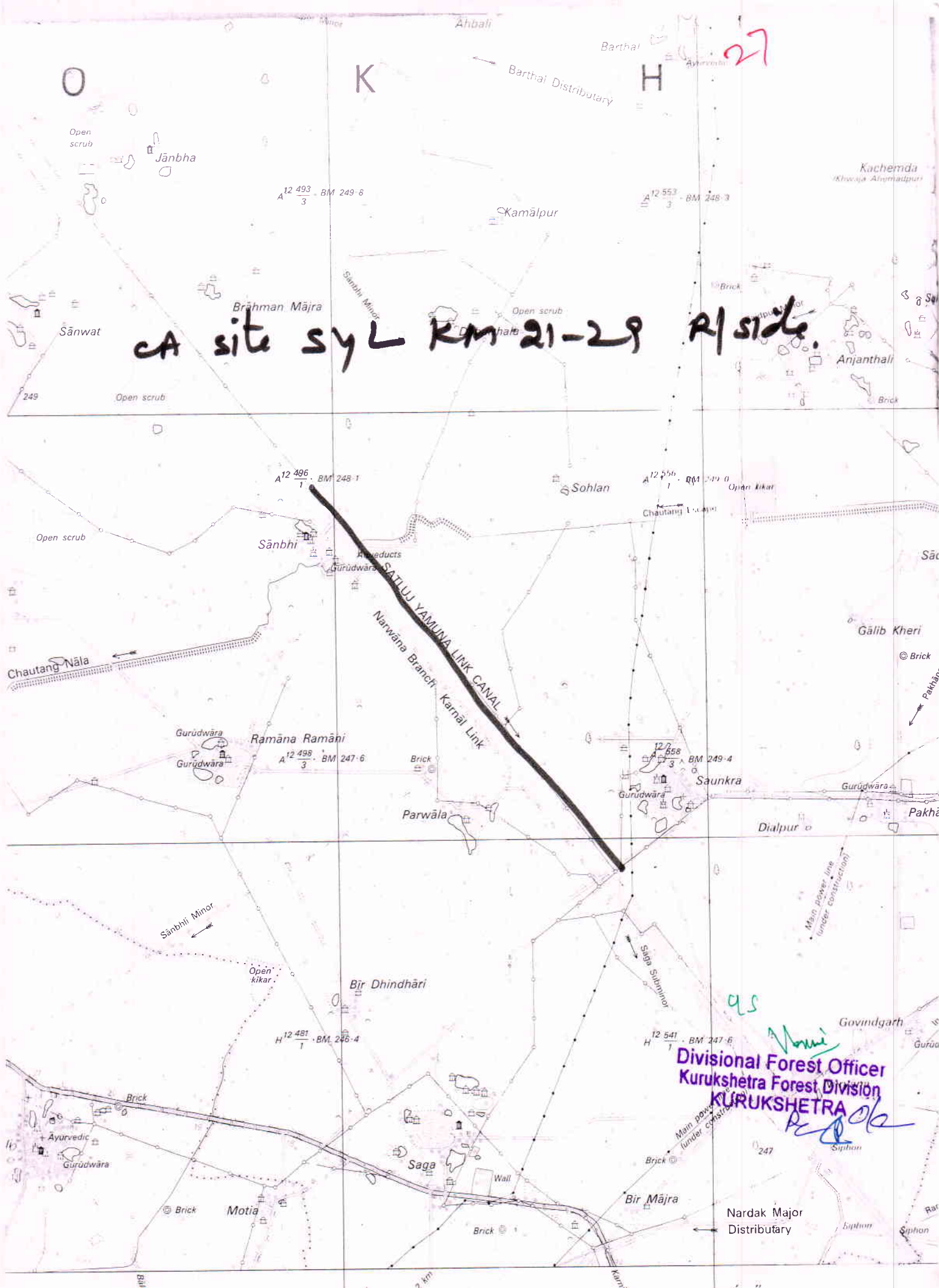
Village: ----- Tehsil **Thanesar** District: **Kurukshetra** Forest Division **Kurukshetra** Forest Range:- **Thanesar** Block No./Compartment No./Survey No.:- **SYL Km 21-29 R/Side** Area:- **0.050 Hact.**

Longitude: 30°06'45.71"

Latitude: 76°46'59.79"

Map attached
Area to be taken for Compensatory Afforestation


Divisional Forest Officer
Divisional Forest Officer
KURUKSHETRA
Kurukshetra Division
Kurukshetra 



CA site SY L KM 21-29 R/ side.

95
Divisional Forest Officer
Kurukshetra Forest Division
KURUKSHETRA