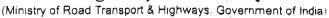

भारतीय राष्ट्रीय राजमार्ग प्राधिकरण

(सड़क परिवहन और राजमार्ग मंत्रालय, भारत सरकार) National Highways Authority of India





91012/1/2023/PKG-2/Forest/PIU-MBD 27171.

16.11.2023

To,

DFO Moradabad.

Social Forestry Division

Moradabad

Sub:

Diversion of 63.5796 ha protected forest land for "Improvement and Up-gradation of Moradabad - Kashipur section of NH-734 including Moradabad bypass under NHDP phase-VII in the state of Uttar Pradesh. **Package-II:** Moradabad - Kashipur Road (Length= 39.750 km) Start from Ch. 0+00 (Existing Km. 389+00) at Bijna and ends at Ch. 39+750 at UP/UK Border near Dhandi River.

Reg: Essential Details Sought by Integrated Regional Office, MoEF&CC Lucknow

Ref:


(i) Your Letter no. 626/14 - 1 dated 06.09.2023.

(ii)MOEF&CC IRO, Lucknow letter no. 8b/UP/06/162/2023/FC/973 dated 24.08.2023.

Sir,

Please refer to the letter under ref.(ii) vide which EDS (10 points) has been raised by IRO, MOEF&CC on the subject proposal. The point wise compliance of the same is as under:-

S. N.	EDS Observation	Compliance / Reply
	3.	* ₂
1	The KML file of the area proposed for diversion is incorrect. As per the uploaded KML file area proposed for diversion is 0.22 ha which is not matching the proposed area. This needs to be rectified.	5
E.S.	e *	
a		2 g 2
	KML file of the chainage points of the area proposed for diversion needs to be uploaded on PARIVESH portal.	The KML file with chainage points of the area proposed for diversion has been uploaded on Parivesh portal.
2-	* :	9F3
į		e 3
	9	Sex



Web Site: http://www.nhai.org

The NET suitable area for plantation as per GIS-DSS analysis is 124.33 ha, which is lower than the actual required CA land area.

The net suitable area for plantation provided by concerned DFO's is 127.26 ha. The details of area provided for plantation is depicted in the table below:

Sl.	Concern	Forest Block	Area
no	DFO	Lorest prock	(Hectare)
_	טוט	At also assured	12.16
1.	-	Mohanpur	12.16
		Van block	
2.	Bijnor	Kadarpur	14.96
		Jaswant van	
		block	
3.	Mirzapur	Vindamphal	17.95
		Mirzapur	5
4.		Khara Beet	17.37
		Kaksh 2B,	
		Bhag-2	
		Badkala	
5.	1	Chapri Beet	22.80
٦.	^	Kaksh 2B,	22.00
		Bhag-1	
	5	Badkala	
6.	Saharanpur	Badshahibagh	10.79
0.	Sanaranpar	Beet Kaksh	10.79
		1B Bhag-3	į.
		Badkala	
			11.47
7.		Khairowali	11.47
		Kaksh 2B	
		Purvi Beet,	
		Bhag-1	
	55	Badkala	<u> </u>
8.		Khairowali	9.47
		Kaksh 2B	
		Purvi Beet,	
	5	Bhag-2	
	\ \ \ \ \ \ \ \ \ \ \ \ \ \ \ \ \ \ \	Badkala	
9.		Khairowali	10.29
		Kaksh 2B	
	- S	Purvi Beet,	
		Bhag-3	
D 0		Badkala	
+		Total CA	
		land (in Ha)	127.26
L		ianu (ili na)	



3

As per the Geo-referenced map of the proposed CA land positional error has been found. The KML file/Geo-referenced map of the proposed CA land needs to be rectified. (Note: only two Geo-referenced map of the proposed CA land is correct namely Danti K no.-1, 17.95 ha Range Vindamfal Mirzapur, and Kadarpur Jaswant Forest block 14.96 ha, Range - Bijnor, Moradabad).

Updated Geo- referenced map of proposed CA land for below Forest Blocks has been uploaded on Parivesh Portal.

- Mohanpur Van block
- Khara Beat Kaksh 2B, Badkala
- Chapri Beat Kaksh 2B, Badkala
- Badshahibagh Beat Kaksh-1B Badkala
- Khairowali Kaksh 2B Bhaag-1 Badkala
- Khairowali Kaksh 2B Bhaag- 2 Badkala
 Khairowali Kaksh 2B Bhaag- 3 Badkala

The copy of the same is enclosed as Annexure-I. (Total 11 pages)

As per the GIS DSS the proposed CA land of Khara Beat Kaksh -2, Mohanpur Van Block, and Kadarpur Jaswant Forest Block falls under the Wild Life Sanctuary.

For Khara Beat Kaksh-2B:

The DFO (Saharanpur) has verified that the proposed CA land i.e., Khara Beat kaksh-2, does not fall under any wildlife sanctuary. The reply has been submitted to DFO Moradabad by DFO Saharanpur vide letter no. 1106/14-1, dated 06.10.2023. The copy of the same is enclosed as Annexure-II. (Total 02 pages)

For Mohanpur Van Block and Kadarpur Jaswant Forest Block:

The DFO (Bijnor) verified that the proposed CA lands in Mohanpur Van Block and Kadarpur Jaswant Forest Block fall under the wildlife sanctuary however recommend the same as there is not any loss to wildlife for doing plantation and this land is suitable for CA process. The letter has been submitted to DFO Moradabad by DFO Bijnor vide letter no. 1602/14-1 Bijnor, dated 13.10.2023. The copy is enclosed as **Annexure-III**. (Total 03 Pages)

The CA land for Mohanpur van block has been revised and submitted to DFO Moradabad with all necessary documents i.e. (CA scheme, DSS Analysis & Land Suitability Certificate)
The copy of the same is enclosed as Annexure-IV. (Total 7 pages)

5

ारयोजना निदेशका Project Director भारतीय राज्दीन राजपार्ग प्राधिकरण National Highway Authority of India मुराबासाद /Moradabad

-		
6	As per the Google Earth Imagery date 16.11.2022 in Mohanpur Forest Block and Kadarpur Jaswant Forest Block agriculture activity has been observed on the proposed CA land area.	It has been verified by the Ranger (Bijnor) that there is only naturally grown grasses and no agricultural activity was found on the proposed Mohanpur Forest Block and Kadarpur Jaswant Forest Block. The letter has been submitted to Moradabad DFO vide letter no. 1602/14-1 Bijnor, dated 13.10.2023. The copy is enclosed as Annexure-III. However, the CA land for Mohanpur van block has been revised and submitted to DFO Moradabad with all necessary documents. The copy of the same is enclosed as Annexure-IV.
7	Cost benefit analysis needs to be reworked in view of revised rates of NPV.	Cost Benefit Analysis has been reworked in views of revised rates of NPV and attached as Annexure-V.
8	Detailed muck calculation and muck disposal scheme as approved by concerned DFO needs to be submitted.	The proposed alignment is mostly greenfield and entirely located in plain area having no scope of tunnelling, hill cutting/deep excavation and accordingly, no muck will be generated due to development of proposed road. However, some construction debris are likely to be generated which will be utilised (like levelling, making approach road, haul road, worker compound/construction yard etc.) in the project work and no disposal is required. Hence, no muck disposal plan is required. Undertaking in this regard is enclosed as Annexure-VI
9	NOC from concerned dept. (like Railway, irrigation etc.) needs to be submitted online on portal.	Entire land required for construction of National Highway has been acquired as per NH Act, 1956. As this land now belongs to NHAI, so NOC is not required. Further, it is submitted that the project has been awarded on EPC mode where design is in the scope of the Contractor. The drawings will be Consented/approved by concerned Departments during Design/Construction Stage. 01 ROB is provisioned in the Project alignment and GAD approval is under process at Railway. Undertaking regarding NOC from Owning department is enclosed as Annexure-VII



	Plantation scheme for roadside plantation	Avenue & Median Plantation is within the
	needs to be submitted.	scope of Contract Agreement. As such, the
		Avenue Plantation and Median Plantation in
li a	12	the available land width shall be carried out
		by the Contractor of the Project as per IRC
10	8	SP-21:2009 guidelines at NHAI's cost. The
		actual plantation scheme will be finalized
		once the design of the Project facilities is
	11	complete and the available land is known.
	4	However, tentative plantation scheme is
		enclosed as Annexure A1 and A2.

Therefore, it is requested to take necessary action for the subject forest proposal, so that In-Principle approval may be obtained on top priority and Construction work for the mentioned project can be started at the earliest.

Yours Faithfully,

(Anuj Kumar Jain/अनुज कुमार जैन) GM (T) cum PD/ महाप्रबंधक (तक.) सह परियोजना निदेशक

Copy to following for the kind information please:-

i. Principal Chief Conservator of Forests (PCCF), 17, Rana Pratap Marg, Lucknow.

ii. Regional Officer, UP-West, NHAI-Lucknow.

iii. Chief Conservator of Forest/Nodal Officer, Forest Department, 17, Rana Pratap Marg, Lucknow.

iv. Conservator of Forest, Moradabad Circle, Moradabad.

COST BENEFITS ANALYSIS IN ACCORDANCE WITH GOI FC GUIDLINES NO 5-3/2011-FC (Vol. 1) DATED 06-01-2022'

Project Name: - Improvement and Up-gradation of Moradabad - Kashipur section of NH-734 including Moradabad bypass under NHDP pahse-VII in the state of Uttar Pradesh. Package-II: Moradabad - Kashipur Road (Length= 39.750 km) Start from Ch. 0+00 (Existing Km. 389+000) at Bijna and ends at Ch. 39+750 at UP/UK Border near Dhandi River.

Nature of Proposal: Diversion of 63.5796 ha. of Protected Forest in Moradabad Forest division.

Total Length of Project Road Section: 39+750 Km.

Length of the project road along the Protected Forest: 39+750 km. in Moradabad Kashipur

Road Upto UP Border

Total Forest Area Proposed for Diversion: Total Forest area in both districts is **63.5796** ha.

Purpose: The Cost Benefit Analysis is being undertaken as the proposed diversion of forest land being affected *due* to widening (Two Lanning) of existing road for above said project is >20 Ha.

<u>NOTE-</u> NPV cost will be provided by the concern DFO office, however, to calculate the Cost Benefit Analysis we have assumed the forest as Eco class – IV (OF) and accordingly density 0.4.

The NPV cost/ha. will be Rs. 12,28,590/-, therefore District wise NPV calculation value is given below-

Sr.No.	District Name	Area (ha.)	Density	Rate/Ha.	Amount (Rs.)
1.	Moradabad	63.5796	0.4	12,28,590	7,81,13,261
TOTAL AREA & NPV VALUE		63.5796		50	7,81,13,261/-

Cost Benefit Analysis as per Guidelines for Forest Land Diversion-2017

Sr. No	Nature of Project	Applicable/Not Applicable	Remarks
1	All categories of proposal involving forest land upto 20 ha. In plains and upto 5 Ha. In hills	Not Applicable	These proposals may be considered on a case-to-case basis and value judgements.
2	Proposal for defense installation purpose and oil prospecting (prospecting only)	Not Applicable	In view of national priority accorded to these sectors, the proposals would be critically

sai consultant

परियोजना निदेशके/ Project Director भारतीय राष्ट्रीय राजमार्ग प्राधिकरण National Highway Authority of India मुरादाबाद /Moradabad

Sr. No	Nature of Project	Applicable/Not Applicable	Remarks
			that the utmost minimum forest land is diverted for non-forest use.
3	Habitation, establishment of industrial units, tourist lodge complex and other building construction.	Not Applicable	These activities being determine to protection and conservation of proposal would be rarely entertained
4	All other proposals involving forest land more than 20 Ha. In plains and more than 5 Ha. In hills including roads, Transmission line, minor, medium and major irrigation projects, hydro projects, mining activity, railway line, location specific installations like	Applicable	These are cases where a cost- benefit analysis is necessary to determine when diverting the forest land to non-forest use in the overall public interest

Since the proposal is for diversion of forest land measuring more than 20 Ha. In the plain area for road project, cost benefit analysis report is applicable.

Table-B: Estimate of Cost of Forest Diversion Moradabad District

			1
Sr. No.	Parameters	Given Guideline	Evaluation
1	Services losses due to Proposed forest diversion	Economic value of loss of ecosystem service due to diversion of forests shall be the net present value (NPV) of the forest land being diverted as prescribed by Central Government (MoEF&CC) Note: - in case of National Parks the NPV shall be ten (10) times the normal NPV and in case Wildlife Sanctuary the NPV shall be five (5) times the normal NPV or otherwise prescribed by the ministry or any other competent	NPV value as per of forest Conservation act 1980 is in between Rs. 5.8 and 9.2 lac per hectare. Accordingly, NPV value for proposeddiverted land is assumed for Moradabad forest Division is = Rs. 781.13261Lac. Total NPV for the Division is
		authority. Note: -1: Net Present Value (NPV) of environment and ecosystem service loss: - The concept of Net Present Value (NPV) of environment and ecosystem services loss:- The Concept of Net Present Value of the forest land	= Rs. 781.13261Lac.

Soil Consultent

स्याजना निदेशी Project Director बारतीय राष्ट्रीय राजमार्ग प्राधिकरण National Highway Authority of India मुरादाबाद /Moradabad

		diverted is a scientific method of calculating the environment cost and other losses caused due to diversion of Forest land for non-Forestry purpose, the NPV represents the net value of various ecosystem services and other environment services in monetary terms which if the Forest would not have been diverted.	
2.	Loss of animal husbandry, productivity including loss of fodder	To be quantified and expressed in monetary terms of 10% of NPV applicable whichever is maximum.	Loss of Animal husbandry due to proposed diversion is very moderate and calculated below. Gross Loss @ 5 ton/Ha/year @ Rs. 100/- per tonne. Therefore, loss of folder as estimated for about 63.5796 Ha. Will be 63.5796 X5X100= 31,790/Yr X 50 years=Rs. 1,589,490/-(15.89Lac). Further considering 10% of NPV will be = 781.13261 Lac X 0.1 = Rs. 78.11326 Lac.
	Cost of human	To be quantified and expressed in	So, considered amount (maximum one) is Rs. 78.11326 Lac. Nil human Resettlement is
3.	resettlement	monetary terms on actual terms as per approved R&R plan.	required since no family residing in forest land.
4.	Loss of public facilities and administrative infrastructure (roads, buildings, schools, dispensaries, electric lines, railways etc) on forest land or which would require forest land if these facilities were diverted due to the Project.	To be quantified and expressed in monetary terms on actual cost basis of the time of diversion.	No Loss of public Infrastructure and administrative infrastructure (roads, buildings, schools, dispensaries, electric lines, railways, etc) on the forest land. All public utilities affected will be shifted by NHAI, PIU Moradabad at cost. of Rs 1542.00 Lakhs.



परियोजना निवेशक्ष Project Director भारतीय राष्ट्रीय राजमार्ग प्राधिकरण National Highway Authority of India मुरादाबाद /Moradabad

5.	Possession value of forest land.	30% of environmental cost (NPV) due to loss of forest or circle rate of adjoining area in the district should be added as a cost component as possession value of forestland whichever is maximum. Note 2: Possession value of forest land diverted:- The forest land diverted for the project such as irrigation, hydropower, railways, roads, wind and transmission lines and mining etc are unlikely to be returned and remains in the possession of the user agencies, Therefore 30% of the net present value (NPV) of forest land diverted or market rate of adjoining area in the district should be added as a cost component as "possession value of forest land" in addition to the environmental cost due to loss of forests.	Possession value of forest land will be • (considering 30% of NPV) =0.3 X 781.13261 = 234.340 Lac. Per hectare land rate along the highway in district Moradabad is approx. 50 lac/Ha. So, possession value of Moradabad district forest land (as per average circle rate) = 63.5796 ha. X 50 Lac = 3,178.98 lac and Per hectare land rate along the highway in district Moradabad. So Total possession value of forest land of the division (as per average circle rate) = Rs. 3,178.98 Lac. So, considered amount (Maximum one) is Rs. 3,178.98 Lac.
6.	Cost of Suffering to ousters	The social cost of rehabilitation of ousts (in additional to the cost likely to be incurred in providing residence, occupation and social services as per R&R plan) be worked out as 1.5 times of what ousts should have earned in two years had he not shifted.	NIL, no resettlement & rehabilitation is identified or required in forest land which is proposed to be diverted. Also, the community residing along the project road is not dependent on forest or forest produce.
			on this account as diversion of the forest land to this project will not affect any house or structure in protected forest area which is basically a linear plantation.
7.	Habitat Fragmentation Cost	While the relationship between fragmentation and forest goods and services is complex, for the sake of simplicity the cost due to fragmentation has been pegged at 50% of NPV applicable as a thumb rule.	Habitat fragmentation cost is 50% of NPV that is Rs. 781.13261 X 50% = Rs. 390.566 Lac.
8.	Compensatory Afforestation and soil & moisture conservation cost	The actual cost of compensatory afforestation and soil & moisture conservation and its maintenance in future at present discounted value.	The rate is approximately same as those adopted in other stage-I approved projects of NHAI in the area i.e. approx. 3 Lakhs per hectare However the exact

Sai Consultant

परियोजना निद्देशक। Project Director भारतीय राष्ट्रीय राजमार्ग प्राधिकरण National Highway Authority of India मुरादाबाद /Moradahad

amount will be provided by concern DFO office.
Considering 3 Lakhs per hectare for estimate the
Cost of CA = 3X 63.5796= Rs. 190.7388Lakhs

Table-C:- Existing guideline for estimating benefit of forest diversion in Cost Benefit Analysis (CBA)

Sr. No.	Parameters	Given Guideline	Evaluation
1	Increase in productivity attributable to the specific project	To be quantified & expressed in monetary terms avoiding double counting.	Socio economic benefits due to the road project will provide the • connectivity to state capital to district head quarter • with high speed corridor leading to reduced travel time and fuel consumption. • The benefits to trade specially in moment of perishable goods. * Access to new industrial areas. • Overall enhancement of socio- economic condition of the area along the project corridor. • Though overall mission to increase the GDP of the said region and make it comparable/above the nation GDP Again, directly approximately 9000-man days of temporary and 50 permanent employment will be generated during the construction of the Project for a period of 2 years
2	Benefits to economy due to specific project.	The incremental economic benefit in ' monetary terms due to the activities attributed to the specific project.	Economic benefit in terms of increase in trade, saving in vehicular operation and maintenance cost better connectivity, safer journey to commuter and saving of travel time. Improved road

Soi Convitoret

परियोजना निदेशिए Project Director भारतीय राष्ट्रीय राजमार्ग प्राधिकरण National Highway Authority of India मुरादाबाद /Moradabad

			connectivity helps in better implementation and management of government schemes. It will provide last and economical transport of goods. After completion of project, the local people and industries situated in the area will be greatly benefited. The widening of project road will provide safe, fast, economic and environmentally friendly
			transportation to the state which in term will accelerate the rate of growth in this area. In addition to that there are several other benefits that may accrue due to saving in fuel, reduction in time to commute, vehicle maintenance, reduction in carbon emission etc. "However, they have not been quantified as it will be a function of various govt. policy variables." Exact quantification of the value is not possible as it is time and policy dependent.
3	No. of population benefited due To specific project/	As per detailed project report.	The Population of 47.7 lakhs People from district Moradabad will be benefited directly.
4	Economic benefit due to direct and indirect Employment Potential	As per detailed project report.	Approximately 9000-man days of temporary and 50 permanent employment will be generated during the construction of the Project for a period of 2 years
5	Economic benefit due to compensatory afforestation	Benefit fromsuch compensatory afforestation accruing over next 50 years monetized and discounted to the present value should be included as benefit of CA the guideline of the Ministry for NMI estimation may be consulted.	In Lieu of total forest land to be affected it is proposed to be undertake at least twice of the affected trees as Compensatory Afforestation as per Forest (Conservation) Act 1980.

Sai Consultant

भारयोजना निदेशके Project । भारतीय राष्ट्रीय राजमार्ग प्राधिकरण National Highway Authority of India मुरादाबाद /Moradabad

from Apart compensatory plantation and on road divider plantation. The compensatory afforestation will be taken up in about 63.5796 ha (Moradabad Forest division) for diverted protected land, so Total compensatory afforestation will be taken 63.5796* 2 = **127.1592ha.** Degraded forest land which is two times of the area proposed to be diverted.

The Compensatory Afforestation will be done in 127.1592 ha. Of degraded forest land, which is down the line would be having a density of minimum 0.4. The ecological value for a 50 years period of density of 1.0 is 126.74 lac per hectare (As per Forest Conservation Act 1980). By considering minimum 0.4 density, the ecological gain for this project would be 126.74lacX0.4X127.1592 = Rs.

6,446.4628 Lakh

Carolland

परियोजना निदेशक Project Director भारतीय राष्ट्रीय राजमार्ग प्राधिकरण National Highway Authority of India मुरादाबाद /Moradabad

Summary of Cost-Benefit Analysis for the project.

Sr. No.	Loss in Lac	Benefit in Lac		
1	Ecosystem Services losses = Rs. 781.13261 Lac.	ecological gain for this project would be 126.74lacX0.4X127.1592 = Rs. 6,446.4628 Lakh		
2	Loss of animal husbandry, productivity including loss of fodder = Rs. 78.11326 Lac	9050- man days will be generated for unskilled/semi-skilled worker in terms of Salary and Wages @ Rs. 500/day (average) = Rs. 500X 9050=45.25 Lac.		
		Basic living amenities including alternative fuel (LPG solar cooker etc) will be supplied to labours/workers in construction period by contractor-2 years. Number of labours at peak time-225 Approx. 50% labour assume to be local. Per head cost of fuel- Rs. 2.00/day for rest 112 labours. Total Cost = Rs. 2.00 X 112 labours X 730 days = Rs. 163520.00/- of Rs. 1.64 Lac.		
3	Loss of public facility = Rs. 1300.00 Lac			
4	Possession value of Forest land diverted = Rs. 3,178.98 Lacs			
5	Habitat Fragmentation Cost = Rs. 390.566 Lac			
6	Compensatory afforestation and soil & moisture conservation cost= Rs. 190.7388Lakhs.			
7	Total Cost/Loss =781.13261 Lac+78.11326+1300.00 Lac+3178.98Lakh + 390.566 Lac + 190.7388 Lac = Rs. 5,919.5306 Lac	Total gain/benefit from project = Rs. 6,446.4628 lac + 45.25 Lac + 1.64 Lac = Rs. 6,493.3528Lac.		

COST BENEFITS ANALYSIS IN ACCORDANCE WITH GOI FC GUIDLINES NO -3/2011-FC (Vol. 1) DATED 06-01-2022'

Cost Benefit Ratio = Total Benefit/Total Loss = 6,493.3528/5,919.5306 = 1.096 which is >1, so project is found valuable based on given/above-described criteria.

Date:

Place:

ारयोजना निदेशक Project Director भारतीय राष्ट्रीय राजमार्ग प्राधिकरण National Highway Authority of India मुरादाबाद /Moradabad

== Consultant

ANNEXURE-VI

Project Name: Improvement and Up-gradation of Moradabad-Kashipur section of NH-734 including Moradabad-Kashipur section of NH-734 including Moradabad bypass under NHDP phase-VII in the state of Uttar Pradesh. Package-II: Moradabad-Kashipur road (Length=39.750km)start from Ch.0+00 (Existing Km.389+00) at Bijna and ends at Ch.39+750 at UP/UK Border near Dhandi River.

PLAN FOR DISPOSING OF PRODUCE MUCK FROM PROJECT

This is certified that as project road alignment of the project is entirely located in plain area having no scope of tunnelling, hill cutting, deep excavation and accordingly no muck will be generated due to development of road project. However, some construction debris is likely to be generated which will be utilised (like levelling, making approach road, haul road to worker compound/construction vard etc.) in the project work and no disposal is required.

Date: 16/11/23 Place:

Project Director NHAI, PIU, Moradabad

ारयोजना निवेशक/ Project Director भारतीय राष्ट्रीय राजमार्ग प्राधिकरण National Highway Authority of India मुरादाबाद/Moradabad

ANNEXURE-VI

Project Name: Improvement and Up-gradation of Moradabad-Kashipur section of NH-734 including Moradabad-Kashipur section of NH-734 including Moradabad bypass under NHDP phase-VII in the state of Uttar Pradesh. Package-II: Moradabad-Kashipur road (Length=39.750km)start from Ch.0+00 (Existing Km.389+00) at Bijna and ends at Ch.39+750 at UP/UK Border near Dhandi River.

UNDERTAKING TO SUBMIT THE NOC OF OWNERS DEPARTMENT

The proposed project is for "Improvement and up-gradation of NH-734 stretch from Moradabad to Kashipur Km.0+000 to Km.39+750 in the state of Uttar Pradesh. Total length of 39.750km".

We are in process of getting NOC/approval of Owners department i.e. Railways for the Construction of ROB on the proposed forest land along the railway lines to be diverted for the project. We undertake that the NOC/approval of owners department will be submitted to the Forest Department upon receiving the approval from the respective department.

Date: 16/11/23

Place:

Project Director NHAI, PIU, Moradabad

ार्याजना निदेशक/ Project Director भरतीय राष्ट्रीय राजमार्ग प्राधिकरण National Highway Authority of India मुरावाबाव / Moradabad

Annexure - A1

Roadside Avenue Plantation Scheme

Sr. No.	Chainage No. (Km)		Length	No. of plants as per IRC SP 21:2009		er IRC SP	Remarks
	From	То	Km.	LHS	RHS	LHS + RHS	Remarks
1	0.000	3.500	3.500	598	598	1196	The No. of plants to be planted in
2	18.000	21.000	3.000	548	548	1096	each chainage is tentative and it can be finalized only after the
3	23.500	25.000	1.500	457	457	914	construction of road according to
4	28.000	34.000	6.000	801	801	1602	available RoW.
	Total		14.000	2404	2404	4808	

प्राचित्र शिल्हा । Director प्राचित्र राजमार्ग प्राधिकरण प्रवादावाद / Authority of India मुरादावाद / Moradabad

Annexure - A2

Median Plantation Scheme

Sr. No.	Chainage No. (Km)		Length	No. of plants as per IRC SP 21:2009	Remarks
	From	То	Km.	INC 3F 21.2007	
А	0.000	38.770	38.770	25821	The No. of plants to be planted in each chainage is tentative and it can be finalized only after the construction of road according to available RoW.
Sub Total			38.770	25821	
В	0.20	829	6.500	(-4329)	Deduction for length of Structures / Clover leaf / Intersection / Start & End of Bypasses
Total 32.270			32.270	21492	Tentative no. of Plants in Median (A-B)

्याजना निदेशी Project Director बारतीय राष्ट्रीय राजमार्ग प्राधिकरण National Highway Authority of India मुरादाबाद /Moradabad