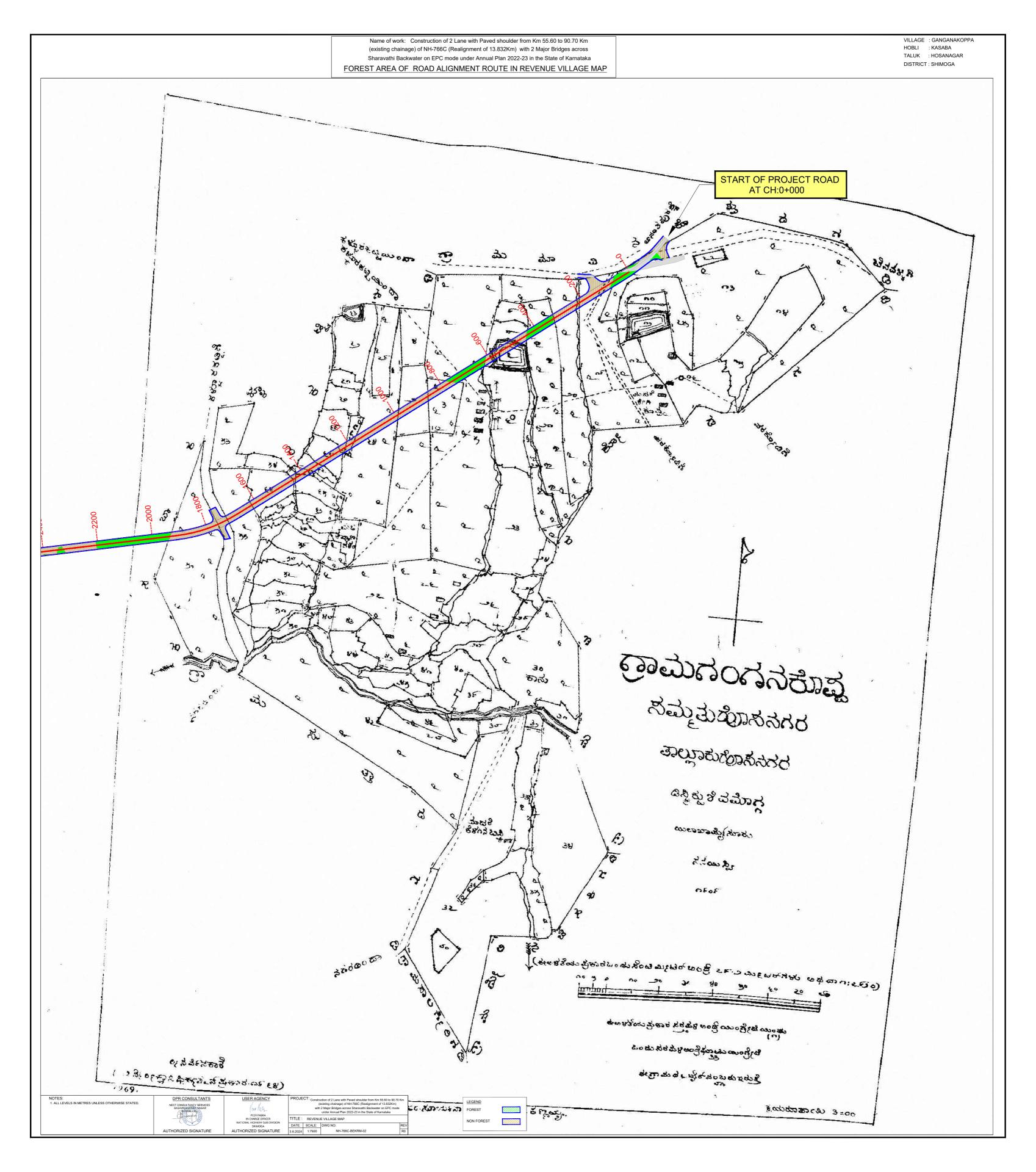
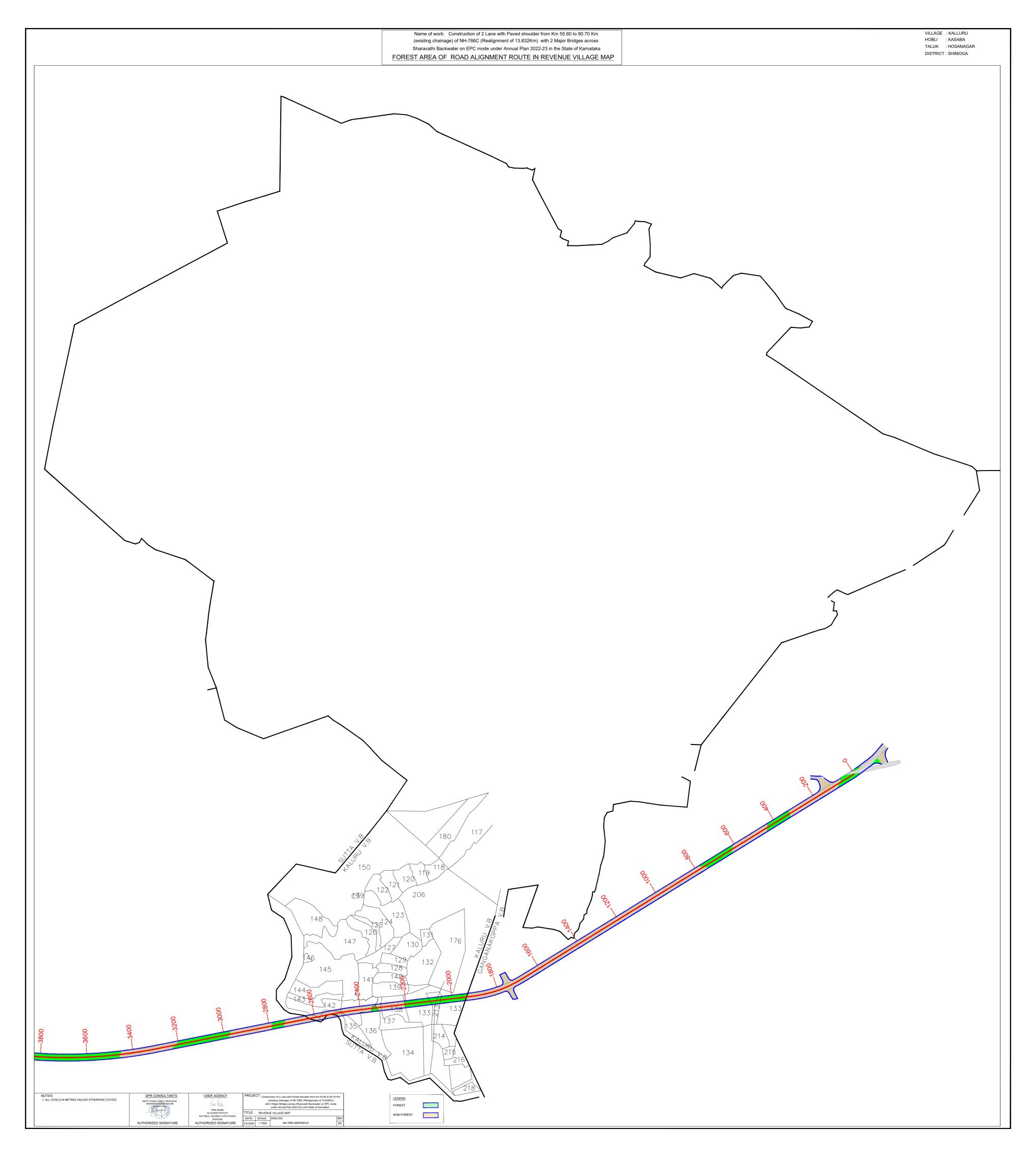
NOTES: 1. ALL LEVELS IN METRES UNLESS OTHERWISE STATED

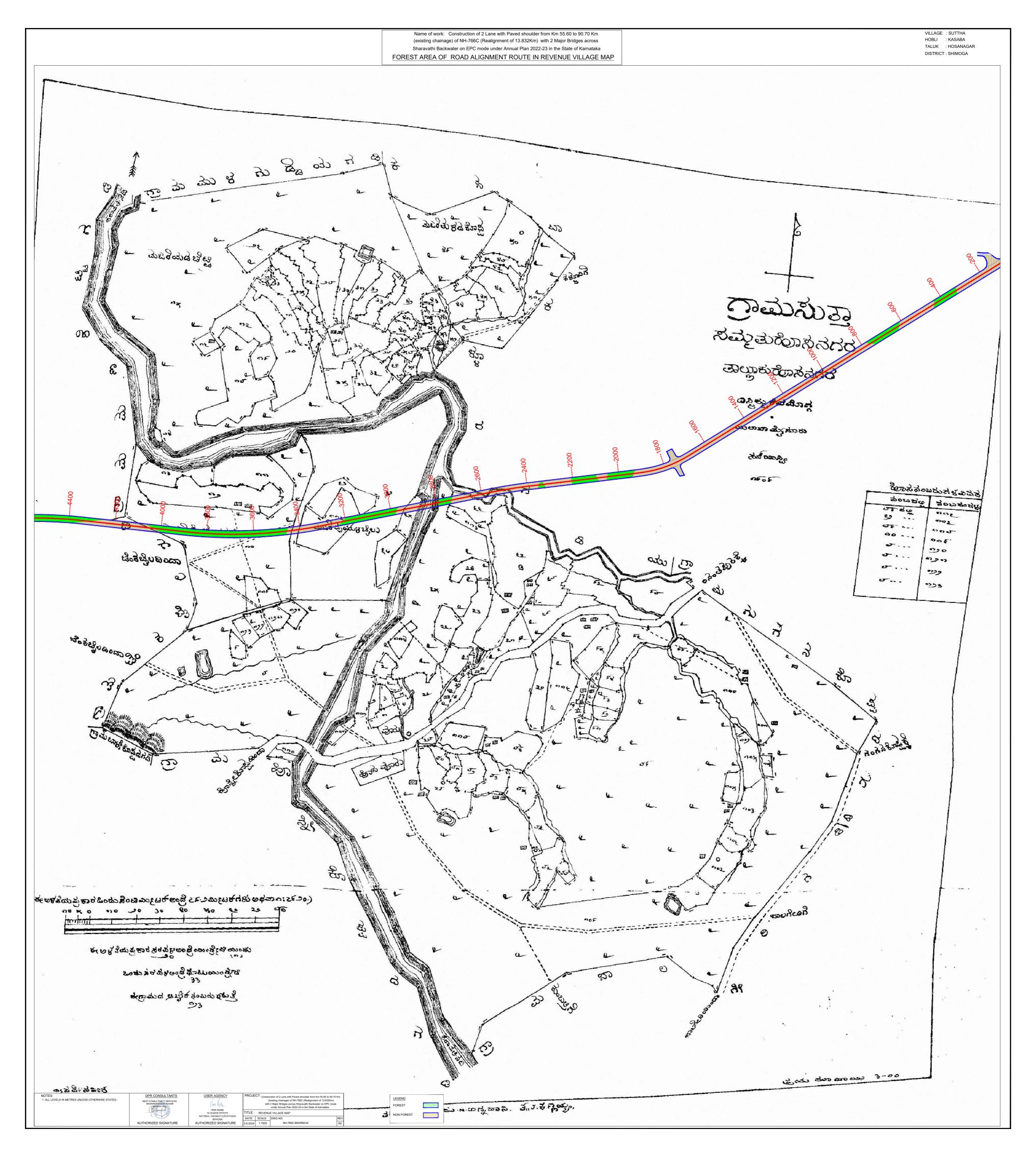
**೨೩%**ವೆ೯%ಕಾತ

TITLE: REVENUE VILLAGE MAP NATIONAL HIGHWAY SUB DIVISION SHIMOGA AUTHORIZED SIGNATURE









Name of work: Construction of 2 Lane with Paved shoulder from Km 55.60 to 90.70 Km (existing chainage) of NH-766C (Realignment of 13.832Km) with 2 Major Bridges across Sharavathi Backwater on EPC mode under Annual Plan 2022-23 in the State of Karnataka

VILLAGE : TENKABYLU
HOBLI : KASABA
TALUK : HOSANAGAR
DISTRICT : SHIMOGA

## FOREST AREA OF ROAD ALIGNMENT ROUTE IN REVENUE VILLAGE MAP

