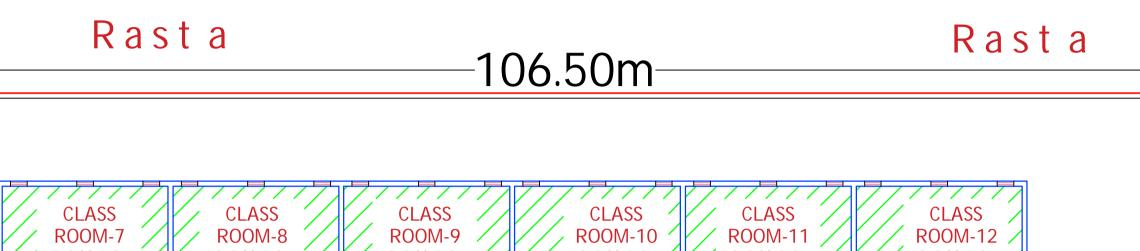
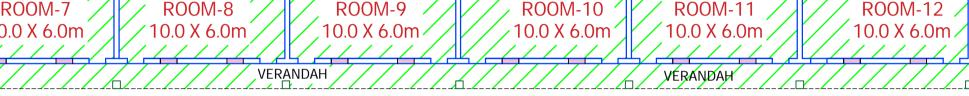
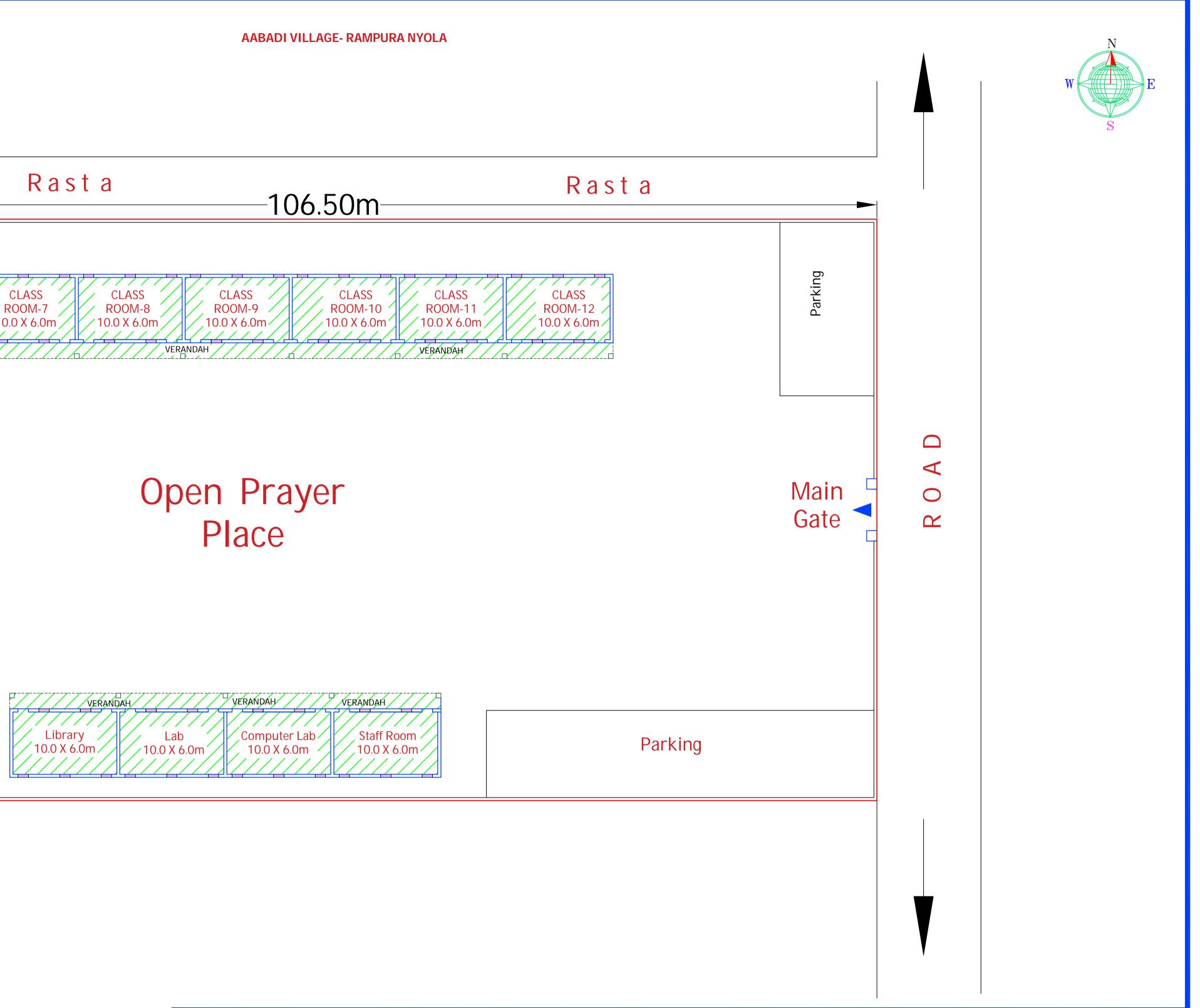
LAYOUT PLAN SHOWING FOR EXISTING & PROPOSED BUILDING GOVERNMENT SECONDARY SCHOOL AT VILLAGE-RAMPURA NYOLA, TEHSIL-SURATGARH, DISTRICT - SRI GANGANAGAR (RAJASTHAN)" Э **AABADI VILLAGE- RAMPURA NYOLA** ---S G -34.50m- \mathbf{C} Facility Grills Facility Boy's 9.25 Rasta Rasta -106.50m-Parking CLASS ROOM-7 CLASS ROOM-10 CLASS ROOM-11 10.0 X 6.0m CLASS ROOM-12 CLASS CLASS CLASS / Principal **Stor**e Record / ROOM-6 ROOM-8 ROOM-9 Office Room 10.0 X 6.0m 10.0 X 6.0m / 10.0 X 6.0m 10.0 X 6.0m 10.0 X 6.0m 10.0 X 6.0m VERANDAH //// VERANDAH VERANDAH VERANDAH CLASS ROOM-1 \square A Open Prayer Main 0 CLASS ROOM-2 Gate \sim Place Stage Program IIII IP (Chabutra) CONFORMANCE 96M HALL VERANDAH CLASS ROOM-3 VERANDAH VERANDAH Computer Lab 10.0 X 6.0m Staff Room 10.0 X 6.0m Library Lab Parking 10.0 X 6.0m / 10.0 X 6.0m CLASS WATER TANK CLASS ROOM-5 Angabari Kitchen की Q चि बंसल धानाध्यापक ॉमपुरा न्यौला (सूचतगढ़)









INDEX :]
School Boundary	
Existing Building	
Proposed Building	
	-



Signature of User Agency with Official Seal