

GOVERNMENT OF KARNATAKA

PUBLIC WORKS, PORTS & INLAND WATER TRANSPORT DEPARTMENT Office of the Executive Engineer, National Highway Division, Kalaburagi, Plot No.25-1/1, Virendra Patil Colony, GDA Layout, Sedam Road, Kalaburagi-585105 Telephone No: +91-9342660511 Email:eenhdnklbg@gmail.com

No.EE/NHD/KLB/AE-2/ROB/Forest/2020-21/ To, The Deputy conservator of Forest, 803 Date: 22-10-2020

Territorial Division,

Bidar.

Sir,

Sub: Diversion of 0.3221 ha. Of Forest land in Sy.No 140, Naubad Village, Kamatana Hobli, Bidar Taluka & District for construction of 4 lane Road Over Bridge (ROB) and its approaches in lieu of existing level crossing No. 48/E at Km 66.900 on NH-50 (Railway Chainage 96/6-7) in favour of the Executive Engineer, Public Work, Port & Inland Transport Department (national Highway Division) Kalaburagi (Proposal No. FP/KA/Road/41432 /2019) reg.

* dines

Ref:

- 1. Regional MOEF B'lore letter No.F.No.4-KRB1231/2020-BAN/1690 Dated:13.03.2020.
 - DCF Bidar Letter No. A5/FC/Naubad/Sy.No.140/CR-21/2019-20/235 Dated:26.06.2020

S1 No		Completions
1	The legal status of forest land shall remain unchanged.	Remain unchanged
2	The boundary of the forest land to be diverted shall be suitable demarcated on ground at the project cost as per the directions of concerned Divisional Forest office.	Demarcation of the proposal forest area has been carried out by user agency erecting cement concrete poles at an interval of 20 Mtr apart photo copy enclosed. (Annexure-1)
3	The cost of raising plantation of ten times of trees to be felled shall be realised from the user agency. The location of the area identified for raising the plantation shall be furnished for considering Stage-II clearance.	The Total amount of Rs. 7,32,000/- (Seven Lakhs thirty two thousand) has been remitted to CAMPA Head vide UTR No.P20092896198308 Dated:25.09.2020. (Annexure-2)
4	The state Government shall charge the Net Present Value for 0.3221 ha. of forest area to be diverted under this proposal from the user agency as per the order of the Hon'ble Supreme Court Dated 20.03.2008 and 09.05.2008 in IA Nos.826 in 566 with related IA's in Writ Petition (civil) No.202/1995	An amount of Rs. 2,58,646/- has been remitted to CAMPA Head vide UTR No.P20092896198308 Dated:25.09.2020. (Annexure-2)
5	Additional amount of the Net Present Value (NPV) of the diverted forest land if any becoming due after revision of the same by the Hon'ble Supreme Court of India in future, shall be charged by the State Government from the user agency. The user agency shall furnish an undertaking to this effect.	Under taking enclosed (Annexure-3)

51.	Conditions	Completions
Io	All the funds received from the user agency under the project shall be transferred/deposited to CAMPA fund only through(https://parivesh.nic.in/)	Compiled
7	State government shall complete settlement of right,	FRA Certificate enclosed.
7	in term of the Scheduled Tribes and Other Traditional Forest Dwellers (Recognition of Forest Rights) Act 2006, if any, on the forest land to be diverted and submit the documentary evidence as prescribed by this Ministry in it's letter No. 11-9/1998-FC dated 3rd August 2009 read with 05.07.2003, in support thereof	No.EE/NHD/KLB/ (E-2/RO The Deputy conservator of F Territorial Division, Bidar, Site
8	The layout plan of the proposal shall not be changed without prior approval of Central Government.	Under taking enclosed (Annexure-4)
9	No labour camp shall be established on the forest land.	Under taking enclosed (Annexure-5)
10	Sufficient firewood, preferably the alternate fuel shall be provided by the User agency to the labourer after purchasing the same from the State Forest Department or the Forest Development Corporation or	Under taking enclosed (Annexure-6)
11	any other legal source of alternate fuel. No additional or new path will be constructed inside the forest area for transportation of construction material for execution of the project work.	Under taking enclosed (Annexure-7)
12	The forest land shall be used for the purpose for which it is granted. The total forest area utilized for the project shall not exceed 0.3221 ha	Under taking enclosed (Annexure-8)
13	The forest land proposed to be diverted shall under no circumstances be transferred to any other agencies, department or person without prior approval of	Under taking enclosed (Annexure-9)
14	The period of diversion under this approval shall be co-terminus with the period of lease to be granted in favour of the user agency of the project life, whichever	Under taking enclosed (Annexure-10)
15	is less The compliance report shall be uploaded on e-portal	Complained
16	 (https://parivesh.nic.in/) Any other condition that the Ministry of Environment, forest and Climate Change may stipulate from time to time in the interest of conservation, protection and development of Forest and Wildlife. 	clearance.
17	Violation of any of these condition will amount to violation of forest (Conservation) Act, 1980 and action would be taken as per the MoEF&CC Guideline F.No.11-42/2017-FC dated: 29.01.2018	(Annexure-12)
18	The State Government and user agency shall comply the provisions of all the Acts, Rules, Regulations, Guidelines, NGT order & Hon'ble Court Order (s) pertaining to this project, if any, for the time being in force, as applicable to the project.	(Annexure-13)
Da	be charged by the State : :state ser agency. The user agency : sting to this effect.	Yours Faithfully Executive Engineer Itional Highway Division



Annexure-1

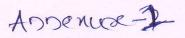
UNDERTAKING


Sub: Diversion of 0.3221 ha. Of Forest land in Sy.No 140, Naubad Village, Kamatana Hobli, Bidar Taluka & District for construction of 4 lane Road Over Bridge (ROB) and its approaches in lieu of existing level crossing No. 48/E at Km 66.900 on NH-50 (Railway Chainage 96/6-7) in favour of the Executive Engineer, Public Work, Port & Inland Transport Department (national Highway Division) Kalaburagi (Proposal No. FP/KA/Road/41432 /2019) reg.

The demarcation of the proposed forest area has been carried out by erecting cement concrete pillars duly numbered at an interval of 20 meters at the cost of our department.

Date:

Yours Faithfully






RHS Boundary Stones

Assistant Executive Engineer NH .Sub Division Humnabad

Section Officer

Name of work: - Photos of Stones for Demarcation of Forest Boundry & ROW of ROB .

Annemuse - 1



CENTER LINE END POINT @ 0.493

Assistant Executive Engineer NH .Sub Division Humnabad

Section Officer

Name of work: - Photos of Stones for Demarcation of Forest Boundry & ROW of ROB .

Annenuse-1

Name of work: - Photos of Stones for Demarcation of Forest Boundry & ROW of ROB .



CENTER LINE MARK STARTING POINT @ 0.393



CENTER LINE INTERMEDIATE POINT @ 0.423

Assistant Executive Engineer NH .Sub Division Humnabad

Section Officer

C10 × Senerated Challan **Demand** Letter emand Letter 5:17:41 PM :NEFT/RTGS (Challan) :Corporation Bank Ministry of Environment, Forest and Climate Change :03 Aug 2020 :04 Aug 2920 :28 Sep 2020 und Demand Verified by **Challan Generated On** Government of India Payment Detail fode of Payment ransaction Date Nodal Officer On Jank Name × 🐐 My Account × My Proposals Environment Clearance × Only CRZ Clearance × My Proposals Forest Clearance × My Proposals Wildlife Clearance × Help × **Payment Status** 🛙 🍩 http://forestsclearance.nic.in/UserAccount/Payment, 🔎 🔹 🖒 🔀 panvesh portal - Yahoo Search... 🕲 Welcome to Single Window Cl... 🕲 Untitled Page **Paid Online payment history made by User Agency under CAMPA** -/000ZE7 5 3 3 Proposals received on or after 15th July 2014 planting charges towards felling of Compensatory Addi PA : Addi CA: Amount to be Paid/Amount Paid (in Rs.) CMT: ... **GET LIST** 0/-0/-0/-990646/-258646/-"Pro Active and Responsive facilitation by Interactive, Virtuous and Environmental Singlewindow Hub^n Other Charges2: 0 Other Charges3: 0 Total: Other Charges1: afety Zone: NO CA Date of IN-PRINCIPLE 13 Mar 2020 Application No (New) R0AD414322019136 6141432136 **Application** No PARIVESH पारवश 96/6-7) near Noubad in the FP/KA/ROAD/41432/2019 Construction of proposed 4 48/E @ km 66.900 on NHexisting level crossing No. 50 (Railway Chainage approachers in lieu of state of Kamataka Sno. Proposal Detail ane ROB and its Help Į .

Annen de - 2

Ð

Municola Contrada Control Cont



Annexure-3

UNDERTAKING

Sub: Diversion of 0.3221 ha. Of Forest land in Sy.No 140, Naubad Village, Kamatana Hobli, Bidar Taluka & District for construction of 4 lane Road Over Bridge (ROB) and its approaches in lieu of existing level crossing No. 48/E at Km 66.900 on NH-50 (Railway Chainage 96/6-7) in favour of the Executive Engineer, Public Work, Port & Inland Transport Department (national Highway Division) Kalaburagi (Proposal No. FP/KA/Road/41432 /2019) reg.

Additional amount of the Net present value (NPV) of the diverted forest land if any becoming after revision of the same by the Hon'ble Supreme Court of India in future shall be charged by the state Government from User Agency. Agreed for the same.

Date:

Yours Faithfully

Form-1 Government of Karnataka Office of the Deputy Commissioner Bidar

No. : Rev/LND/CR-57/2020-21

Date : 24/11/2020

TO WHOM SO EVER IT MAY CONCERN

In compliance of the Ministry of Environment and Forests (MoEF) Government of India's Letter No. 11-9/98-FC(pt) dated 3rd August 2009 wherein the MoEF issued guidelines on submission of evidences for having initiated and completed the process of settlement of right under the Scheduled Tribes and Other Traditional Forest Dwellers (Recognition of Forest Right) Act 2006 (FRA for short) on the forest land proposed to be diverted for non forest purposes read with MoEFs letter dated 5th February 2013 wherein MoEf issued certain relaxation in respect of liner projects it is certified that 0.3221 Hactares of forest land proposed to be diverted in favour of Executive Engineer, Public Work, Port & Inland Transport Department (national Highway Division) Kalaburagi for the Construction of four lane road over bridge (ROB) (propose for diversion of forest land) in Bidar district falls within jurisdiction of Naubad Villages in Bidar Tahasils.

It is further certified that :

- The complete process for identification and settlement of right under the FRA has been carried out for the entire 0.3221 Hectares of forest area proposed for diversion A copy of records of all consultation and meetings of the Forest Rights Committee (s) Gram Sabha(s) sub division level committee and the district level Committee are enclosed as annexure 1 to annexure 3.
- The diversion for forest land for facilities managed by the Government as required under section 3 (2) of the FRA have been completed and the Town Ward No. 18, have given their consent to it.
- The proposal does not involve recognized rights of primitive Tribal Groups and Preagricultural communities.

-11-2020

2050000000

Deputy Commissioner Bidar District, Bidar.



GOVERNMENT OF KARNATAKA

PUBLIC WORKS, PORTS & INLAND WATER TRANSPORT DEPARTMENTOffice of the Executive Engineer, National Highway Division, Kalaburagi,
Plot No.25-1/1, Virendra Patil Colony, GDA Layout, Sedam Road, Kalaburagi-585105Telephone No: +91-9342660511Email:eenhdnklbg@gmail.com

Annexure-4

UNDERTAKING

Sub: Diversion of 0.3221 ha. Of Forest land in Sy.No 140, Naubad Village, Kamatana Hobli, Bidar Taluka & District for construction of 4 lane Road Over Bridge (ROB) and its approaches in lieu of existing level crossing No. 48/E at Km 66.900 on NH-50 (Railway Chainage 96/6-7) in favour of the Executive Engineer, Public Work, Port & Inland Transport Department (national Highway Division) Kalaburagi (Proposal No. FP/KA/Road/41432 /2019) reg.

The layout plan of the proposal will not be changed without prior approval of Central Government.

Date:

Yours Faithfully



Annexure-5

UNDERTAKING ·

Sub: Diversion of 0.3221 ha. Of Forest land in Sy.No 140, Naubad Village, Kamatana Hobli, Bidar Taluka & District for construction of 4 lane Road Over Bridge (ROB) and its approaches in lieu of existing level crossing No. 48/E at Km 66.900 on NH-50 (Railway Chainage 96/6-7) in favour of the Executive Engineer, Public Work, Port & Inland Transport Department (national Highway Division) Kalaburagi (Proposal No. FP/KA/Road/41432 /2019) reg.

No labour camp will be established on the forest land.

Date:

Yours Faithfully Executive Engineer National Highway Division Kalaburagi



Annexure-6

UNDERTAKING

Sub: Diversion of 0.3221 ha. Of Forest land in Sy.No 140, Naubad Village, Kamatana Hobli, Bidar Taluka & District for construction of 4 lane Road Over Bridge (ROB) and its approaches in lieu of existing level crossing No. 48/E at Km 66.900 on NH-50 (Railway Chainage 96/6-7) in favour of the Executive Engineer, Public Work, Port & Inland Transport Department (national Highway Division) Kalaburagi (Proposal No. FP/KA/Road/41432 /2019) reg.

Sufficient firewood, preferably the alternate fuel shall be provided by the User agency to the labourer after purchasing the same from the State Forest Department or the Forest Development Corporation or any other legal source of alternate fuel.

Date:

Yours Faithfully



Annexure-7

UNDERTAKING

Sub: Diversion of 0.3221 ha. Of Forest land in Sy.No 140, Naubad Village, Kamatana Hobli, Bidar Taluka & District for construction of 4 lane Road Over Bridge (ROB) and its approaches in lieu of existing level crossing No. 48/E at Km 66.900 on NH-50 (Railway Chainage 96/6-7) in favour of the Executive Engineer, Public Work, Port & Inland Transport Department (national Highway Division) Kalaburagi (Proposal No. FP/KA/Road/41432 /2019) reg.

No additional or new path will be constructed inside the forest area for transportation of construction material for execution of the project work.

Date:

Yours Faithfully



Annexure-8

UNDERTAKING ·

Sub: Diversion of 0.3221 ha. Of Forest land in Sy.No 140, Naubad Village, Kamatana Hobli, Bidar Taluka & District for construction of 4 lane Road Over Bridge (ROB) and its approaches in lieu of existing level crossing No. 48/E at Km 66.900 on NH-50 (Railway Chainage 96/6-7) in favour of the Executive Engineer, Public Work, Port & Inland Transport Department (national Highway Division) Kalaburagi (Proposal No. FP/KA/Road/41432 /2019) reg.

The forest area will be used for the purpose for which it is granted. The total forest area utilized for the project shall not exceed 0.3221 ha.

Date:

Yours Faithfully



Annexure-9

UNDERTAKING

Sub: Diversion of 0.3221 ha. Of Forest land in Sy.No 140, Naubad Village, Kamatana Hobli, Bidar Taluka & District for construction of 4 lane Road Over Bridge (ROB) and its approaches in lieu of existing level crossing No. 48/E at Km 66.900 on NH-50 (Railway Chainage 96/6-7) in favour of the Executive Engineer, Public Work, Port & Inland Transport Department (national Highway Division) Kalaburagi (Proposal No. FP/KA/Road/41432 /2019) reg.

The forest land proposed to be diverted will under, no circumstances is transferred to any other agency, department or person without prior approval of Government of India.

Date:

Yours Faithfully

Executive Engineer National Highway Division



Annexure-10

UNDERTAKING

Sub: Diversion of 0.3221 ha. Of Forest land in Sy.No 140, Naubad Village, Kamatana Hobli, Bidar Taluka & District for construction of 4 lane Road Over Bridge (ROB) and its approaches in lieu of existing level crossing No. 48/E at Km 66.900 on NH-50 (Railway Chainage 96/6-7) in favour of the Executive Engineer, Public Work, Port & Inland Transport Department (national Highway Division) Kalaburagi (Proposal No. FP/KA/Road/41432 /2019) reg.

The period of diversion under this approval shall be co-terminus with the period of lease to be granted in favour of the user agency of the project life, whichever is less.

Date:

Yours Faithfully



Annexure-11

UNDERTAKING

Sub: Diversion of 0.3221 ha. Of Forest land in Sy.No 140, Naubad Village, Kamatana Hobli, Bidar Taluka & District for construction of 4 lane Road Over Bridge (ROB) and its approaches in lieu of existing level crossing No. 48/E at Km 66.900 on NH-50 (Railway Chainage 96/6-7) in favour of the Executive Engineer, Public Work, Port & Inland Transport Department (national Highway Division) Kalaburagi (Proposal No. FP/KA/Road/41432 /2019) reg.

Violation of any of these conditions will amount to violation of forest (Constriction) Act, 1980 and action would be taken as per the MoEF & CC Guideline F.No. 11-42/2017-FC dated: 29.01.2018.

The above act will not be violated.

Date:

Yours Faithfully

Executive Engineer National Highway Division Kalaburagi



Annexure-12

UNDERTAKING

Sub: Diversion of 0.3221 ha. Of Forest land in Sy.No 140, Naubad Village, Kamatana Hobli, Bidar Taluka & District for construction of 4 lane Road Over Bridge (ROB) and its approaches in lieu of existing level crossing No. 48/E at Km 66.900 on NH-50 (Railway Chainage 96/6-7) in favour of the Executive Engineer, Public Work, Port & Inland Transport Department (national Highway Division) Kalaburagi (Proposal No. FP/KA/Road/41432 /2019) reg.

Any other condition that the Additional Director General of forest (central) & Regional office Bangalore may impose from time to time for protection of Improvement of flora and fauna in the forest area and public convenience shall also be applicable.

The above act will not be violated.

Date:

Yours Faithfully

Executive Engineer National Highway Division Kalaburagi



Annexure-13

UNDERTAKING

Sub: Diversion of 0.3221 ha. Of Forest land in Sy.No 140, Naubad Village, Kamatana Hobli, Bidar Taluka & District for construction of 4 lane Road Over Bridge (ROB) and its approaches in lieu of existing level crossing No. 48/E at Km 66.900 on NH-50 (Railway Chainage 96/6-7) in favour of the Executive Engineer, Public Work, Port & Inland Transport Department (national Highway Division) Kalaburagi (Proposal No. FP/KA/Road/41432 /2019) reg.

The State Government and user agency shall comply the provisions of all the Acts, Rules, Regulations, Guidelines, NGT order & Hon'ble Court Order (s) pertaining to this project, if any, for the time being in force, as applicable to the project.

Date:

Yours Faithfully Executive Engineer National Highway Division 🔍 Kalaburagi